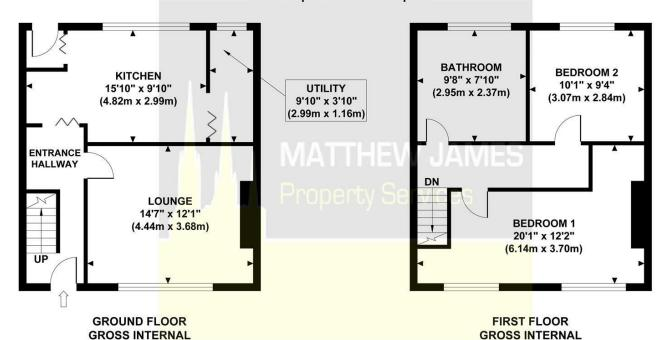
Road Map Hybrid Map Terrain Map POTTER'S GREEN € University Hospital Ss Peter and Paul Primary School WYKEN Map data @2024

Floor Plan

HENLEY ROAD

Approximate Gross Internal Area 886 sq ft / 82.30 sq m



Although every attempt has been made to ensure accuracy, all measurements are approximate and no responsibility is taken for any error, omission, or mid-statement. This floor plan is for illustrative purposes only and not to scale. Measured in accordance to RICS standards.

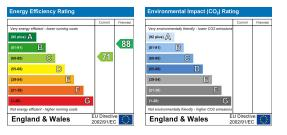
Viewing

Please contact us on 02477 170170 if you wish to arrange a viewing appointment for this property or require further information.

FLOOR AREA 443 SQ FT

Energy Efficiency Graph

FLOOR AREA 443 SQ FT



WALSGRAVE ON SOWE

Coventry &...

These particulars, whilst believed to be accurate are set out as a general outline only for guidance and do not constitute any part of an offer or contract. Intending purchasers should not rely on them as statements of representation of fact, but must satisfy themselves by inspection or otherwise as to their accuracy. No person in this firms employment has the authority to make or give any representation or warranty in respect of the property.

CONTACT INFORMATION f Facebook ✓ info@matthewiames.uk.com 24a Warwick Row, Coventry CV1 1EY **C** 02477 170170 www.matthewjames.uk.com **У** Twitter

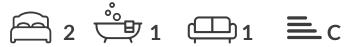




514 Henley Road

Walsgrave, Coventry CV2 2FY

Offers Over £190,000











514 Henley Road

Walsgrave, Coventry CV2 2FY

Offers Over £190,000







Front Garden

Entrance Hallway

Lounge 14'7 x 12'1

Kitchen 15'10 x 9'10

Utility Room 9'10 x 3'10

First Floor Landing

Bedroom One 20'2 x 12'12

Bedroom Two 10'1 x 9'4

Family Bathroom 9'8 x 7'10

Rear Garden







