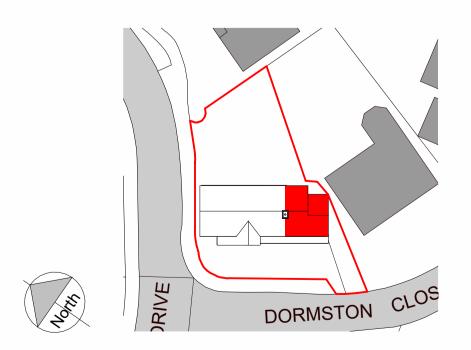


2 FIRST FLOOR

1:50



7 SITE PLAN 1:500

SHEET LIST				
Sheet	Name	Issue Date	Current Revision Description	Current Revision
A101	EXISTING PLANS	12/05/19		
A102	PROPOSED PLANS	12/05/19		
A103	3D IMAGES	04/27/21		



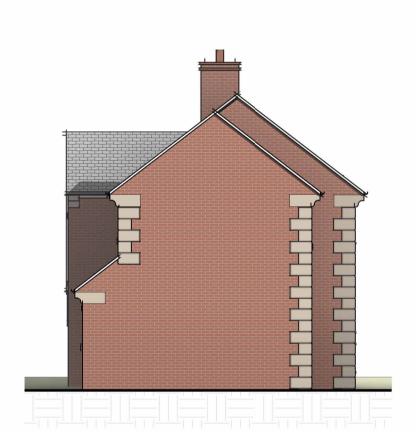
3 FRONT ELEVATION

1:100





1:100



5 RIGHT ELEVATION

1:100



6 REAR ELEVATION

1:100



registered
LABC
Partner Authority Scheme

West Midlands
B93 0LX

Tel: 01564 77 7172
Email: design@iaindenton.com

DISCLAIMERS

Knowle Solihull

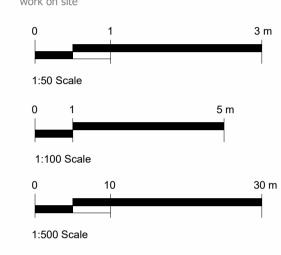
These drawings are copyrighted by Iain Denton Ltd 2014 and may not be reproduced, distributed or copied until payment in full has been made without the express written permission of Iain Denton Ltd.

It is the contractors responsability to check all dimensions prior to starting construction on site. Report any descrepancies to the Client or Iain Denton Ltd before proceeding. Do not scale, use figured dimensions only. Dimensions are taken from plasterboard face of stud partitions and internal block / brick face to masonry walls


Boundary positions shwon represent interpretations of existing situations on site and do not constitute a legal defintion. Clients are advised to verify all boudary positions on site and agree locations with neighbours prior to starting work.

Boundaries can be verified by checking title deeds or by consulting with your solicitor.

These proposals may include work covered by the Party Wall Act 1996. Notice should be given to neighbouring landowners prior to commencing work on site. If in doubt consult party wall surveyor prior to commencement of



Revision Schedule Oute



1 DORMSTON CLOSE

SOLIHULL, WEST MIDLANDS B91 3XW

TITL

PROPOSED PLANS

DRAWING PHASE

PLANNING

Client: IAN FARRELL

Project C4400 Number: Drawn By: Iain Denton

Sheet Number: A102

As indicated

14/06/2021
12:02:34 PRINT O

PRINT ON A1 PAPER