

TA6 Part 1 Preliminary Information Form

Introduction

Full names of the seller(s)

(a) Name of seller(s) if individual(s)

Personal details not available to view

(b) Please provide details of the capacity in which you are providing information for the sale.

Personal details not available to view

(c) Name of seller if a company

Personal details not available to view

When did you become the owner of, or get authority to sell, the property? (DD/MM/YYYY)

Personal details not available to view

Property being sold

Enter the full address

65 Undergreens Road Barrow-in-Furness LA14 4HW

What is the UPRN (Unique Property Reference Number) of the property?

36020422

Seller's solicitors

Enter the details of your solicitor's firm:

Name of solicitor's firm

Poole Townsend Estates Limited

Address

69-75 Duke Street Barrow in Furness LA14 1RP

Contact name

Pamela Atherton

Email

Patherton@pooletownsend.co.uk

Reference number

685733/1

About this form

This form is completed by the seller to supply the detailed information and documents which may be relied upon for both the marketing of your property and the conveyancing process.

Part 1 provides the material information needed by estate agents to start marketing your property.

Material information is explained in the National Trading Standards Estate and Letting Agency Team's guidance to estate agents, <u>Material Information in Property Listings (Sales)</u>, so that property listings comply with the Consumer Protection from Unfair Trading Regulations 2008.

Some of the information in Part 1 will also be needed by your solicitor for the conveyancing process.

Instructions to the seller

- The answers should be prepared by the person or persons named as owner on the deeds or HM Land Registry title or by the owner's legal representative(s) if selling under a power of attorney or grant of probate or representation. If there is more than one seller, you should prepare the answers together, or if only one seller prepares the form, the other(s) should check the answers given, and all sellers should then sign the form.
- You should answer the questions as accurately as you can from your own knowledge (or, in the case of legal representatives, you or the owner). You are not expected to have expert knowledge of legal or technical matters or matters that occurred prior to your ownership of the property, or information that can only be obtained by carrying out surveys, local authority searches or other enquiries.
- It is very important that your answers are truthful. If you give incorrect or incomplete information to the buyer (on this form or otherwise in writing or in conversation, whether through your estate agent or solicitor or directly to the buyer), a prospective buyer may make a claim for compensation from you or refuse to complete the purchase.
- If you become aware of any information which would alter any replies you have given, you must
 inform your solicitor immediately. This is as important as giving the right answers in the first place.
 You should not change any arrangements concerning the property (such as with a tenant or
 neighbour) and affecting the information you have given without consulting your solicitor first.
- If you do not know the answer to any question, you must say so. If you are unsure of the meaning of any questions or answers, please ask your solicitor. Completing this form is not mandatory, but omissions or delays in providing information may affect the sale.
- Please give your solicitor any letters, agreements, or other papers which help answer the questions. The buyer will want the originals, where you have them, in due course, for example, guarantees. If you are aware of any material or information which you are unable to supply with the answers, tell your solicitor. If some of the documentation is lost, you may need to obtain copies at your own expense. You should also pass on promptly to your solicitor any notices or other information you have received concerning the property, and any that arrive at any time before completion of the sale. If you are not sure if a notice is relevant to the sale, ask your solicitor.

Instructions to the buyer

- If, separately from this form, you receive any information about the property (in writing or in conversation, whether direct from the seller or through an estate agent or solicitor or directly to you) on which you wish to rely when buying the property, you should tell your solicitor.
- The seller will only be able to tell you about matters they know. They may not have knowledge of legal or technical matters or the contents of reports. You should not expect the seller to have knowledge of, or give information about, matters prior to their ownership of the property. To obtain up-to-date information about these matters you must make your own enquiries and investigations or

arrange for them to be carried out for you. Your solicitor will help you decide which searches you need when buying the property to provide you with the most up-to-date information.

• If you are obtaining a mortgage, please remember that the inspection carried out on behalf of your lender is not a survey but only a valuation for the lender's purposes. To satisfy yourself as to the physical and structural condition of the property, you should instruct a surveyor to carry out a survey for you. Even if the seller has guarantees or other documents relating to these aspects of the property, the seller is not giving any warranty of the condition of the property, and this is not included in the conveyancing work by your solicitor.

Definitions

'Access roads' means any road giving access to a place or to another road.

'Alterations' means work intended to change the function or appearance of a place or property. **'Building work'** means any work listed in <u>Regulation 3(1)</u> of the <u>Building Regulations 2010</u> and as amended in Wales since 2014.

'Buyer' means all buyers together where the property is being bought by more than one person. **'Commonhold'** is a form of ownership for multi-occupancy developments. Each unit-holder owns the freehold of their home, and a commonhold or residents' association owns and manages the common parts of the property.

'Commonhold community statement' means a document which makes provision in relation to specified land for (a) the rights and duties of the commonhold association, and (b) the rights and duties of the unit-holders.

'Commonhold unit' means a commonhold unit specified in a commonhold community statement. **'Consent'** means approval for matters affecting freehold title (for example a restrictive covenant) or leasehold title (such as for alterations).

'Freehold' means you own the property and the land it sits on.

'Flooding' means any case where land not normally covered by water becomes covered by water. **'Leasehold'** means you do not own the land the property stands on. A lease is an agreement between you and the owner of the freehold or of another lease. The lease sets out what you can and cannot do as a leaseholder.

'Listed property' means a property of special architectural or historic interest as "listed" in the <u>National Heritage List for England</u> and the <u>National Historic Assets of Wales</u>.

'Planning documents' means any planning permissions, building regulations approvals and completion certificates or planning orders or documents.

'Property' includes all buildings and land within its boundaries.

'Restrictive covenant' means clause(s) in deed(s) or lease(s) that limits what the owner of the land or lease can do with the property.

'Sale contract' means the legal contract between the buyer and seller for the purchase/sale of the property. It is a legal document and once the contract is exchanged it is legally binding on all parties. **'Searches'** includes reports in relation to a variety of matters covering topics such as local, planning and environmental.

'Seller' means all sellers together where the property is owned by more than one person.

'Shared ownership' means you buy a share in a property with an organisation such as a housing association, to whom you will pay rent on the part you don't own. Most homes purchased through shared ownership are leasehold.

'Solicitor' includes, for the purposes of this form, 'conveyancer' as defined by HM Land Registry Practice Guide 67.

1. Council Tax

What Council Tax band is the property in?

В

2. Asking price

What is the asking price of the property you are selling?

£240,000.00

3. Tenure, ownership and charges

3.1 Is your property freehold, leasehold or commonhold?
Freehold Leasehold Commonhold
Is your property owned via a shared ownership scheme?
Yes 🖌 No
3.2 What share of the property do you own?
%
3.3 How much rent do you pay each year for the remaining share of
£
3.4 What is the end date of your lease? (DD/MM/YYYY)
3.5 Have you applied to the landlord:
(a) for an extension of the lease?
Yes No
(b) to buy the freehold?
(c) to vary the terms of the lease?
Yes No

If Yes to any question in 3.5(a)-(c), please provide details of when you applied and whether the application has been accepted:

the property?

3.6 How much ground rent is due each year?

£

3.7 Does your lease say that the ground rent increases?

Yes		No
-----	--	----

(a) Date of next increase: (DD/MM/YYYY)

(b) Frequency of increase:

(c) Amount you will pay after the increase (if known):

£		

(d) How is the increase calculated?

3.8 Does the lease require you to pay service charges?



(a) Have you paid service charges?



3.9 Please give the dates of your last annual service charge (DD/MM/YYYY)

Го			

3.10 How much was your last annual service charge?

£

3.11 Is there a budget or known amount for the service charge this year?

Yes 🗌 No

f Yes.	please	provide any	[,] relevant	documents,	such as a	service	charge bi	11.
,								

Attached To follow

3.12 How frequently are the payments due?

Monthly Six month	nly Quarterly Annually
3.13 Please provide a copy of th	e commonhold community statement.
Attached To follow	1
3.14 How many units are there in	n the commonhold?
3.15 How much does your unit p	bay annually under the commonhold assessment?
£	
3.16 Does the commonhold have	e a reserve fund?
Yes No	
How much does your unit pay a	annually into the reserve fund?
£]
3.17 Do you have to pay any add	┘ ditional charges relating to the property (apart from council tax, utility
charges, etc.), for example, payr	ments to a management company or other person?
Yes 🖌 No	
If Yes, please give details	
3.18 How much is due annually	for these other charges?
£	
3.19 Do you have to pay anythin	ig towards the cost of maintaining access roads or footpaths?
Yes 🖌 No	
If Yes, please give details of	who payments are made to
·/ · ·	
3.20 How much is due annually	towards these costs?
3.20 How much is due annually f	towards these costs?

4.1 Is the property a house, bungalow, flat or maisonette?

✓ House Flat Bungalow Maisonette					
4.2 Is it detached, semi-detached, terraced or end of terrace?					
Detached Semi-detached Terraced	End of terrace				
4.3 What construction type or materials have been used in the property?					
Brick					
4.4 How many rooms does the property have?					
Bedrooms	3				
Deditions	5				
Bathrooms	1				
Reception Rooms	1				
Other	1				
If Other, please specify					
Kitchen					

5. Utilities and Services

5.1 Which of the following services are connected to the property?

Electricity:

Mains Solar panels	Wind turbine	Other	
If Other, please specify			

Water:

	metered)	✓ Mains (unnetereu		e water suppl	У	
f private wa	ter supply, p	lease give	details				
verage:							
 Mains s 	sewerage	Septic t	ank 🗌 (Cesspool	Small sewa	ige treatment	plant
ting:							
☑ Mains gas	Electric	: 🗌 Oil	LPG	Biofuel	Ground source heat pump	Air source heat pump	Oth
f Other, plea	ase specify						
	e following s	ervices are	e available a	at the propert	y?		
	e following s ✔ No	ervices are	e available a	at the propert	y?		
Broadband	✓ No	ervices are	available a	at the propert	y?		
Broadband	✓ No	ervices are	available a	at the propert	y?		
Broadband Yes Aobile signal	✓ No				y? the mobile sigr	nal?	
Broadband Yes Aobile signal	✓ No					nal?	
Broadband Yes Mobile signal Yes Are there any Yes	✓ No No v known issue	s or areas o				nal?	
Broadband Yes Nobile signal Yes Are there any Yes	 ✓ No ✓ No ✓ known issue ✓ No 	s or areas o				nal?	
Are there any Yes	 ✓ No ✓ No ✓ known issue ✓ No 	s or areas o				nal?	
Are there any Yes	 ✓ No ✓ No ✓ known issue ✓ No 	s or areas o				nal?	

6.1 Is off-road parking available?

🗸)	′es 🗌	No
-----	-------	----

Please specify the type of parking available

Driveway

6.2 Is a permit required for on-road parking?

Yes 🖌 No

6.3 What is the current annual charge of the permit?

£

6.4 Does the property have an electric vehicle (EV) charging point?

Yes 🖌 No		Yes	✓	No
----------	--	-----	---	----

If Yes, please specify the make and its location

7. Building Safety

7.1 Are you aware of any defects or hazards at the property that might lead to a fire or a structural failure?



If Yes, please give details

7.2 Have urgent or essential works been recommended?



(a) Are there any proposals for these works to be carried out?



(b) Have these works been carried out?

Yes	No No
-----	-------

Please provide further details and/or relevant documents

Attached	To follow
----------	-----------

8. Restrictions

8.1 Is the property (or any part of it) in a conservation area?

Yes Vo Not sure
Please supply a copy of any relevant documents
Attached To follow
8.2 Is the property (or any part of it) listed?
Yes 🖌 No
8.3 What is the grade of the listing?
Grade I Grade II* Grade II
Please provide a copy of any relevant documents, e.g. notice of listing, letter from the local authority confirming listing.
Attached To follow
8.4 Does your title contain any restrictive covenants affecting the use of the property?
Yes 🖌 No
Please supply a copy of your title and any other relevant documents
Attached To follow
8.5 Are any trees on your property subject to a Tree Preservation Order?
Yes Vo Not sure
(a) Have the terms of the order been complied with?
Yes No Not sure
(b) Please supply a copy of any relevant documents
Attached To follow

9. Rights and informal arrangements

9.1 Does the property benefit from any rights or arrangements over any neighbouring property (this includes any rights of way)?

🗌 Yes 🗹 No 📃 Not known

If Yes, please give details

9.2 Does ownership of the property carry a responsibility to contribute towards the cost of any jointly used services, such as maintenance of a shared driveway, a boundary or drain?


Yes No 🗸 Not known

If Yes, please give details

9.3 Has anyone taken steps to prevent access to the property, or to complain about or demand payment for access to the property?


ter access to the broker of t
Yes 🖌 No
If Yes, please give details
0.4 De very brown of one of the following rights on engagements which offset the group reference
9.4 Do you know of any of the following rights or arrangements which affect the property:
(a) Rights of light?
Yes 🖌 No
(b) Rights of support from adjoining properties?
Yes V No

(c) Customary rights (e.g. rights deriving from local traditions)?




9.5 Do you know if any of the following arrangements affect the property:

(a) Other people's rights to mines and minerals under the land?



(b) Chancel repair liability?



(c) Other people's rights to take things from the land (such as timber, hay or fish)?



If Yes, please give details


9.6 Do you know if there are any other rights or arrangements affecting the property? This includes any rights of way.

Yes 🖌 No	
If Yes, please give details	
9.7 Do any drains, pipes or wires	serving the property cross any neighbour's property?
🗌 Yes 🗌 No 🗹 Not kr	nown
9.8 Do any drains, pipes or wires	leading to any neighbour's property cross the property?
Yes No 🗸 Not kr	nown
9.9 Is there any agreement or arra	angement about drains, pipes or wires?
🗌 Yes 📃 No 🔽 Not kr	nown
Please supply a copy	
Attached To follow	
If not documented, please give	e details

10. Flood risk

10.1 What is the flood risk for the area around the property?

	Low
10	2 Has any part of the property (buildings, surrounding garden or land) ever been flooded?



(a) When did the flooding take place? (MM/YYYY)?

(b) Which parts flooded?

(c) What type of flooding took place? Ground Water

Yes No					
Sewer flooding					
Yes No					
Surface water					
Yes No					
Coastal flooding					
Yes No					
River flooding					
Yes No					
Other					
Yes No					
If Yes, please give details:					

10.3 Are there any defences to prevent flooding installed at theproperty?

Yes 🖌 No		
Yes, please give details:		
stal erosion		

10.4 If the property is near the coast, is there any known risk of coastal erosion affecting the property?

Yes No 🖌 Not applicable	
Please give details:	


11. Outstanding building work or approvals

11.1 Are you aware of any breaches of planning permission conditions or building regulations consent conditions, unfinished work or work that does not have all necessary consents?



If Yes, please give details:

11.2 Are there any planning or building control issues to resolve?



If Yes, please give details:

12. Notices and proposals

12.1 Have any notices or correspondence been received or sent (e.g. from or to a neighbour, council or government department), or any negotiations or discussions taken place, which affect the property or a property nearby?

Yes	 Image: A start of the start of	No	


If Yes, please give details:

12.2 Are you aware of any plans or proposals to develop property or land nearby?



If Yes, please give details:

12.3 Are you aware of any proposals to make alterations to or change the use of buildings nearby?



If Yes, please give details:

13. Accessibility

Does the property have:


(a) Step free access from the street to inside the property (e.g.ramps / lifts)?

Yes	✓	No
-----	---	----

(b) Wet room / level access shower?

✓ Yes No

(c) Lateral living (entrance level living accommodation)?



(d) Other accessibility adaptations?

If Yes to 13(a)-(d) please give details:

Level access shower

14. Coalfield or mining area

Are you aware of the property being on a past or present coalfield or directly impacted by the effect of other mining activity?

