



## KFB: Key Facts For Buyers

A Guide to This Property & the Local Area

Thursday 29<sup>th</sup> August 2024



MEWSTONE AVENUE, WEMBURY, PLYMOUTH, PL9

#### **Lang Town & Country**

6 The Broadway Plymstock Plymouth PL9 7AU 01752 456000

Natalie@langtownandcountry.com www.langtownandcountry.com









## Property

#### **Overview**









#### **Property**

Type: Detached

**Bedrooms:** 3

Plot Area: 0.08 acres Year Built: 1950-1966 **Council Tax:** Band E **Annual Estimate:** £2,899 **Title Number:** DN5837

Freehold Tenure:

#### **Local Area**

**Local Authority:** Devon **Conservation Area:** No

Flood Risk:

• Rivers & Seas No Risk

 Surface Water Medium **Estimated Broadband Speeds** 

(Standard - Superfast - Ultrafast)

**45** 13 mb/s mb/s mb/s



(based on calls indoors)









Satellite/Fibre TV Availability:





















# Area **Schools**

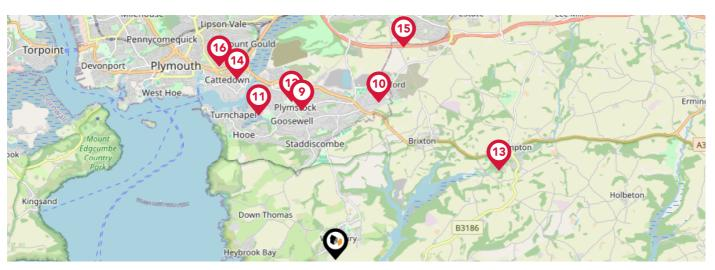




		Nursery	Primary	Secondary	College	Private
1	Wembury Primary School Ofsted Rating: Good   Pupils: 184   Distance:0.54		<b>✓</b>			
2	Newton Ferrers Church of England Primary School Ofsted Rating: Good   Pupils: 125   Distance: 1.72		<b>✓</b>			
3	Coombe Dean School Ofsted Rating: Good   Pupils: 995   Distance: 2.27			V		
4	Goosewell Primary Academy Ofsted Rating: Good   Pupils: 419   Distance:2.32		$\checkmark$			
5	St Mary's Church of England Primary School Ofsted Rating: Outstanding   Pupils: 102   Distance: 2.54		<b>✓</b>			
<b>6</b>	Elburton Primary School Ofsted Rating: Outstanding   Pupils: 465   Distance: 2.59		<b>✓</b>			
7	Hooe Primary Academy Ofsted Rating: Good   Pupils: 212   Distance:2.73		<b>✓</b>			
8	Morley Meadow Primary School Ofsted Rating: Good   Pupils: 224   Distance: 2.88		<b>▽</b>			

# Area **Schools**



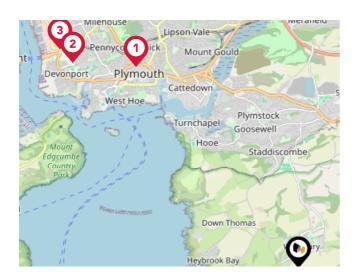


		Nursery	Primary	Secondary	College	Private
9	Plymstock School Ofsted Rating: Good   Pupils: 1671   Distance: 2.9			$\checkmark$		
10	Sherford Vale School & Nursery Ofsted Rating: Good   Pupils: 258   Distance: 3.09		lacksquare			
11)	Oreston Community Academy Ofsted Rating: Good   Pupils: 419   Distance: 3.1		$\checkmark$			
12	Pomphlett Primary School  Ofsted Rating: Good   Pupils: 424   Distance: 3.11		<b>V</b>			
13	Yealmpton Primary School Ofsted Rating: Good   Pupils: 180   Distance: 3.52		$\checkmark$			
14	Prince Rock Primary School Ofsted Rating: Outstanding   Pupils: 408   Distance: 3.9		<b>▽</b>			
15	Plympton St Maurice Primary School Ofsted Rating: Good   Pupils: 187   Distance: 4.22		<b>✓</b>			
16	Salisbury Road Primary School Ofsted Rating: Good   Pupils: 381   Distance: 4.27		<b>✓</b>			

#### Area

## **Transport (National)**





#### National Rail Stations

Pin	Name	Distance
1	Plymouth Rail Station	4.9 miles
2	Devonport Rail Station	5.78 miles
3	Dockyard (Plymouth) Rail Station	6.13 miles



#### Trunk Roads/Motorways

Pin	Name	Distance
1	M5 J31	34.88 miles
2	M5 J30	38.04 miles
3	M5 J29	38.92 miles
4	M5 J28	48.02 miles



#### Airports/Helipads

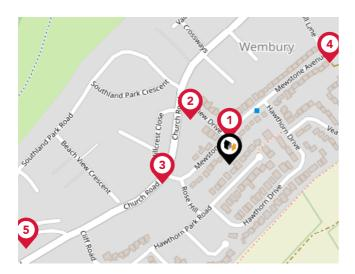
Pin	Name	Distance
•	Glenholt	7.11 miles
2	Exeter Airport	40.43 miles
3	St Mawgan	41.98 miles
4	Joppa	72.17 miles



### Area

## **Transport (Local)**





#### Bus Stops/Stations

Pin	Name	Distance
1	Hawthorn Drive	0.03 miles
2	Sea View Drive	0.07 miles
3	Mewstone Avenue Bottom	0.08 miles
4	Brownhill Lane	0.17 miles
5	Southland Park Terminus	0.26 miles



#### Ferry Terminals

Pin	Name	Distance
1	Warren Point Ferry Landing	1.11 miles
2	Newton Ferrers Ferry Landing	1.1 miles
3	Noss Mayo Ferry Landing	1.22 miles



## Agent **Disclaimer**



#### Important - Please Read

These particulars do not constitute any part of an offer or contract. All statements in these details are made without liability on the part of Lang Town & Country or the seller.

They should not be relied upon as a statement or representation of fact and, although believed to be correct, are not guaranteed and form no part of an offer or contract. Any intending buyers must satisfy themselves as to their correctness.

Please note that all appliances and heating systems are not tested by Lang Town & Country and therefore no warranties can be given as to their good working order.



# Lang Town & Country **Data Quality**

We are committed to comprehensive property data being made available upfront to make the home buying and selling process quicker, easier and cheaper. This is why we have partnered with Sprift, the UK's leading supplier of property-specific data.



## Contains public sector information licensed under the Open Government License v3.0

The information contained within this report is for general information purposes only and to act as a guide to the best way to market your property for the asking price.

Sprift Technologies Ltd aggregate this data from a wide variety of sources and while we endeavour to keep the information up to date and correct, we make no representations or warranties of any kind, express or implied, about the completeness, accuracy, reliability, of the information or related graphics contained within this report for any purpose.

Any reliance you place on such information is therefore strictly at your own risk. In no event will we be liable for any loss or damage including without limitation, indirect or consequential loss or damage, or any loss or damage whatsoever arising from loss of data or profits arising out of, or in connection with, the use of this report.



#### Lang Town & Country

6 The Broadway Plymstock Plymouth PL9 7AU

01752 456000

Natalie@langtownandcountry.com www.langtownandcountry.com





















