



See More Online

KFB: Key Facts For Buyers

A Guide to This Property & the Local Area

Monday 16th September 2024



HAVERS AVENUE, HERSHAM, WALTON-ON-THAMES, KT12

Example Agent

38 High Street Walton on Thames Surrey KT12 1DE 01932 221 331 lily@jamesneave.co.uk www.exampleagent.com





Property

Overview









Property

Semi-Detached Type:

Bedrooms:

Floor Area: 1,248 ft² / 116 m²

0.06 acres Plot Area: Year Built: 1967-1975 **Council Tax:** Band E **Annual Estimate:** £2,852 **Title Number:** SY166181

Freehold Tenure:

Local Area

Local Authority: Elmbridge

Conservation Area: Flood Risk:

• Rivers & Seas

Surface Water

No

Low

Medium

Estimated Broadband Speeds

(Standard - Superfast - Ultrafast)

4

73

1000

mb/s





Mobile Coverage:

(based on calls indoors)











Satellite/Fibre TV Availability:

















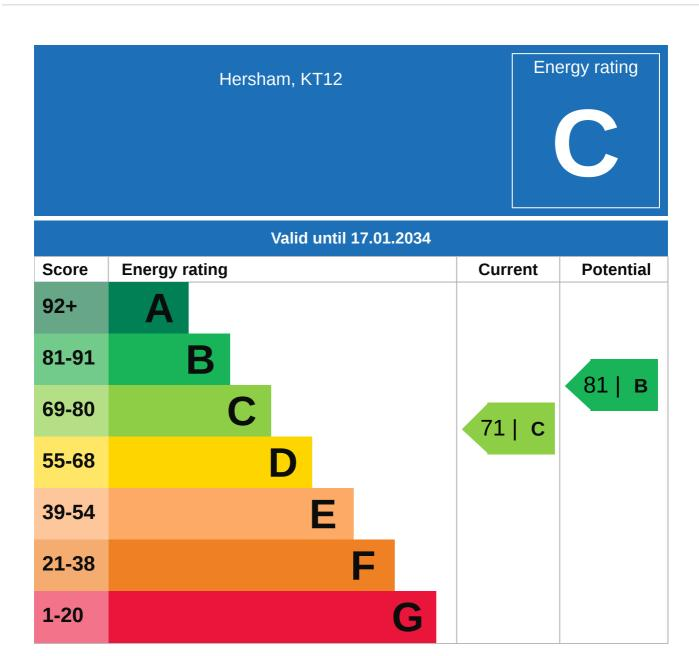






Property **EPC - Certificate**





Property

EPC - Additional Data



Additional EPC Data

Property Type: House

Build Form: Semi-Detached

Marketed sale **Transaction Type:**

Energy Tariff: Single

Main Fuel: Mains gas (not community)

Main Gas: Yes

Flat Top Storey: No

Top Storey: 0

Glazing Type: Double glazing installed during or after 2002

Previous Extension:

Open Fireplace: 1

Ventilation: Natural

Walls: Cavity wall, filled cavity

Walls Energy: Average

Pitched, 100 mm loft insulation **Roof:**

Roof Energy: Average

Main Heating: Boiler and radiators, mains gas

Main Heating

Programmer, room thermostat and TRVs **Controls:**

Hot Water System: From main system

Hot Water Energy

Efficiency:

Good

Lighting: Low energy lighting in all fixed outlets

Floors: Solid, no insulation (assumed)

Total Floor Area: 116 m^2

Area

Schools





		Nursery	Primary	Secondary	College	Private
1	Burhill Primary School Ofsted Rating: Good Pupils: 578 Distance:0.02		✓			
2	North East Surrey Secondary Short Stay School Ofsted Rating: Good Pupils: 18 Distance: 0.55			\checkmark		
3	Bell Farm Primary School Ofsted Rating: Good Pupils: 671 Distance:0.57		✓			
4	Three Rivers Academy Ofsted Rating: Good Pupils: 1457 Distance:0.68			\checkmark		
5	Cardinal Newman Catholic Primary School Ofsted Rating: Good Pupils: 410 Distance:0.76		✓			
6	The Danesfield Manor School Ofsted Rating: Not Rated Pupils: 146 Distance:1.12		V			
7	Claremont Fan Court School Ofsted Rating: Not Rated Pupils: 1162 Distance:1.17			\checkmark		
8	ACS Cobham International School Ofsted Rating: Not Rated Pupils: 1324 Distance:1.19			\checkmark		

Area

Schools





		Nursery	Primary	Secondary	College	Private
9	Walton Oak Primary School Ofsted Rating: Good Pupils: 428 Distance:1.37		✓			
10	Cleves School Ofsted Rating: Outstanding Pupils: 720 Distance:1.43		▽			
11)	Walton Leigh School Ofsted Rating: Outstanding Pupils: 86 Distance:1.45			\checkmark		
12	Esher Church of England High School Ofsted Rating: Good Pupils: 1172 Distance:1.47			\checkmark		
13	Esher Church School Ofsted Rating: Good Pupils: 371 Distance:1.53		✓			
14	Shrewsbury House Pre Preparatory School Ofsted Rating: Not Rated Pupils: 76 Distance: 1.63		V			
1 5	Ashley Church of England Primary School Ofsted Rating: Good Pupils: 564 Distance: 1.64		✓			
16	Cobham Free School Ofsted Rating: Good Pupils: 948 Distance:1.72		\checkmark	\checkmark		

Transport (National)





National Rail Stations

Pin	Name	Distance
•	Hersham Rail Station	0.91 miles
2	Walton-on-Thames Rail Station	0.99 miles
3	Claygate Rail Station	2.09 miles



Trunk Roads/Motorways

Pin	Name	Distance	
1	M3 J1	3.93 miles	
2	M25 J10	3.73 miles	
3	M25 J9	5.37 miles	
4	M25 J11	4.95 miles	
5	M4 J3	8.79 miles	



Airports/Helipads

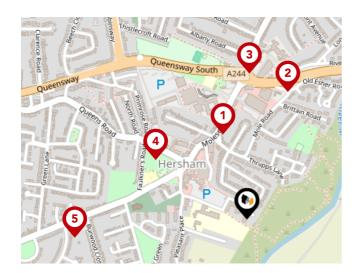
Pin	Name	Distance	
1	Heathrow Airport Terminal 4	6.99 miles	
2	Heathrow Airport	8.01 miles	
3	Gatwick Airport	17.01 miles	
4	Leaves Green	18.68 miles	



Area

Transport (Local)





Bus Stops/Stations

Pin	Name	Distance
1	Thrupps Lane	0.21 miles
2	Barley Mow	0.31 miles
3	Library	0.34 miles
4	The Green	0.25 miles
5	Burwood Close	0.4 miles



Local Connections

Pin	Name	Distance
1	Hatton Cross Underground Station	7.17 miles
2	Heathrow Terminal 4 Underground Station	6.9 miles
3	Hounslow Central Underground Station	7.5 miles

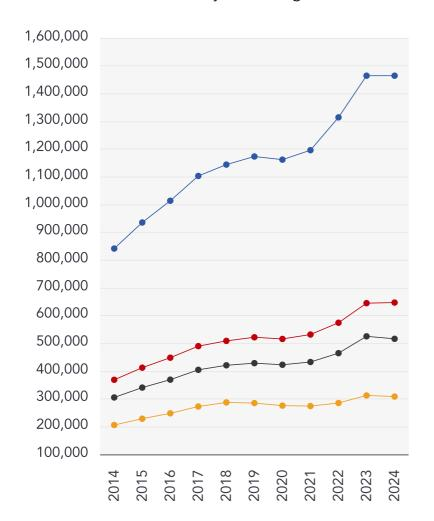


Market

House Price Statistics



10 Year History of Average House Prices by Property Type in KT12







Example Agent **About Us**





Example Agent

James Neave the Estate Agents are independently-owned property specialists based on Walton on Thames High Street. We don't believe that all Estate Agents are the same. We firmly believe that the decision of which Estate Agent you instruct to sell or let your home will have an impact on the outcome. We focus on doing all we can to bring our customers complete satisfaction. Our desire to bend over backwards when necessary has won us many friends, and we are proud to say a significant proportion of our work is repeat business and referral. Establishing long-lasting relationships is key to our ongoing success.



Example Agent

Testimonials



Testimonial 1



"James Neave was the answer to our long, two year search for a buyer. We previously listed with multiple agencies in the past albeit, to no avail. The frustration was quickly remedied once we listed with James Neave who showed honesty and determination, and within one month of listing, a buyer was found. Thank you James Neaves for going above and beyond limits"

Testimonial 2



"Words cannot express our sincerest thanks to you. You've made our move a reality and for that we will be forever indebted to you and your team."

Testimonial 3



"We were really impressed by all the help and advice provided by Andy and the team at James Neave . All through the process we knew if we had any issues, someone was always on hand to help . James Neave have a real understanding and focus on helping families through the difficult period of a move. Their service is first class and they truly know each client / property inside out"







Example Agent

Data Quality

We are committed to comprehensive property data being made available upfront to make the home buying and selling process quicker, easier and cheaper. This is why we have partnered with Sprift, the UK's leading supplier of property-specific data.



Contains public sector information licensed under the Open Government License v3.0

The information contained within this report is for general information purposes only and to act as a guide to the best way to market your property for the asking price.

Sprift Technologies Ltd aggregate this data from a wide variety of sources and while we endeavour to keep the information up to date and correct, we make no representations or warranties of any kind, express or implied, about the completeness, accuracy, reliability, of the information or related graphics contained within this report for any purpose.

Any reliance you place on such information is therefore strictly at your own risk. In no event will we be liable for any loss or damage including without limitation, indirect or consequential loss or damage, or any loss or damage whatsoever arising from loss of data or profits arising out of, or in connection with, the use of this report.



Example Agent

38 High Street Walton on Thames Surrey
KT12 1DE
01932 221 331
lily@jamesneave.co.uk

lily@jamesneave.co.uk www.exampleagent.com

















