




See More Online

KFB: Key Facts For Buyers

A Guide to This Property & the Local Area

Tuesday 01st April 2025



ABBOTT ROAD, DIDCOT, OX11

Hodsons

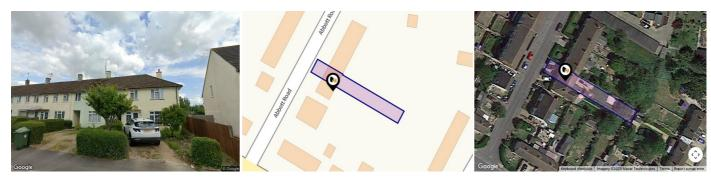
220 Broadway Didcot Oxfordshire OX11 8RS 01235 511406 Leanne.Ferguson@hodsons.co.uk www.hodsons.co.uk





Property **Overview**





Property

Туре:	Terraced	Tenure:	Freehold	
Bedrooms:	4			
Floor Area:	1,115 ft ² / 103 m ²			
Plot Area:	0.09 acres			
Year Built :	1950-1966			
Council Tax :	Band C			
Annual Estimate:	£2,200			
Title Number:	ON85368			

Local Area

Local Authority:	South oxfordshire	
Conservation Area:	No	
Flood Risk:		
 Rivers & Seas 	Very low	
Surface Water	Very low	

Estimated Broadband Speeds (Standard - Superfast - Ultrafast)

14 291 mb/s





Mobile Coverage: (based on calls indoors)



Satellite/Fibre TV Availability:



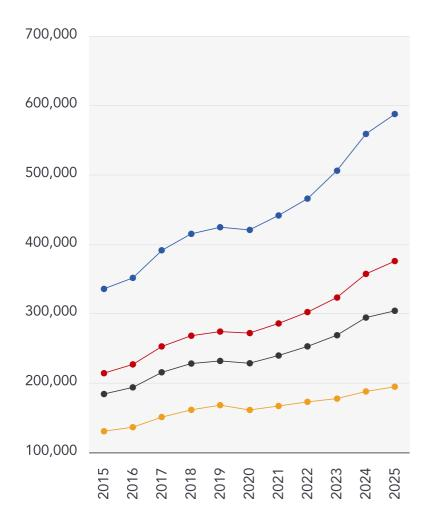




Market House Price Statistics



10 Year History of Average House Prices by Property Type in OX11



Detached

+75.07%

Semi-Detached

+75.42%

Terraced

+65.11%

Flat

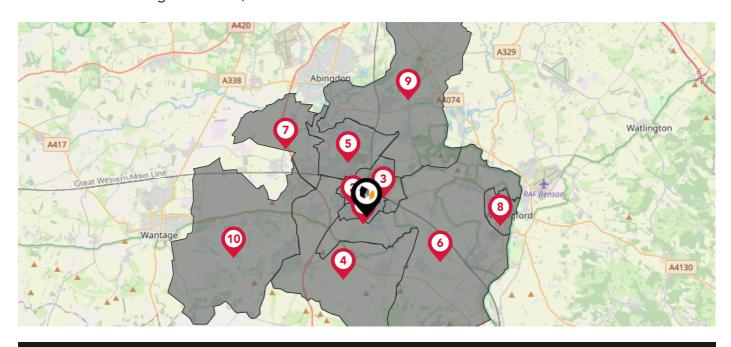
+49.1%



Maps Council Wards



The UK is divided into wards that are used for local elections to elect local government councillors. Sometimes these are known as 'electoral divisions'. Population counts can vary substantially between wards, but the national average is about 5,500



Nearby Council Wards

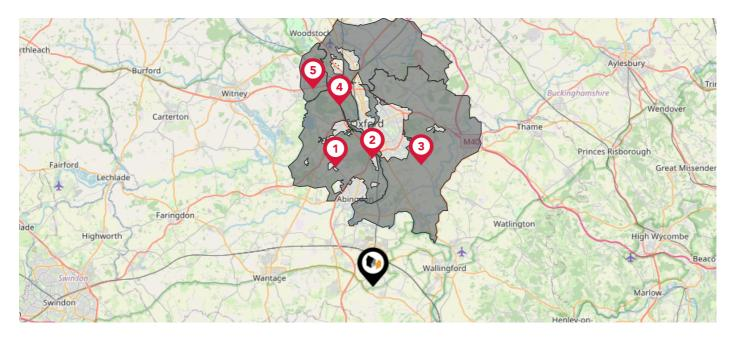
rical by Cour	
1	Didcot South Ward
2	Didcot West Ward
3	Didcot North East Ward
4	Blewbury & Harwell Ward
5	Sutton Courtenay Ward
6	Cholsey Ward
7	Drayton Ward
8	Wallingford Ward
9	Sandford & the Wittenhams Ward
10	Hendreds Ward



Maps **Green Belt**



This map displays nearby areas that have been designated as Green Belt...



Nearby Green Belt Land

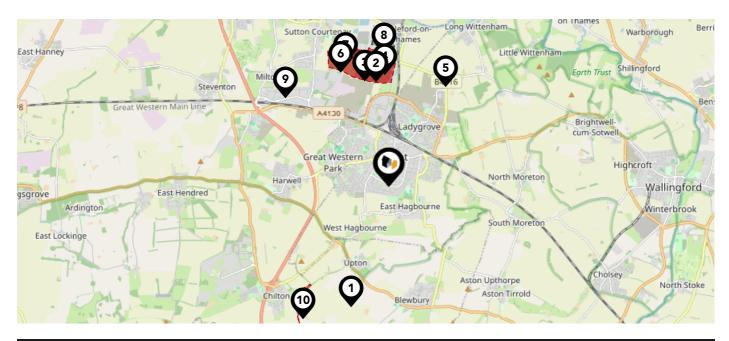
1	Oxford Green Belt - Vale of White Horse
2	Oxford Green Belt - Oxford
3	Oxford Green Belt - South Oxfordshire
4	Oxford Green Belt - Cherwell
5	Oxford Green Belt - West Oxfordshire



Hodsons Jales | Lettings

Maps Landfill Sites

This map displays the location of known landfill sites. Historic sites are where there is no environmental permit in force. Active sites are currently authorised by the Environment Agency under Environmental Permitting Regulations.



Nearby Landfill Sites

1	Upton Lodge-Upton, Oxfordshire	Historic Landfill	
2	Sutton Courtenay 6 Acre Site-Sutton Courtenay, Oxfordshire	Historic Landfill	
3	Waste Recycling Group	Active Landfill	
4	Radcot Farm-Appleford, Abingdon, Oxfordshire	Historic Landfill	
5	Pearith Farm-Appleford, Abingdon, Oxfordshire	Historic Landfill	
6	Sutton Courtenay Waste Recycling Centre-Appleford Sidings, Sutton Courtenay, Abingdon, Oxfordshire	Historic Landfill	
Ø	Hobbyhorse Lane North-Sutton Courtenay, Oxfordshire	Historic Landfill	
8	Sutton Courtenay 90 Acre Site-Sutton Courtenay, Oxfordshire	Historic Landfill	
Ŷ	Manor Farm-Milton, Oxfordshire	Historic Landfill	
	EA/EPR/HB3901CX/V002	Active Landfill	



Area **Schools**



Hilton Interchange	Great Western Park 7	Ladygrove B Didcot C Fleet Meadow	Hadden w
Wantage Road Harwell A A4185	117 West Hagbourne	t Hagbourne	North Moreton Great Western Main The South Moreton

		Nursery	Primary	Secondary	College	Private
•	Northbourne Church of England Primary School Ofsted Rating: Good Pupils: 342 Distance:0.12					
2	St Birinus School Ofsted Rating: Good Pupils: 1166 Distance:0.23			\checkmark		
3	Willowcroft Community School Ofsted Rating: Good Pupils: 499 Distance:0.32					
4	Hagbourne Church of England Primary School Ofsted Rating: Good Pupils:0 Distance:0.59					
5	Didcot Girls' School Ofsted Rating: Outstanding Pupils: 1616 Distance:0.62					
6	Manor Primary School Ofsted Rating: Good Pupils: 330 Distance:0.62					
Ø	Aureus Primary School Ofsted Rating: Outstanding Pupils: 424 Distance:0.7					
8	Lydalls Nursery School Ofsted Rating: Good Pupils: 75 Distance:0.75					



Area **Schools**



8 Great Western Main Line	A4130 13 10 10	Bright cum-Sc	
	Gr 12 ern Didcot	North Moreton	Highcroft Wallingford
Kingsgrove East Hendred on Ardington	East Hagbourne West Hagbourne	South Moreton	Winterbrook
East Lockinge	Upton		
	Chilton B.10.ry	Aston Upthorpe Aston Tirrold	holsey North Stok

		Nursery	Primary	Secondary	College	Private
9	Stephen Freeman Community Primary School Ofsted Rating: Good Pupils: 450 Distance:1.03					
10	All Saints Church of England Primary School Ofsted Rating: Good Pupils: 427 Distance:1.03					
	Didcot Primary Academy Ofsted Rating: Outstanding Pupils: 451 Distance:1.06					
12	UTC Oxfordshire Ofsted Rating: Good Pupils: 288 Distance:1.09			\checkmark		
13	Ladygrove Park Primary School Ofsted Rating: Good Pupils: 426 Distance:1.17					
14	Aureus School Ofsted Rating: Requires improvement Pupils: 545 Distance:1.22					
15	Harwell Primary School Ofsted Rating: Good Pupils: 205 Distance:2.06					
16	Blewbury Church of England Primary School Ofsted Rating: Good Pupils: 116 Distance:2.11					



Environment Soils & Clay



Ground Composition for this Address (Surrounding square kilometer zone around property)

Carbon Content: Parent Material Grain: Soil Group:	NONE ARGILLIC - ARENACEOUS MEDIUM TO LIGHT(SILTY) TO HEAVY	Soil Texture: Soil Depth:	CLAYEY LOAM TO SANDY LOAM DEEP
	A4130 RC,FS Great Western Park Harwell West Hagbourn Upton	East Hagbourne	RC,FS RC,FS R

Primary Classifications (Most Common Clay Types)

C/M	Claystone / Mudstone
FPC,S	Floodplain Clay, Sand / Gravel
FC,S	Fluvial Clays & Silts
FC,S,G	Fluvial Clays, Silts, Sands & Gravel
PM/EC	Prequaternary Marine / Estuarine Clay / Silt
QM/EC	Quaternary Marine / Estuarine Clay / Silt
RC	Residual Clay
RC/LL	Residual Clay & Loamy Loess
RC,S	River Clay & Silt
RC,FS	Riverine Clay & Floodplain Sands and Gravel
RC,FL	Riverine Clay & Fluvial Sands and Gravel
тс	Terrace Clay
TC/LL	Terrace Clay & Loamy Loess



Area Transport (National)





National Rail Stations

Pin	Name	Distance
	Didcot Parkway Rail Station	0.82 miles
2	Appleford Rail Station	2.81 miles
3	Culham Rail Station	3.8 miles



Trunk Roads/Motorways

Pin	Name	Distance
1	M4 J13	10.5 miles
2	M40 J8A	11.76 miles
3	M40 J8	11.76 miles
4	M40 J7	11.91 miles
5	M4 J12	13.58 miles



Area Transport (Local)





Bus Stops/Stations

Pin	Name	Distance
1	Cockcroft Road Shops	0.1 miles
2	Barnes Road	0.16 miles
3	Didcot Wave	0.11 miles
4	Green Road	0.2 miles
5	Royal Berkshire Court	0.25 miles



Hodsons About Us





Hodsons

...your move, our passion

Hodsons Estate Agents is an independent and established familyrun Estate Agency. As local agents we provide an exemplary property service throughout Didcot, Wallingford and all the surrounding villages.

We are dedicated to understanding your needs and putting your interests first, guiding you through your property journey, giving honest, professional advice until completion. Yes, we are genuinely interested! The outcome does matter to us! We will go above and beyond to get you moving. Backed by the Law Society, extra peace of mind is assured. If you are considering moving, or would simply like some advice, talk to us today.



Hodsons **Testimonials**

Testimonial 1

The Team at Hodsons, Didcot, have done a great job for us. They gave us a professional, efficient and friendly service right from the valuation at the start, through the excellent photographs for the sales details, handling all the visits, to the successful conclusion. The Team were all excellent throughout but special thanks to Leeanne for going the extra mile with an out-of-hours visit. We can thoroughly recommend their Team. Our thanks to Anita, Leeanne

Testimonial 2

The staff are just amazing. They helped us to buy our first home in Didcot, lots of ups and downs but the staff were with us to go through the journey. Thank you so much to Anita, Patrick and everyone in Hodsons!

Testimonial 3

Excellent services from Hodsons team in Didcot. We had a long journey for our house haunting and thanks to Alen for helping us to ensure that we know the details about the properties. Also I need to highlight the spectacular service that we received from Patrick who managed the process for us.

Testimonial 4

Myself and my husband found a house that we loved and leanne from hodsons Didcot showed us around it and a few others. She managed to fit us in really last minute (2 hours notice if that) and was so warm and lovely during these viewings. We have had lots of contact with leanne since and she is always keeping us in the loop and always responds to us the same day. She had been so understanding and helpful.

/hodsonsproperty



/hodsonsestateagents



/hodsons_estate_agents









Agent Disclaimer



Important - Please Read

These particulars do not constitute any part of an offer or contract. All statements in these details are made without liability on the part of Hodsons or the seller.

They should not be relied upon as a statement or representation of fact and, although believed to be correct, are not guaranteed and form no part of an offer or contract. Any intending buyers must satisfy themselves as to their correctness.

Please note that all appliances and heating systems are not tested by Hodsons and therefore no warranties can be given as to their good working order.



Hodsons Data Quality

We are committed to comprehensive property data being made available upfront to make the home buying and selling process quicker, easier and cheaper. This is why we have partnered with Sprift, the UK's leading supplier of propertyspecific data.



Contains public sector information licensed under the Open Government License v3.0

The information contained within this report is for general information purposes only and to act as a guide to the best way to market your property for the asking price.

Sprift Technologies Ltd aggregate this data from a wide variety of sources and while we endeavour to keep the information up to date and correct, we make no representations or warranties of any kind, express or implied, about the completeness, accuracy, reliability, of the information or related graphics contained within this report for any purpose.

Any reliance you place on such information is therefore strictly at your own risk. In no event will we be liable for any loss or damage including without limitation, indirect or consequential loss or damage, or any loss or damage whatsoever arising from loss of data or profits arising out of, or in connection with, the use of this report.



Hodsons

220 Broadway Didcot Oxfordshire OX11 8RS 01235 511406 Leanne.Ferguson@hodsons.co.uk www.hodsons.co.uk











0 7







Office for National Statistics





Valuation Office Agency



