

Price £600,000

Freehold

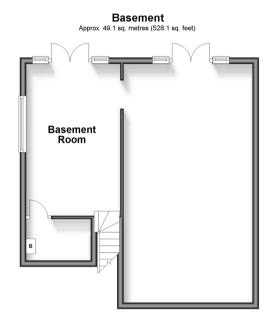
4x ∰ 2x 🚅 3x 🕮

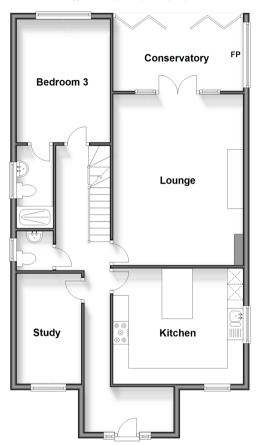
Lewis Road, Istead Rise, Kent, DA13

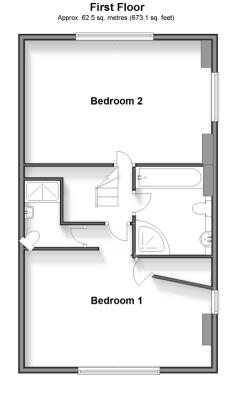


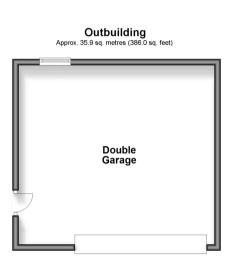
Ground Floor

Approx. 88.9 sq. metres (956.8 sq. feet)









Accommodation

GROUND FLOOR

Hallway Cloakroom

Lounge: 18'0 x 13'9 (5.49m x 4.19m) Conservatory: 14'0 x 7'7 (4.27m x 2.31m) Study: 11'4 x 6'9 (3.46m x 2.06m) Kitchen: 13'8 x 12'1 (4.17m x 3.69m) Bedroom 3: 12'10 x 9'8 (3.91m x 2.95m)

Ensuite Shower Room: 8'5 x 3'9 (2.57m x 1.14m)

BASEMENT

Dining Room: $25'0 \times 13'6 (7.63m \times 4.12m)$ Basement Room: $15'11 \times 9'6 (4.85m \times 2.90m)$ Boiler Room: $6'3 \times 4'4 (1.91m \times 1.32m)$

FIRST FLOOR

Landing

Bedroom 1: 16'3 x 12'3 (4.96m x 3.74m)
Ensuite Shower Room: 6'11 x 6'1 (2.11m x 1.86m)
Walk in Wardrobe: 6'11 x 5'1 (2.11m x 1.55m)
Bedroom 2: 17'7 x 13'0 (5.36m x 3.97m)
Bathroom: 9'3 x 8'0 (2.82m x 2.44m)

OUTBUILDING

Double Garage

OUTSIDE

Driveway Front Garden Rear Garden















Main features

- Offered with no onward chain
- Short drive to Meopham Station
- Walking distance to local shops and amenities
- Several good schools including Istead Rise
 School and Meopham Community Academy
- Set across 3 floors and potential for annex (subject to consents)



Nearest Schools

Primary & Secondary Schools: Istead Rise Primary 0.1 miles, Kings Farm Primary 1.4 miles, Shears Green Junior School 1.4 miles, The Ifield School 1.4 miles, Saint George's C of E School 1.7 miles, Northfleet School for Girls 1.8 miles, Longfield Academy 2.0 miles



Transport Information

Train Stations: Meopham 1.2 miles, Sole Street 1.8 miles, Longfield 2.2 miles



Address

Lewis Road, Istead Rise, Kent, DA13



Directions

For directions to this property please contact us.





Call Meopham Branch 01474 813100 ■ wardsofkent.co.uk







■ Through a Homewise Home For Life Plan people aged 60+ can secure this property for up to 59% less, by purchasing a Lifetime Lease.





