



See More Online

KFT: Key Facts for Tenants

An Insight Into This Property & the Local Market

Wednesday 21st August 2024



WYNNSTAY HALL ESTATE, RUABON, WREXHAM, LL14

Wingetts | Wrexham

01978 353553 annette@wingetts.co.uk www.wingetts.co.uk/





Property Overview





Property

| Туре: | Terraced | Tenure: |
|------------------|-----------------------------------------|-----------------|
| Bedrooms: | 3 | Start Date: |
| Floor Area: | 721 ft ² / 67 m ² | End Date: |
| Plot Area: | 0.07 acres | Lease Term: |
| Year Built : | Before 1900 | Term Remaining: |
| Council Tax : | Band F | |
| Annual Estimate: | £2,909 | |
| Title Number: | CYM34401 | |

Local Area

| Local Authority: | Wrexham | |
|---------------------------------------|----------|--|
| Conservation Area: | No | |
| Flood Risk: | | |
| Rivers & Seas | No Risk | |
| Surface Water | Very Low | |

Estimated Broadband Speeds (Standard - Superfast - Ultrafast)





Leasehold 03/05/2001 04/05/2901

877 years

900 years from 4 May 2001











Satellite/Fibre TV Availability:







Property Multiple Title Plans

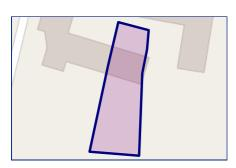


Freehold Title Plan



WA811555

Leasehold Title Plan



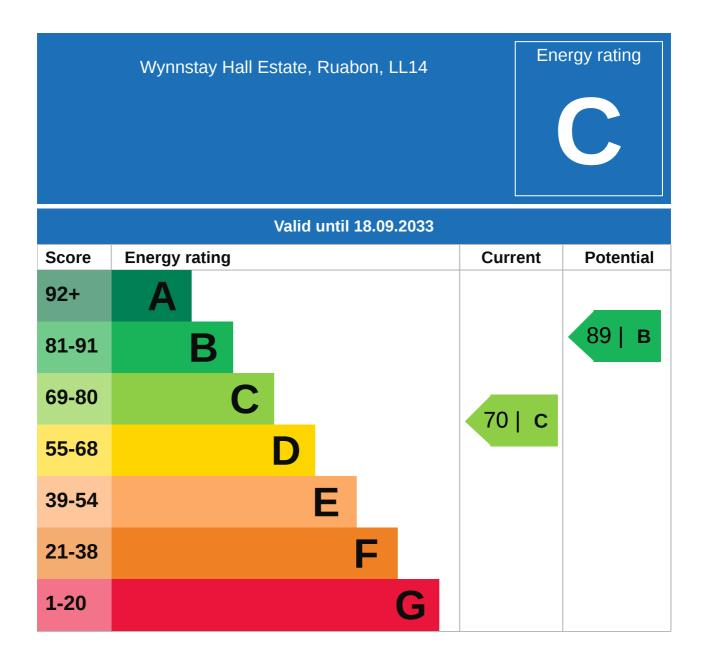
CYM34401

Start Date:03/05/2001End Date:04/05/2901Lease Term:900 years from 4 May 2001Term Remaining:877 years



Property EPC - Certificate







Property EPC - Additional Data



Additional EPC Data

| Property Type: | House |
|---------------------------------|-----------------------------------------------------------|
| Build Form: | Mid-Terrace |
| Transaction Type: | Marketed sale |
| Energy Tariff: | Single |
| Main Fuel: | Mains gas (not community) |
| Main Gas: | Yes |
| Flat Top Storey: | No |
| Top Storey: | 0 |
| Glazing Type: | Double glazing installed during or after 2002 |
| Previous Extension: | 0 |
| Open Fireplace: | 0 |
| Ventilation: | Natural |
| Walls: | Sandstone or limestone, as built, no insulation (assumed) |
| Walls Energy: | Poor |
| Roof: | Pitched, 150 mm loft insulation |
| Roof Energy: | Good |
| Main Heating: | Boiler and radiators, mains gas |
| Main Heating Controls: | Programmer, room thermostat and TRVs |
| Hot Water System: | From main system |
| Hot Water Energy Efficiency: | Good |
| Lighting: | Low energy lighting in all fixed outlets |
| Floors: | Solid, no insulation (assumed) |
| Total Floor Area: | 67 m ² |



Area **Schools**



| Fatil | 3 Rual 1 Plas:Madoc | |
|----------------------------------------------------|-----------------------------|------------------|
| Acrefai Garth Garth Trevor Wood Trevor | 6 Rhosymedre | Juning Hill A539 |
| Pontcysyllte | Cefn Mawr 8 Newbridge | |
| Pentrighshire | 2 A483 | |

| | | Nursery | Primary | Secondary | College | Private |
|---|----------------------------------------------------------------------------------------------------------|---------|---------|-----------|---------|---------|
| • | St Mary's Primary (Ruabon) School Ofsted Rating: Good Pupils:0 Distance:0.77 | | | | | |
| 2 | Ysgol Maesyllan Ofsted Rating: Not Rated Pupils:0 Distance:0.84 | | | | | |
| 3 | Ysgol Rhiwabon Ofsted Rating: Adequate Pupils:0 Distance:1.13 | | | | | |
| 4 | Rhosymedre Infants C.P. School Ofsted Rating: Not Rated Pupils:0 Distance:1.33 | | | | | |
| 5 | Rhosymedre Community Primary School Ofsted Rating: Good Pupils:0 Distance:1.33 | | | | | |
| 6 | Rhosymedre Junior C.P Ofsted Rating: Not Rated Pupils:0 Distance:1.33 | | | | | |
| Ø | Pentre Church in Wales Controlled Primary School Ofsted Rating: Good Pupils:0 Distance:1.7 | | | | | |
| 8 | Cefn Mawr Primary School Ofsted Rating: Adequate Pupils:0 Distance:1.89 | | | | | |



Area **Schools**



| | Rhosllaner-Eugog 13 14 Pen-y-cae | 2 Crabtree vien | Cross Lanes Bangor-on- B5426 Dee yton |
|------------|-------------------------------------------------------------------------------|--------------------|------------------------------------------------|
| | Ruabon Plas Madoc | A539 | A528 |
| Llangollen | Garth Trevor Rhosymedre Pontcysyllte 2 kewbridge Froncysyllte Pentre | | Erbistock Overton |

| | | Nursery | Primary | Secondary | College | Private |
|----|-------------------------------------------------------------------------------------------------------|---------|---------|-----------|---------|---------|
| 9 | Ysgol Min-Y-Ddol Ofsted Rating: Not Rated Pupils:0 Distance:1.92 | | | | | |
| 10 | Ysgol Acrefair Ofsted Rating: Good Pupils:0 Distance:2.04 | | | | | |
| | Penycae Infants School Ofsted Rating: Not Rated Pupils:0 Distance:2.07 | | | | | |
| 12 | Penycae Community Primary School Ofsted Rating: Good Pupils:0 Distance:2.07 | | | | | |
| 13 | Penycae Junior C.P. School Ofsted Rating: Not Rated Pupils:0 Distance:2.07 | | | | | |
| 14 | Ysgol Yr Hafod Ofsted Rating: Not Rated Pupils:0 Distance:2.2 | | | | | |
| 15 | Eyton CIW Voluntary Controlled Primary School Ofsted Rating: Good Pupils:0 Distance:2.3 | | | | | |
| 16 | Ysgol-Y-Wern Ofsted Rating: Not Rated Pupils:0 Distance:2.46 | | | | | |



Area Transport (National)





National Rail Stations

| Pin | Name | Distance |
|-----|---------------------------------|------------|
| | Ruabon Rail Station | 0.92 miles |
| 2 | Chirk Rail Station | 3.38 miles |
| 3 | Wrexham Central Rail Station | 4.96 miles |





Trunk Roads/Motorways

| Pin | Name | Distance |
|-----|---------|-------------|
| 1 | M53 J12 | 17.83 miles |
| 2 | M53 J11 | 19.78 miles |
| 3 | M56 J15 | 20.06 miles |
| 4 | M53 J10 | 20.73 miles |
| 5 | M53 J7 | 22.6 miles |

Airports/Helipads

| Pin | Name | Distance |
|-----|----------------------------------|-------------|
| | Liverpool John Lennon Airport | 25.99 miles |
| 2 | Manchester Airport | 41.12 miles |
| 3 | Manchester Airport Terminal 1 | 41.17 miles |
| 4 | Terminal One Access | 41.17 miles |



Area Transport (Local)





Bus Stops/Stations

| Pin | Name | Distance |
|-----|---------------------|------------|
| 1 | Albert Grove | 0.87 miles |
| 2 | Maes y Llan Lane | 0.89 miles |
| 3 | Wynnstay Arms Hotel | 0.85 miles |
| 4 | Kandy Lodge | 0.87 miles |
| 5 | Station Road | 0.84 miles |



Prescot 1 001 Warr igton West Kirby Ferry Halew id rough Rhyl Frodsham Ellesmere Neston Northwi St Asaph Flint Shotton Chester Mic Denbigh Buckley Ruthin Nantwich Wrexham \bigcirc Corwen Llangollen Whitchurch

Local Connections

| Pin | Name | Distance |
|-----|------------------------------------|------------|
| 1 | Llangollen (Llangollen Railway) | 5.92 miles |

Ferry Terminals

| Pin | Name | Distance |
|-----|-------------------------|-------------|
| 1 | Woodside Ferry Terminal | 28.93 miles |



Wingetts | Wrexham **About Us**





Wingetts | Wrexham

Wingetts Ltd is an independent locally owned Estate Agents and Auctioneers with town centre offices in both Wrexham and Llangollen that has been established for over 60 years specialising in a range of professional services.

Owned by RICS qualified Valuer and Director Leigh Hayward MRICS and Business Operations Director Emma Hayward and supported by our experienced team, we have an extensive local knowledge of the property market and pride ourselves on being able to offer an excellent standard of service.

Our diverse range of services include Sales of Residential and Commercial property, Letting and Management of Residential and Commercial property, Land disposals and Acquisitions together with our Antiques, Interiors and Collectables Auction Department.



Wingetts | Wrexham **Data Quality**

We are committed to comprehensive property data being made available upfront to make the home buying and selling process quicker, easier and cheaper. This is why we have partnered with Sprift, the UK's leading supplier of propertyspecific data.



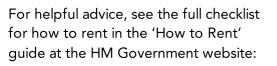
Contains public sector information licensed under the Open Government License v3.0

The information contained within this report is for general information purposes only and to act as a guide to the best way to market your property for the asking price.

Sprift Technologies Ltd aggregate this data from a wide variety of sources and while we endeavour to keep the information up to date and correct, we make no representations or warranties of any kind, express or implied, about the completeness, accuracy, reliability, of the information or related graphics contained within this report for any purpose.

Any reliance you place on such information is therefore strictly at your own risk. In no event will we be liable for any loss or damage including without limitation, indirect or consequential loss or damage, or any loss or damage whatsoever arising from loss of data or profits arising out of, or in connection with, the use of this report.

😻 UK Government













Valuation Office Agency



