



See More Online

KFT: Key Facts for Tenants

An Insight Into This Property & the Local Market Thursday 07th November 2024



PRINCES CLOSE, WREXHAM, LL11

Wingetts | Wrexham

01978 353553 annette@wingetts.co.uk www.wingetts.co.uk/





Property Overview





Property

Туре:	Semi-Detached	Tenure:	Freehold	
Bedrooms:	2			
Floor Area:	635 ft ² / 59 m ²			
Plot Area:	0.09 acres			
Year Built :	1996-2002			
Council Tax :	Band D			
Annual Estimate:	£2,014			
Title Number:	WA663461			

Local Area

Wrexham	
No	
No Risk	
Very Low	

Estimated Broadband Speeds (Standard - Superfast - Ultrafast)

mb/s

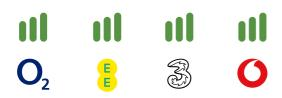






Mobile Coverage:

(based on calls indoors)



Satellite/Fibre TV Availability:







Property EPC - Certificate



	Princes Close, LL11	En	ergy rating
	Valid until 27.11.2029		
Score	Energy rating	Current	Potential
92+	Α		
81-91	B		88 B
69-80	С		
55-68	D	64 D	
39-54	E		
21-38	F		
1-20	G		



Property EPC - Additional Data



Additional EPC Data

Property Type:	House
Build Form:	Semi-Detached
Transaction Type:	Marketed sale
Energy Tariff:	Single
Main Fuel:	Mains gas (not community)
Main Gas:	Yes
Flat Top Storey:	No
Top Storey:	0
Glazing Type:	Double glazing installed during or after 2002
Previous Extension:	0
Open Fireplace:	0
Ventilation:	Natural
Walls:	Cavity wall, as built, insulated (assumed)
Walls Energy:	Good
Roof:	Pitched, insulated (assumed)
Roof Energy:	Good
Main Heating:	Boiler and radiators, mains gas
Main Heating Controls:	Programmer, TRVs and bypass
Hot Water System:	From main system
Hot Water Energy Efficiency:	Average
Lighting:	Low energy lighting in all fixed outlets
Floors:	Solid, limited insulation (assumed)
Total Floor Area:	59 m ²



Area **Schools**



Pen-Rhos 280 m 280 m 280 m 280 m 280 m 290 m 200	Bradley Bradley Hill 70 m Gresford 6 Bradley Hill 70 m Bradley Hill 70 m Bradley
Brynteg	Rhos Little Acton Borras Park
Southsea Talwm.Road New Broughton	Stansty, A534 Moldis 2 6 Rhosnesni
	MoldRood Rhosddu Maesydre

		Nursery	Primary	Secondary	College	Private
•	Wat's Dyke C.P. School Ofsted Rating: Good Pupils:0 Distance:0.2		\checkmark			
2	Ysgol Plas Coch Ofsted Rating: Good Pupils:0 Distance:0.5					
3	Acton Park Infants School Ofsted Rating: Not Rated Pupils:0 Distance:0.57					
4	Acton Park Junior School Ofsted Rating: Adequate Pupils:0 Distance:0.57		 Image: A start of the start of			
5	Acton Primary Ofsted Rating: Not Rated Pupils:0 Distance:0.57					
6	Rhosddu Primary School Ofsted Rating: Good Pupils:0 Distance:0.66					
Ø	Gwersyllt Junior C.P. School Ofsted Rating: Not Rated Pupils:0 Distance:0.86					
8	Gwersyllt Community Primary School Ofsted Rating: Good Pupils:0 Distance:0.86					



Area **Schools**



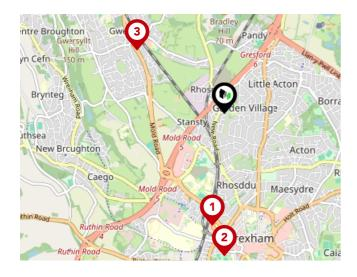
Rhos Dm	Bradley Gresford Bradley Hill 70.m Pandy Gresford Gresford Gresford Gresford Gresford Gresford Gresford Company Little Acton
Tanyfron	Stansty - 14 A534
a hand	Mold Rood Acton 14 A534
Record Assaultin Roag	S Children C

		Nursery	Primary	Secondary	College	Private
?	Ysgol Y Gaer Ofsted Rating: Not Rated Pupils:0 Distance:0.89					
10	The Groves High School Ofsted Rating: Not Rated Pupils:0 Distance:0.94			\checkmark		
(1)	Alexandra C.P. School Ofsted Rating: Good Pupils:0 Distance:1.1					
12	Bryn Golau Infants School Ofsted Rating: Not Rated Pupils:0 Distance:1.19					
13	Ysgol Heulfan Ofsted Rating: Excellent Pupils:0 Distance:1.19					
14	Borras Park Community Primary School Ofsted Rating: Good Pupils:0 Distance:1.2					
15	Ysgol Bro Alun Ofsted Rating: Not Rated Pupils:0 Distance:1.21					
16	St David's High School Ofsted Rating: Not Rated Pupils:0 Distance:1.25			V		



Area Transport (National)





National Rail Stations

Pin	Name	Distance
1	Wrexham General Rail Station	1.01 miles
2	Wrexham Central Rail Station	1.27 miles
3	Gwersyllt Rail Station	0.96 miles





Trunk Roads/Motorways

Pin	Name	Distance
1	M53 J12	11.85 miles
2	M53 J11	13.66 miles
3	M56 J15	13.94 miles
4	M53 J10	14.58 miles
5	M53 J7	16.39 miles

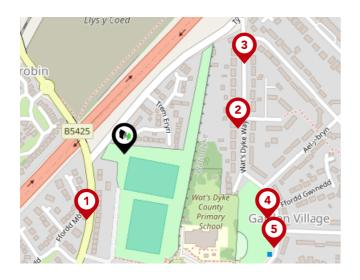
Airports/Helipads

Pin	Name	Distance
	Speke	19.81 miles
2	Highfield	49.38 miles
3	Manchester Airport	36.45 miles
4	Penrhyn	65.01 miles



Area Transport (Local)





Bus Stops/Stations

Pin	Name	Distance
	Moriah Chapel	0.08 miles
2	Stabler Crescent	0.13 miles
3	Bottom of Wat's Dyke Way	0.17 miles
4	Ffordd Gwynedd	0.18 miles
5	Kenyon Avenue	0.2 miles



Makerfield Earlestown Boot Presco 1 00 Warrington West Kirby Ferry Halewood Bromborough Rhyl Frodsham Ellesmere Neston St Asaph Northwic Flint Shotton Midd Denbigh Cheste Buckley Ruthin Wrenam Nantwich

Local Connections

Pin	Name	Distance
1	Llangollen (Llangollen Railway)	9.64 miles

Ferry Terminals

Pin	Name	Distance
1	Woodside Ferry Terminal	22.85 miles



Wingetts | Wrexham **About Us**





Wingetts | Wrexham

Wingetts Ltd is an independent locally owned Estate Agents and Auctioneers with town centre offices in both Wrexham and Llangollen that has been established for over 60 years specialising in a range of professional services.

Owned by RICS qualified Valuer and Director Leigh Hayward MRICS and Business Operations Director Emma Hayward and supported by our experienced team, we have an extensive local knowledge of the property market and pride ourselves on being able to offer an excellent standard of service.

Our diverse range of services include Sales of Residential and Commercial property, Letting and Management of Residential and Commercial property, Land disposals and Acquisitions together with our Antiques, Interiors and Collectables Auction Department.



Wingetts | Wrexham **Data Quality**

We are committed to comprehensive property data being made available upfront to make the home buying and selling process quicker, easier and cheaper. This is why we have partnered with Sprift, the UK's leading supplier of propertyspecific data.



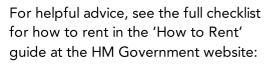
Contains public sector information licensed under the Open Government License v3.0

The information contained within this report is for general information purposes only and to act as a guide to the best way to market your property for the asking price.

Sprift Technologies Ltd aggregate this data from a wide variety of sources and while we endeavour to keep the information up to date and correct, we make no representations or warranties of any kind, express or implied, about the completeness, accuracy, reliability, of the information or related graphics contained within this report for any purpose.

Any reliance you place on such information is therefore strictly at your own risk. In no event will we be liable for any loss or damage including without limitation, indirect or consequential loss or damage, or any loss or damage whatsoever arising from loss of data or profits arising out of, or in connection with, the use of this report.

😻 UK Government













Valuation Office Agency



