



SOUTHLANDS NURSERY HARE LANE | BLINDLEY HEATH | SURREY | RH7 6JB OFFERS IN THE REGION OF £2,250,000



## SOUTHLANDS NURSERY, HARE LANE, BLINDLEY HEATH, SURREY RH7 6JB

Former Nursery with planning permission for 7 exclusive detached homes in a private rural location each with garages and set within a mature accessible site in an area of Green Belt.

M25 JUNCTION 6 6.3 MILES | GODSTONE MAINLINE RAILWAY STATION 3.5 MILES | GATWICK INTERNATIONAL AIRPORT 11.8 MILES





#### PLANNING

Planning permission was granted by Tandridge District Council on 9<sup>th</sup> February 2017, (Reference TA/2016/1684) for "Demolition of existing horticultural glasshouses and 3 residential dwellings. A Certificate of Lawfulness (Reference TA/2023/743 was granted confirming a material operation has occurred and application reference TA/2016/1684 for the Erection of 7 detached dwellings and garages" has lawfully commenced.

CIL - Enquiries should be made to Tandridge District Council to obtain the CIL position.

## LOCATION

Southlands Nursery is located off Hare Lane, less than a mile from the A22. The nearby village of Lingfield has an historic high street lined with shops, cafes, and restaurants. The surrounding countryside offers opportunities for outdoor activities and exploration. There are several nature reserves and parks nearby, such as Lingfield Nature Reserve and Godstone Vineyard, where visitors can enjoy walks, picnics, and the wildlife. For racing and golf enthusiasts these are both available at nearby Lingfield Park.

There are a number of well-regarded state and private schools in the immediate area.





#### TRANSPORT

Godstone Station is the nearest station at 1.8 miles with services to Tonbridge and Redhill as well as some direct services to London Victoria. (66 mins).

The A22 that runs through the village provides an easy link South to the Open Spaces of the Ashdown Forest, as well as the A264/M23 and Gatwick Airport and Junction 6 of the M25 at South Godstone.

## DESCRIPTION

The Property of Southlands Nurseries is situated in Hare Lane in the Blindley Heath near Lingfield, located in the Tandridge district of Surrey. Located within the green belt, generally rectangular in shape and measuring approximately 4.93 acres (1.99 hectares), the property has historically been used as a commercial farm that served as a nursery for a variety of plants and flowers. The site is no longer in commercial use. Although now generally overgrown, large sections of the greenhouse glass and supporting structures remain intact. A lake is located at the rear of the site. In addition to the existing commercial structures and buildings, there are three residential dwellings (Certificate of Lawfulness for an existing use Reference TA/2012/492 and TA/2015/740), all of which are set for demolition to allow for the future residential redevelopment of the site.

The existing buildings on site measure approximately 11,141 m<sup>2</sup> and the proposed development footprint measures approximately 1,250 m<sup>2</sup>. Total GIA 2,115 m<sup>2</sup>.

## NOTES

The Site is made up of three separate Land Registry Titles SY557068 – measuring 0.32 acres (0.13 hectares) SY273287 – measuring 3.61 acres (1.46 hectares) SY478724 – measuring 0.96 acres (0.39 hectares)

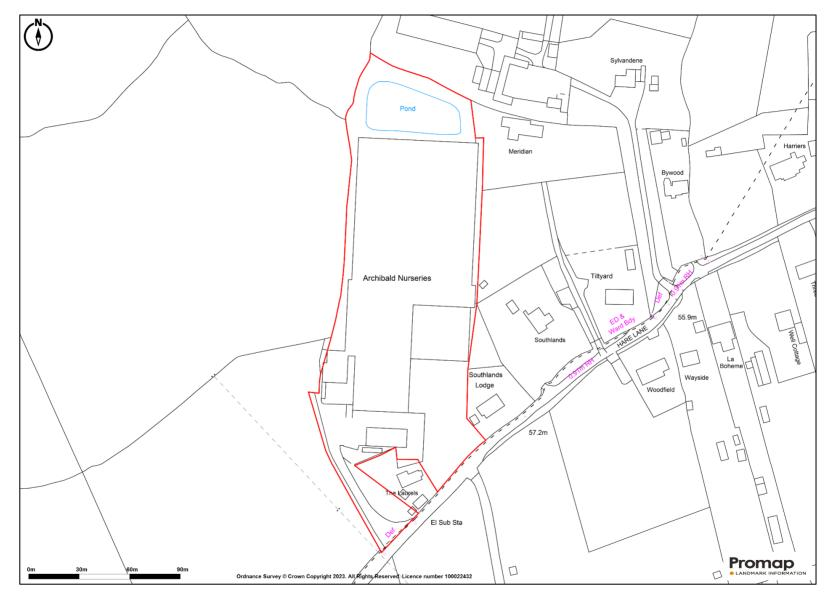
## GENERAL

**Tenure:** Freehold **Services:** Mains electricity, water and private drainage. **Local authority:** Tandridge District Council


# VIEWING

Strictly by appointment with the agents. Paddock Office: 01892 832325 option 3. Tim Duncan <u>tim.duncan@lambertandfoster.co.uk</u> Antonia Mattinson antonia.mattinson@lambertandfoster.co.uk






For illustrative purposes only



Agents Note: The drawings in our brochure are by kind permission of the architect, Andrew Younger.

IMPORTANT NOTICE: Lambert & Foster themselves and the vendors and/or lessors of this property whose agents they are, give notice that: The particulars are set out as a general outline only for guidance and do not constitute part of an offer or contract. All descriptions, dimensions, references to condition and necessary permissions for the use and occupation and other details are given in good faith and are believed to be correct but any intending purchasers/lessees should not rely on them as statements or presentations of fact but satisfy themselves by inspection or otherwise as to the correctness of each of them. If there are any points which are of particular importance to you, please contact the office and we will be pleased to check the information, particularly if you are travelling some distance to view the property. In accordance with the Consumer Protection from Unfair Trading Regulations 2008 (CPR), we must advise that we have not tested any of the main services, various electrical or gas appliances and fixtures which may be referred to in these sales particulars. Any prospective purchasers are strongly advised to satisfy themselves that such are in working Order. No person in the dentification to make or give any authority to make or give any representations or warranty whatever in relation to this property. In accordance with Money Laundering Regulations, we are now required to obtain proof of identification for all purchasers. Lambert & Foster employs the services of Smartes how and address of purchaser.







#### OFFICES LOCATED AT:

PADDOCK WOOD, KENT Tel. 01892 832 325 77 Commercial Road, Paddock Wood, Kent TN12 6DS

CRANBROOK, KENT Tel. 01580 712 888 Weald Office, 39 High St, Cranbrook, Kent **TN17 3DN** 

#### HYTHE, KENT Tel. 01303 814 444 Hillhurst Farm, Stone St, Westenhanger, Hythe, Kent CT21 4HU

WADHURST, SUSSEX Tel. 01435 873 999 Helix House, High Street, Wadhurst, East Sussex TN5 6AA