



See More Online

KFB: Key Facts For Buyers

A Guide to This Property & the Local Area

Thursday 07th March 2024



ROSEWAY, RUGELEY, WS15

C residential

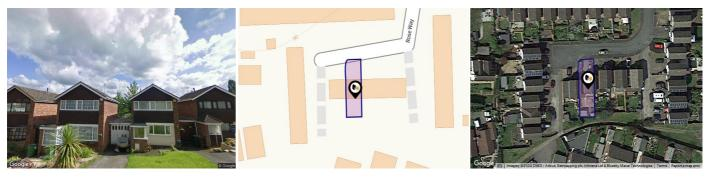
Globe House Upper Brook Street Rugeley WS15 2DN 01889 583377
james@cresidential.co.uk
www.cresidential.co.uk





Property **Overview**





Property

Detached Type:

Bedrooms: 3

Floor Area: $753 \text{ ft}^2 / 70 \text{ m}^2$

Plot Area: 0.05 acres Year Built: 1967-1975 **Council Tax:** Band C **Annual Estimate:** £1,767 **Title Number:** SF171311

UPRN: 100031645951

£224 Last Sold £/ft²:

Tenure: Freehold

Local Area

Staffordshire **Local Authority:**

Conservation Area:

Flood Risk:

• Rivers & Seas

Surface Water

No

Very Low

Very Low

Estimated Broadband Speeds

(Standard - Superfast - Ultrafast)

13

36

1000

mb/s

mb/s

mb/s





Satellite/Fibre TV Availability:



Mobile Coverage:

(based on calls indoors)



































	Roseway, WS15	End	ergy rating
	Valid until 28.03.2028		
Score	Energy rating	Current	Potential
92+	A		
81-91	В		85 B
69-80	C		
55-68	D	66 D	
39-54	E		
21-38	F		
1-20	G		

Property **EPC - Additional Data**



Additional EPC Data

Property Type: House

Detached **Build Form:**

Transaction Type: Marketed sale

Energy Tariff: Single

Main Fuel: Mains gas (not community)

Main Gas: Yes

Flat Top Storey: No

Top Storey:

Glazing Type: Double glazing, unknown install date

Previous Extension:

Open Fireplace: 0

Ventilation: Natural

Walls: Timber frame, as built, partial insulation (assumed)

Walls Energy: Average

Pitched, 200 mm loft insulation Roof:

Roof Energy: Good

Main Heating: Boiler and radiators, mains gas

Main Heating

Programmer, room thermostat and TRVs **Controls:**

Hot Water System: From main system

Hot Water Energy

Efficiency:

Good

Low energy lighting in 57% of fixed outlets Lighting:

Floors: Solid, no insulation (assumed)

Total Floor Area: 70 m^2

Area **Schools**





		Nursery	Primary	Secondary	College	Private
1	Etching Hill CofE Primary Academy Ofsted Rating: Good Pupils: 376 Distance:0.23		\checkmark			
2	Forest Hills Primary School Ofsted Rating: Inadequate Pupils:0 Distance:0.26		lacksquare			
3	The John Bamford Primary School Ofsted Rating: Good Pupils: 312 Distance:0.27		$\overline{\hspace{0.1cm}}$			
4	Chancel Primary School Ofsted Rating: Good Pupils: 216 Distance:0.65		\checkmark			
5	The Hart School Ofsted Rating: Good Pupils: 1179 Distance: 0.84			✓		
6	Churchfield CofE Primary Academy Ofsted Rating: Requires Improvement Pupils: 150 Distance:1.03		\checkmark			
7	St Joseph's Catholic Primary School Ofsted Rating: Good Pupils: 202 Distance:1.35		\checkmark			
8	The St. Mary's CofE Primary School Ofsted Rating: Good Pupils: 78 Distance:1.45		\checkmark			

Area **Schools**



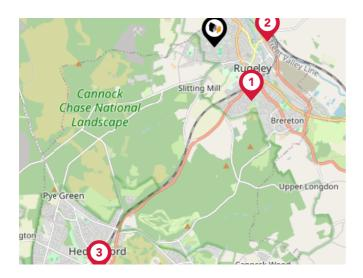


		Nursery	Primary	Secondary	College	Private
9	Chase View Community Primary School Ofsted Rating: Good Pupils: 199 Distance:1.52		V			
10	Redbrook Hayes Community Primary School Ofsted Rating: Good Pupils: 200 Distance:1.77		\checkmark			
(1)	Colwich CofE Primary School Ofsted Rating: Outstanding Pupils: 171 Distance:1.99		\checkmark			
12	Hob Hill CE/Methodist (VC) Primary School Ofsted Rating: Good Pupils: 249 Distance: 2.26		\checkmark			
13	Anson CofE Primary School Ofsted Rating: Outstanding Pupils: 105 Distance: 3.12		\checkmark			
14	St John's Catholic Primary School Ofsted Rating: Requires Improvement Pupils: 61 Distance: 3.16		\checkmark			
(15)	Henry Chadwick Primary School Ofsted Rating: Good Pupils: 100 Distance: 3.17		\checkmark			
16	The Croft Primary School Ofsted Rating: Good Pupils: 198 Distance:3.27		\checkmark			

Area

Transport (National)





National Rail Stations

Pin	Name	Distance
•	Rugeley Town Rail Station	1.16 miles
2	Rugeley Trent Valley Rail Station	0.95 miles
3	Hednesford Rail Station	4.52 miles



Trunk Roads/Motorways

Pin	Name	Distance
1	M6 TOLL T6	7.38 miles
2	M6 TOLL T7	7.15 miles
3	M6 TOLL T8	8.4 miles
4	M6 J13	6.51 miles
5	M6 J11	8.94 miles



Airports/Helipads

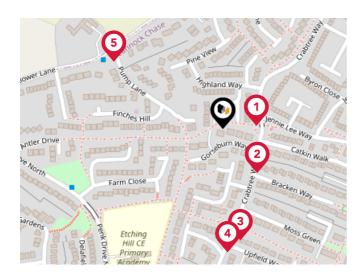
Pin	Name	Distance
1	Birmingham International Airport	23.7 miles
2	Coventry Airport	34.21 miles
3	East Midlands Airport	26.36 miles
4	Manchester Airport	43.11 miles



Area

Transport (Local)





Bus Stops/Stations

Pin	Name	Distance
1	Jennie Lee Way	0.04 miles
2	Jennie Lee Way	0.06 miles
3	Upfield Way	0.13 miles
4	Upfield Way	0.14 miles
5	Pump Lane	0.14 miles



Local Connections

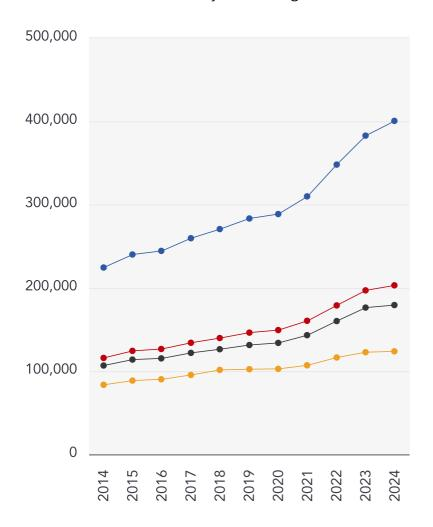
Pin	Name	Distance
1	The Crescent (Midland Metro Stop)	14.87 miles
2	Priestfield (Midland Metro Stop)	14.9 miles
3	The Royal (Midland Metro Stop)	14.67 miles



Market **House Price Statistics**



10 Year History of Average House Prices by Property Type in WS15





C residential **About Us**





C residential

The team at C residential Sales pride ourselves on our commitment for excellent customer service. We continually enter the national awards for the Estate Agents of the Year to ensure we stay ahead of our game. Most of our staff live in the area so they know what makes their neighbourhood and town special. Deep local knowledge also makes for accurate valuations – to take the nuances of a particular neighbourhood or street into account that go beyond simple square footage. This kind of local know-how means realistic valuations and more importantly – "successful sales"

C residential **Testimonials**



Testimonial 1



C Residential responded very quickly to our request for a quote to sell our property. The price was exactly what we had hoped, but the main deciding factor was the Staff. We could not have wished for a better agent to sell the property - the communication and friendly professionalism was exemplary.

They also managed to get us full asking price in a very short time and it is easy to see why they are such a popular Estate Agent. I would recommend them.

Testimonial 2



An excellent estate agent and all the team are first class in every respect

Testimonial 3



Exceptional service once again Thanks to Angie and her team

Testimonial 4



Awesome work from Angi and the team on this purchase too cant thank them enough.!!



/cresidential



/c_residential



/c_residential

C residential **Data Quality**

We are committed to comprehensive property data being made available upfront to make the home buying and selling process quicker, easier and cheaper. This is why we have partnered with Sprift, the UK's leading supplier of property-specific data.



Contains public sector information licensed under the Open Government License v3.0

The information contained within this report is for general information purposes only and to act as a guide to the best way to market your property for the asking price.

Sprift Technologies Ltd aggregate this data from a wide variety of sources and while we endeavour to keep the information up to date and correct, we make no representations or warranties of any kind, express or implied, about the completeness, accuracy, reliability, of the information or related graphics contained within this report for any purpose.

Any reliance you place on such information is therefore strictly at your own risk. In no event will we be liable for any loss or damage including without limitation, indirect or consequential loss or damage, or any loss or damage whatsoever arising from loss of data or profits arising out of, or in connection with, the use of this report.



C residential

Globe House Upper Brook Street Rugeley
WS15 2DN
01889 583377
james@cresidential.co.uk

www.cresidential.co.uk





















