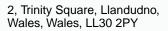
Material Property Information

Greenbank, Bryn-sannan, Holywell, Brynford, UK, CH8 8AX


MARKETED BY

Fine & Country North Wales





Tel: -





Flintshire

Part A Material Information

Property Information

Greenbank **Asking Price Address Line 1** Bryn-Sannan Address Line 2 **Price Type** Address Line 3 Brynford **Council Tax Band** Town/City Flintshire Council tax annual charge

Local authority

Postcode CH8 8AX

UPRN 10013710893

Tenure Information

Tenure

Freehold

General Notes





Part B Material Information

Physical characteristics of property

Property Type Flats/Maisonettes

Bedrooms 6
Bathrooms Outdoor space -

Floor area 166 square metres

Roof description Windows description Glazed area Glazed type Walls description -

Is the property built in a standard form of construction?

Utilities

Mains Electricity Solar Panels Does the property have any other sources of electricity? Mains Gas Heating Supply Heating description What other heating features does the property have? Mains water supply Hot water description Mains sewerage Additional information -

Broadband Type / Speeds

Broadband type

Parking

Parking arrangements

General Notes

_





Part C Material Information

Additional Property Information

Floors / Stories - Flood risk

Year built - Conservation area Not known

Building Safety

Are there any known defects/hazards?

-

Restrictions and rights

Is the property listed?

-

Are you aware of any local planning?

-

Are there restrictive covenants?

-

Does the property have any communal areas?

-

Are there any easements or wayleaves?

_

Is there a public right of way?

-

Is there restriction on permitted development?

-

Are there tree preservation orders?

-

Flood and Coastal Erosion Risk

Is the property at risk of flooding?

-

Has any part of the property ever been flooded?

-

Is the property at risk of coastal erosion?

-





Coalfield or Mining Area

Is the property impacted by coal mining?

_

Is the property impacted by types of mining other than coal?

-

Accessibility

Are there any adaptations or features that provide easier access to or within the property?

-

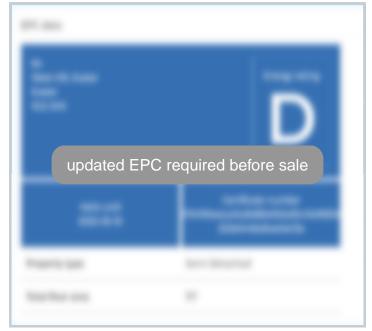
Is there disabled parking?


-





Energy Performance Certificates





Additional EPC Data	
Extension -	Main heating -
Flat story -	Main gas -
Flat top story -	Habitable rooms -
Floor height -	Heated rooms -
Floor level -	Roof -
Glazed area -	Wall -
Glazed type -	Wind turbine -
Hot water -	Window -
Main fuel -	

General Notes

_





Local area information - Nearby schools

Brynford Cp

School type Nursery / Primary

Office for Standards in Education Other

Distance 0.3 miles

St Winefrides

School type Nursery / Primary

Office for Standards in Education Other

Distance 1.1 miles

Ysgol Gwenffrwd

School type Nursery / Primary

Office for Standards in Education Other

Distance 1.1 miles

Ysgol Maes Y Felin

School type Nursery / Primary

Office for Standards in Education Other

Distance 1.2 miles

Ysgol Bro Carmel

School type Nursery / Primary

Office for Standards in Education Other

Distance 1.8 miles



Ysgol Treffynnon

School type Secondary

Office for Standards in Education Other

Distance 1.2 miles

Options Kinsale

School type Independent

Office for Standards in Education Other

Distance 2.8 miles



Local area information - Nearby transport

Bus stop/station

Name Brynford Crossroads South, A5119

Distance 0.3 miles

Longitude -3.2331

Latitude 53.2613

Name Brynford Crossroads North, B5121

Distance 0.3 miles

Longitude -3.2328

Latitude 53.2619

National rail station

Name Flint Rail Station

Distance 3.9 miles

Longitude -3.1326

Latitude 53.2497



Planning Applications

On-site Planning Applications

No planning application found

It appears there are no records of planning applications for this property.





Nearby Planning Applications

No planning application found

It appears there are no records of planning applications for this property.

