



See More Online

KFB: Key Facts For Buyers

A Guide to This Property & the Local Area

Tuesday 12th November 2024



ARDEN GATE, BALBY, DONCASTER, DN4

OIRO : £220,000

Elite Property

Elite Property 9 Hall Gate Doncaster DN1 3LU 01302981149 chris@elitepg.co.uk elitepg.co.uk



Property **Overview**





Property

| Туре: | Detached | OIRO: | £220,000 |
|------------------|--|---------|----------|
| Bedrooms: | 3 | Tenure: | Freehold |
| Floor Area: | 1,173 ft ² / 109 m ² | | |
| Plot Area: | 0.05 acres | | |
| Year Built : | 1983-1990 | | |
| Council Tax : | Band B | | |
| Annual Estimate: | £1,574 | | |
| Title Number: | SYK106059 | | |

Local Area

| Local Authority: | Doncaster | Estimated Broadband Speeds | | |
|---------------------------------------|-----------|------------------------------------|------|------|
| Conservation Area: | No | (Standard - Superfast - Ultrafast) | | |
| Flood Risk: | | _ | | |
| Rivers & Seas | No Risk | 6 | 77 | 1000 |
| • Surface Water | High | mb/s | mb/s | mb/s |
| | | | | |

Mobile Coverage: (based on calls indoors)



Satellite/Fibre TV Availability:







Gallery Photos






















Gallery Photos





















Gallery Photos











ARDEN GATE, BALBY, DONCASTER, DN4





Property EPC - Certificate



| | Arden Gate, DN4 | Ene | ergy rating |
|-------|------------------------|---------|-------------|
| | Valid until 13.08.2030 | | |
| Score | Energy rating | Current | Potential |
| 92+ | Α | | |
| 81-91 | B | | |
| 69-80 | С | | 79 C |
| 55-68 | D | 66 D | |
| 39-54 | E | | |
| 21-38 | F | | |
| 1-20 | G | | |



Property EPC - Additional Data



Additional EPC Data

| Property Type: | House |
|---------------------------------|--|
| Build Form: | Detached |
| Transaction Type: | Marketed sale |
| Energy Tariff: | Single |
| Main Fuel: | Mains gas (not community) |
| Main Gas: | Yes |
| Flat Top Storey: | No |
| Top Storey: | 0 |
| Glazing Type: | Double glazing, unknown install date |
| Previous Extension: | 1 |
| Open Fireplace: | 0 |
| Ventilation: | Natural |
| Walls: | Cavity wall, as built, insulated (assumed) |
| Walls Energy: | Good |
| Roof: | Pitched, 300 mm loft insulation |
| Roof Energy: | Very Good |
| Main Heating: | Boiler and radiators, mains gas |
| Main Heating Controls: | Programmer, room thermostat and TRVs |
| Hot Water System: | From main system |
| Hot Water Energy Efficiency: | Good |
| Lighting: | Low energy lighting in all fixed outlets |
| Floors: | Suspended, no insulation (assumed) |
| Total Floor Area: | 88 m ² |



Area **Schools**



| btbrough b Nature eserve Pentsone and Ophcaster Une Best Quarry B6376 | orth, Interchange 36 0 0 0 0 0 0 0 0 0 0 0 0 0 | apad | Acc | dields |
|---|--|----------------------|-----|--------|
| SHERMAR ROAD | A1(M) | Alverley Alverley | | |

| | | Nursery | Primary | Secondary | College | Private |
|---|--|---------|---------|-----------|---------|---------|
| • | More Than Ed Independent School Ofsted Rating: Not Rated Pupils: 23 Distance:0.57 | | | | | |
| 2 | Maple Medical PRU Ofsted Rating: Good Pupils: 27 Distance:0.76 | | | | | |
| 3 | Carr Lodge Academy Ofsted Rating: Good Pupils: 462 Distance:0.82 | | | | | |
| 4 | Woodfield Primary School Ofsted Rating: Good Pupils: 383 Distance:0.87 | | | | | |
| 5 | Astrea Academy Woodfields Ofsted Rating: Serious Weaknesses Pupils: 746 Distance:0.92 | | | | | |
| 6 | Waverley Academy Ofsted Rating: Good Pupils: 200 Distance:0.93 | | | | | |
| Ø | Sycamore Hall Preparatory School Ofsted Rating: Inadequate Pupils: 16 Distance:0.97 | | | | | |
| 8 | Warmsworth Primary School Ofsted Rating: Outstanding Pupils: 460 Distance:1.3 | | | | | |



Area Schools



| ton upon Dearne Adwick Upon Dearne | High Melton | Sprotbrough | 12 13 5 | Belle Vue Lakeside | Old Cantley Cantley Branton | 1 |
|---|-------------|------------------------|-----------------|-----------------------------------|--------------------------------|------|
| Mexborough | Cadeby | 36 Warmsworth 36 | Alegy | Bessac Potteris Carr.Nature | arr Bessacarr Grange | Aucł |
| Old Denaby | Conisbrough | N 10 lington | 35 Loversall | Reserve | A618 | 82 |
| Kilnhurst Hooton Roberts | Clifton | d Edlington | 2 35 Wac 14 | New | w Rossington | |

| | | Nursery | Primary | Secondary | College | Private |
|----|--|---------|---------|-----------|---------|---------|
| 9 | Edlington Victoria Academy Ofsted Rating: Good Pupils: 295 Distance:1.43 | | | | | |
| 10 | St Mary's Catholic Primary School, Edlington Ofsted Rating: Good Pupils: 195 Distance:1.57 | | | | | |
| 1 | Sir Thomas Wharton Academy Ofsted Rating: Good Pupils: 1101 Distance:1.64 | | | | | |
| 12 | Hexthorpe Primary School Ofsted Rating: Good Pupils: 440 Distance: 1.65 | | | | | |
| 13 | Balby Central Primary Academy Ofsted Rating: Good Pupils: 469 Distance: 1.68 | | | | | |
| • | Wadworth Primary School Ofsted Rating: Requires improvement Pupils: 135 Distance:1.82 | | | | | |
| 15 | St Francis Xavier Catholic Primary School Ofsted Rating: Good Pupils: 239 Distance:1.83 | | | | | |
| 16 | Hill Top Academy Ofsted Rating: Outstanding Pupils: 379 Distance:1.85 | | | | | |



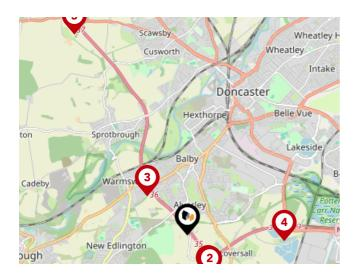
Area Transport (National)





National Rail Stations

| Pin | Name | Distance |
|-----|-----------------------------------|------------|
| | Doncaster Rail Station | 2.34 miles |
| 2 | Bentley (S Yorks) Rail Station | 3.76 miles |
| 3 | Conisbrough Rail Station | 3.16 miles |



Trunk Roads/Motorways

| Pin | Name | Distance |
|-----|-----------|------------|
| 1 | A1(M) J35 | 0.81 miles |
| 2 | M18 J2 | 0.83 miles |
| 3 | A1(M) J36 | 0.99 miles |
| 4 | M18 J3 | 1.72 miles |
| 5 | A1(M) J37 | 4.06 miles |



Airports/Helipads

| Pin | Name | Distance |
|-----|------------------------|-------------|
| | Finningley | 6.06 miles |
| 2 | Leeds Bradford Airport | 33.32 miles |
| 3 | East Mids Airport | 46.46 miles |
| 4 | Humberside Airport | 33.86 miles |



Area Transport (Local)





Bus Stops/Stations

| Pin | Name | Distance |
|-----|-------------------------------------|------------|
| • | Springwell Lane/Hanbury Close | 0.12 miles |
| 2 | Alverley Lane/Springwell Lane | 0.11 miles |
| 3 | Springwell Lane/Melford Drive | 0.19 miles |
| 4 | Broomhouse Lane/Galsworthy Close | 0.3 miles |
| 5 | The Broadway/Broomhouse Lane | 0.31 miles |



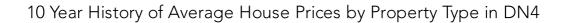
Local Connections

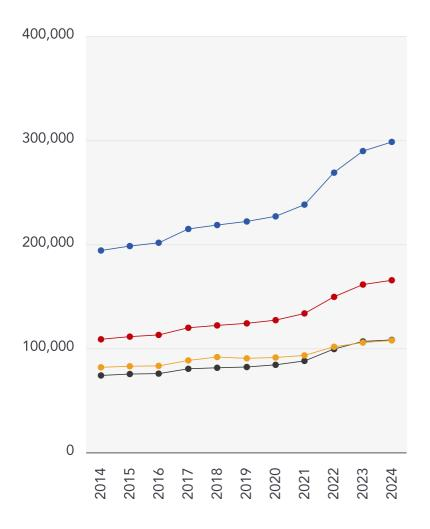
| Pin | Name | Distance |
|-----|---|------------|
| • | Parkgate (South Yorkshire Supertram) | 8.33 miles |
| 2 | Parkgate Platform to Sheffield | 8.33 miles |
| 3 | Rotherham Platform Both Directions | 9.27 miles |



Market House Price Statistics







Detached

+53.77%

Semi-Detached

+52.17%

Flat

+31.56%

Terraced

+46.16%



Agent Disclaimer



Important - Please Read

These particulars do not constitute any part of an offer or contract. All statements in these details are made without liability on the part of Elite Property or the seller.

They should not be relied upon as a statement or representation of fact and, although believed to be correct, are not guaranteed and form no part of an offer or contract. Any intending buyers must satisfy themselves as to their correctness.

Please note that all appliances and heating systems are not tested by Elite Property and therefore no warranties can be given as to their good working order.



Elite Property Data Quality

We are committed to comprehensive property data being made available upfront to make the home buying and selling process quicker, easier and cheaper. This is why we have partnered with Sprift, the UK's leading supplier of propertyspecific data.



Contains public sector information licensed under the Open Government License v3.0

The information contained within this report is for general information purposes only and to act as a guide to the best way to market your property for the asking price.

Sprift Technologies Ltd aggregate this data from a wide variety of sources and while we endeavour to keep the information up to date and correct, we make no representations or warranties of any kind, express or implied, about the completeness, accuracy, reliability, of the information or related graphics contained within this report for any purpose.

Any reliance you place on such information is therefore strictly at your own risk. In no event will we be liable for any loss or damage including without limitation, indirect or consequential loss or damage, or any loss or damage whatsoever arising from loss of data or profits arising out of, or in connection with, the use of this report.



Elite Property

Elite Property 9 Hall Gate Doncaster DN1 3LU 01302981149 chris@elitepg.co.uk elitepg.co.uk















Office for National Statistics





Valuation Office Agency

