



See More Online

KFB: Key Facts For Buyers

A Guide to This Property & the Local Area

Wednesday 02nd April 2025



HOTHERSALL LANE, HOTHERSALL, PRESTON, PR3

Pendle Hill Properties

154 Whalley Road Read BB12 7PN 01282 772048 andrew@pendlehillproperties.co.uk www.pendlehillproperties.co.uk





Property **Overview**









Property

Semi-Detached Type:

Bedrooms:

Floor Area: 1,729 ft² / 160 m²

0.12 acres Plot Area: Year Built: 1830's **Council Tax:** Band C **Annual Estimate:** £2,044 **Title Number:** LA968685

Freehold Tenure:

Local Area

Local Authority:

Conservation Area:

Flood Risk:

• Rivers & Seas

Surface Water

Lancashire

No

Very low

Very low

Estimated Broadband Speeds

(Standard - Superfast - Ultrafast)

22

1800

mb/s

mb/s





Mobile Coverage:

(based on calls indoors)













Satellite/Fibre TV Availability:







































Gallery **Photos**





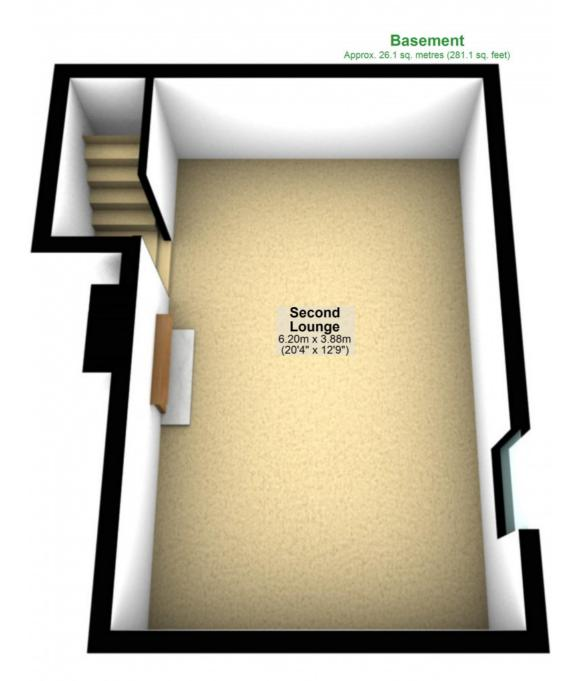


HOTHERSALL LANE, HOTHERSALL, PRESTON, PR3

Cround Floor Approx. 67.3 sq. metres (723.9 sq. feet) Kitchen/Dining Room 6.20m x 4.43m (20'4" x 14'6") Hall 6.20m x 1.83m (20'4" x 6')



HOTHERSALL LANE, HOTHERSALL, PRESTON, PR3



Total area: approx. 160.6 sq. metres (1729.0 sq. feet)





HOTHERSALL LANE, HOTHERSALL, PRESTON, PR3

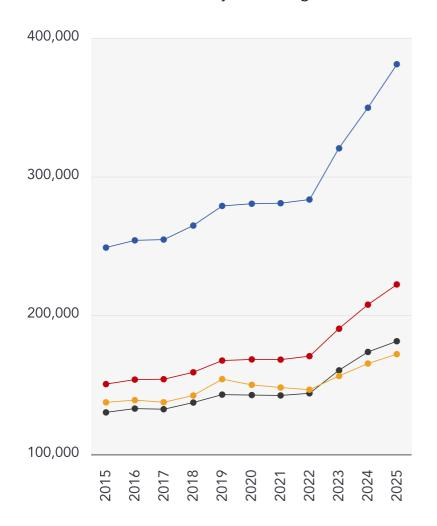
First Floor Approx. 67.3 sq. metres (723.9 sq. feet) Walk-in Wardrobe En-suite **Bedroom 2** Bathroom 3.07m x 4.43m (10'1" x 14'6") 2.91m x 1.57m (9'6" x 5'2") 2.91m x 2.78m (9'6" x 9'2") Landing 6.20m x 1.82m (20'4" x 6') Jack Master and **Bedroom 3 Bedroom** Jill 3.04m x 2.95m (9'11" x 9'8") 3.19m x 4.45m (10'6" x 14'7") **En-suite**

Market

House Price Statistics



10 Year History of Average House Prices by Property Type in PR3





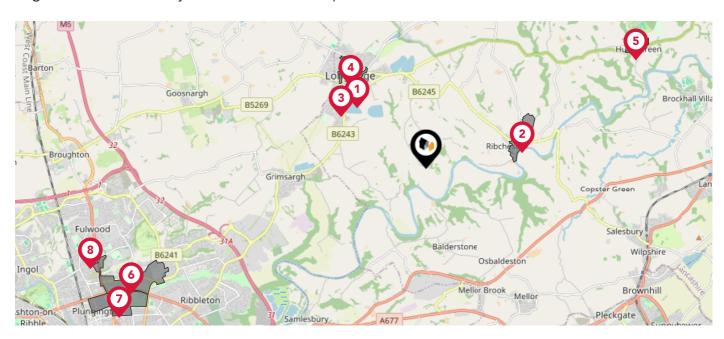


Maps

Conservation Areas



This map displays nearby official conservation areas. Every local authority in England has at least one conservation area. Most are designated by the Council as the local planning authority, though Historic England and the Secretary of State also have the power to create them.

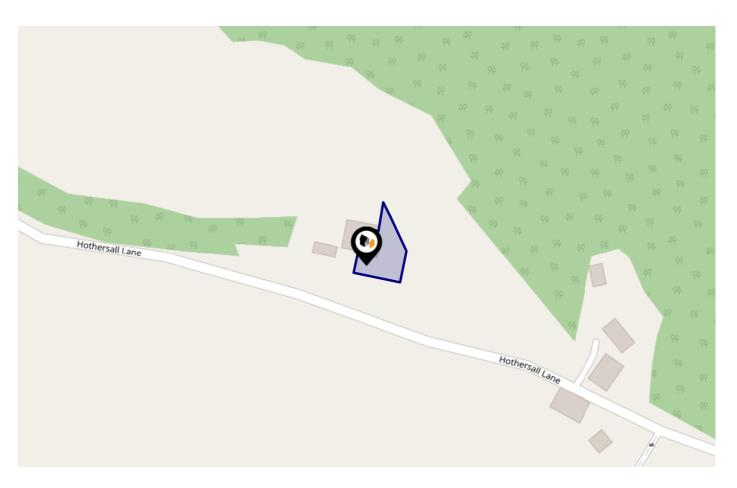


Nearby Conservation Areas				
1	St Lawrence's Church, Longridge			
2	Ribchester			
3	Newtown, Longridge			
4	Longridge			
5	Hurst Green			
6	Fulwood Conservation Area			
7	Moor Park (Preston)			
8	Harris Childrens Home Conservation Area			

Rivers & Seas - Flood Risk



This map shows the chance of flooding from rivers and / or the sea, taking into account flood defences and their condition.



Risk Rating: Very low

The map does not contain sufficient information for it to be used to determine flood risk to individual properties, but it does give you an indication of whether your area may be affected by surface water flooding at this risk level.

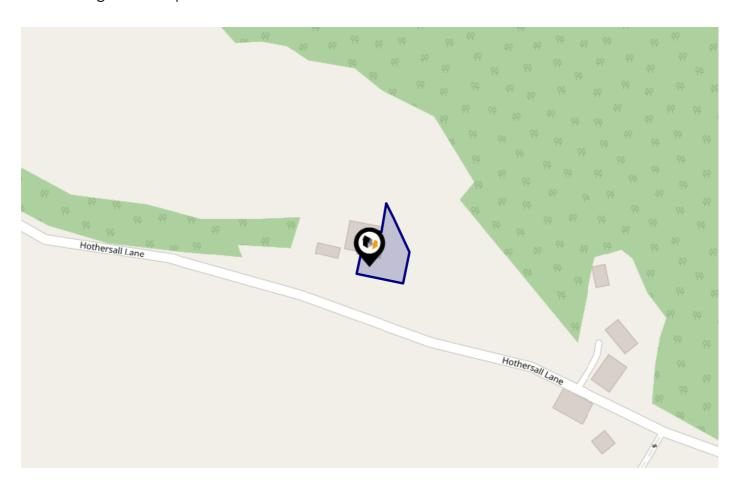
- **High Risk -** an area which has a chance of flooding of greater than 1 in 30 (3.3%) in any one year.
- **Medium Risk -** an area which has a chance of flooding of greater than 1 in 100 (1.0%) in any one year.
- **Low Risk -** an area which has a chance of flooding of greater than 1 in 1000 (0.25%) in any one year.
- **Very Low Risk -** an area in which the risk is below 1 in 1000 (0.25%) in any one year.



Rivers & Seas - Climate Change



This map shows the future chance of flooding from rivers and / or the sea **between 2036 and 2069**, taking into account flood defences and their condition. The government climate change models cannot predict exactly when the chance of flooding will go up. It could happen at any time during the time period.



Risk Rating: Very low

The map does not contain sufficient information for it to be used to determine flood risk to individual properties, but it does give you an indication of whether your area may be affected by surface water flooding at this risk level.

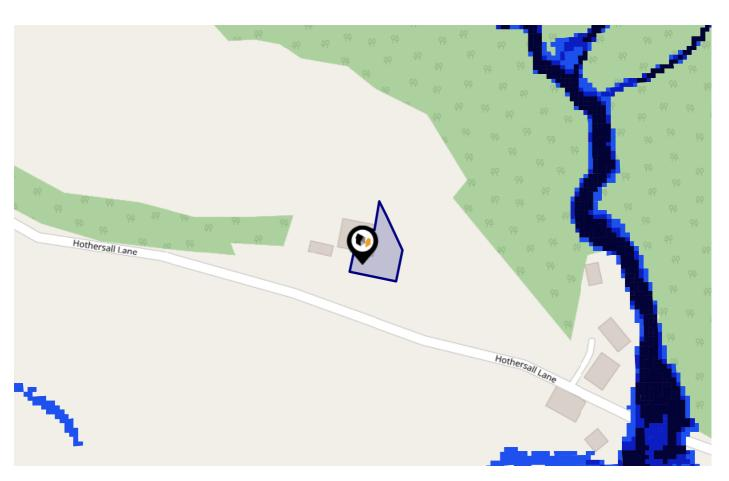
- **High Risk** an area which has a chance of flooding of greater than 1 in 30 (3.3%) in any one year.
- Medium Risk an area which has a chance of flooding of greater than 1 in 100 (1.0%) in any one year.
- **Low Risk -** an area which has a chance of flooding of greater than 1 in 1000 (0.1%) in any one year.
- Very Low Risk an area in which the risk is below 1 in 1000 (0.1%) in any one year.



Surface Water - Flood Risk



This map shows the chance of flooding where rainwater has nowhere to drain. This kind of flooding can occur far from rivers or seas.



Risk Rating: Very low

The map does not contain sufficient information for it to be used to determine flood risk to individual properties, but it does give you an indication of whether your area may be affected by surface water flooding at this risk level.

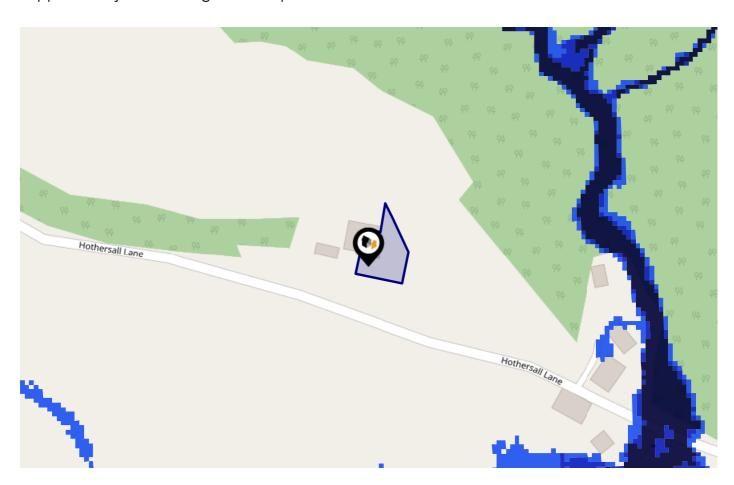
- **High Risk** an area which has a chance of flooding of greater than 1 in 30 (3.3%) in any one year.
- **Medium Risk -** an area which has a chance of flooding of greater than 1 in 100 (1.0%) in any one year.
- **Low Risk -** an area which has a chance of flooding of greater than 1 in 1000 (0.25%) in any one year.
- Very Low Risk an area in which the risk is below 1 in 1000 (0.25%) in any one year.



Surface Water - Climate Change



This map shows the future chance of flooding **between 2040 and 2060** where rainwater has nowhere to drain. This kind of flooding can occur far from rivers or seas. The government climate change models cannot predict exactly when the chance of flooding will go up. It could happen at any time during the time period.



Risk Rating: Very low

The map does not contain sufficient information for it to be used to determine flood risk to individual properties, but it does give you an indication of whether your area may be affected by surface water flooding at this risk level.

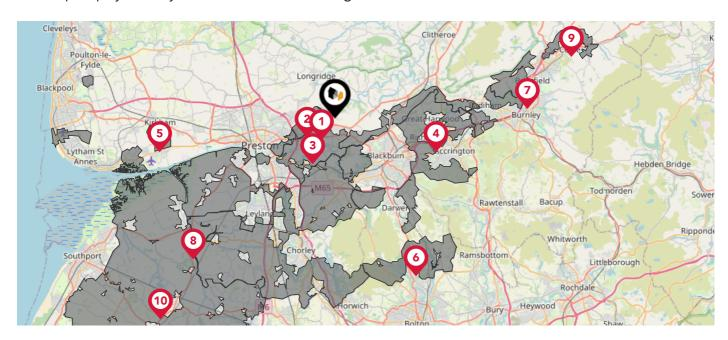
- **High Risk** an area which has a chance of flooding of greater than 1 in 30 (3.3%) in any one year.
- Medium Risk an area which has a chance of flooding of greater than 1 in 100 (1.0%) in any one year.
- **Low Risk -** an area which has a chance of flooding of greater than 1 in 1000 (0.1%) in any one year.
- Very Low Risk an area in which the risk is below 1 in 1000 (0.1%) in any one year.



Maps **Green Belt**



This map displays nearby areas that have been designated as Green Belt...



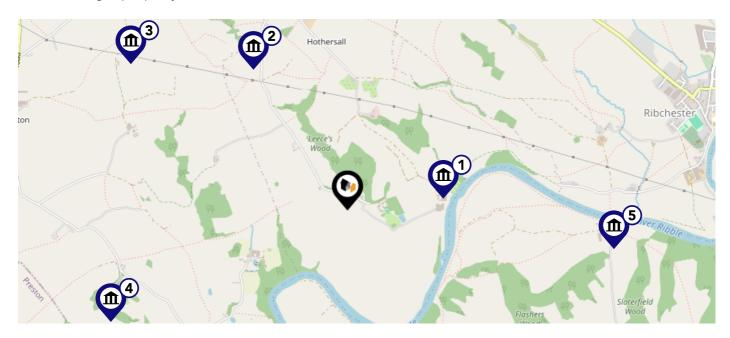
Nearby Green	n Belt Land
1	Merseyside and Greater Manchester Green Belt - Ribble Valley
2	Merseyside and Greater Manchester Green Belt - Preston
3	Merseyside and Greater Manchester Green Belt - South Ribble
4	Merseyside and Greater Manchester Green Belt - Hyndburn
5	Blackpool Green Belt - Fylde
6	Merseyside and Greater Manchester Green Belt - Blackburn with Darwen
7	Merseyside and Greater Manchester Green Belt - Burnley
3	Merseyside and Greater Manchester Green Belt - Chorley
9	Merseyside and Greater Manchester Green Belt - Pendle
10	Merseyside and Greater Manchester Green Belt - West Lancashire

Maps

Listed Buildings



This map displays nearby listed buildings and protected structures, as well as their listed tier and distance from the target property...



Listed Buildings in the local district		Grade	Distance
(m)1	1147400 - Gate Piers To The North Of Hothersall Hall	Grade II	0.4 miles
m ²	1072295 - Quaker Root	Grade II	0.7 miles
m 3	1242766 - Bury's Farmhouse	Grade II	1.1 miles
(m) 4	1434771 - Alston Hall	Grade II	1.1 miles
m ⁵	1072072 - Osbaldeston Hall	Grade II	1.2 miles

Area **Schools**





		Nursery	Primary	Secondary	College	Private
①	Balderstone St Leonard's Church of England Voluntary Aided Primary School Ofsted Rating: Good Pupils: 98 Distance:1.48		\checkmark			
2	Hillside Specialist School and College Ofsted Rating: Good Pupils: 108 Distance:1.52			\checkmark		
3	Brook View School Ofsted Rating: Good Pupils: 7 Distance:1.59			\checkmark		
4	Ribchester St Wilfrid's Church of England Voluntary Aided Primary School Ofsted Rating: Good Pupils: 77 Distance: 1.61		\checkmark			
5	Alston Lane Catholic Primary School, Longridge Ofsted Rating: Good Pupils: 241 Distance:1.69		\checkmark			
6	St Cecilia's RC High School Ofsted Rating: Good Pupils: 562 Distance:1.86			\checkmark		
7	Longridge High School Ofsted Rating: Requires improvement Pupils: 821 Distance:1.98			✓		
8	Longridge Church of England Primary School Ofsted Rating: Good Pupils: 195 Distance: 2.04		\checkmark			

Area **Schools**



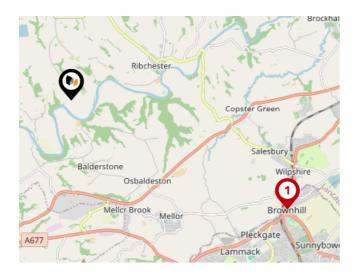


		Nursery	Primary	Secondary	College	Private
9	Longridge St Wilfrid's Roman Catholic Primary School Ofsted Rating: Good Pupils: 198 Distance:2.29		✓			
10	St Mary's Roman Catholic Primary School, Osbaldeston Ofsted Rating: Good Pupils: 78 Distance: 2.31		\checkmark			
(1)	Barnacre Road Primary School Ofsted Rating: Not Rated Pupils:0 Distance:2.48		\checkmark			
12	Grimsargh St Michael's Church of England Primary School Ofsted Rating: Outstanding Pupils: 206 Distance: 2.66		\checkmark			
1 3	Mellor St Mary Church of England Primary School Ofsted Rating: Good Pupils: 141 Distance:2.82		\checkmark			
14	Salesbury Church of England Primary School Ofsted Rating: Good Pupils: 279 Distance:3.2		✓			
1 5	Samlesbury Church of England School Ofsted Rating: Good Pupils: 68 Distance: 3.28		✓			
16	Preston Grange Primary School Ofsted Rating: Good Pupils: 184 Distance: 3.82		\checkmark			

Area

Transport (National)





National Rail Stations

Pin	Name	Distance
1	Ramsgreave & Wilpshire Rail Station	4.25 miles
2	Mill Hill (Lancs) Rail Station	5.71 miles
3	Langho Rail Station	5 miles



Trunk Roads/Motorways

Pin	Name	Distance
1	M6 J31	3.97 miles
2	M6 J31A	3.84 miles
3	M65 J3	6.32 miles
4	M6 J30	5.71 miles
5	M65 J2	6.63 miles



Area

Transport (Local)





Bus Stops/Stations

Pin	Name	Distance
1	Asturian Gate	1.22 miles
2	Asturian Gate	1.23 miles
3	Hothersall Lane	1.45 miles
4	Ward Green Lane	1.45 miles
5	Pinfold Cottages	1.28 miles

Pendle Hill Properties **About Us**





Pendle Hill Properties

If you are looking for exceptional service, high level sales skills and a team driven by success look no further than Pendle Hill Properties.

At Pendle Hill Properties we pride ourselves on offering the very best personal service and help buyers, sellers, landlords and tenants alike achieve their aims.

From the very first moment you call us you will feel secure in the knowledge that you are in safe and reliable hands. We take away the stress of property selection and buying and make the whole process simple and painless. Not only that but we have access to a team of partners who can provide legal, mortgage and financial advice, surveys, and provide a range of products tailored to your needs. In short Pendle Hill Properties is your one stop property shop.



Pendle Hill Properties **Testimonials**



Testimonial 1



A super big Thank you to Andrew and all the team at Pendle Hill Properties for selling my house quickly. The service and communication from this company was second to none. Highly recommended. 5 star review from me.

Testimonial 2



Moved to Pendle Hill properties after a really poor experience with a previous agent and immediately saw a difference from the photographs and marketing, to the number of viewings. Andrew worked hard to get our sale to completion and was always contactable for any queries. Would recommend.

Testimonial 3



We used Pendle Properties to both sell our home, and rent our new home. It's a family-run company, and that really comes over in the service. You get that personal touch that is so often missing from high street estate agents. They care about their service. Our property in Cliviger was advertised and sold within 10 weeks, thanks to some great promotion across all platforms. They are strong and creative on social media. All in all, we'd highly recommend!

Testimonial 4



Hi, So Andrew and Thomas took on a very niche house. They were aligned with the way I wanted to house marketed right from the offset. Always available to contact even out of work hours. Due diligence on buyers made to a high level. A very personal approach to dealing with buyers and vendors. Succeeded in the sale of our house. Recommended their services. Thanks



/PendleHillProperties/



/PendleHillProps



/pendlehillproperties/



/company/pendle-hill-properties/



Pendle Hill Properties **Data Quality**

We are committed to comprehensive property data being made available upfront to make the home buying and selling process quicker, easier and cheaper. This is why we have partnered with Sprift, the UK's leading supplier of property-specific data.



Contains public sector information licensed under the Open Government License v3.0

The information contained within this report is for general information purposes only and to act as a guide to the best way to market your property for the asking price.

Sprift Technologies Ltd aggregate this data from a wide variety of sources and while we endeavour to keep the information up to date and correct, we make no representations or warranties of any kind, express or implied, about the completeness, accuracy, reliability, of the information or related graphics contained within this report for any purpose.

Any reliance you place on such information is therefore strictly at your own risk. In no event will we be liable for any loss or damage including without limitation, indirect or consequential loss or damage, or any loss or damage whatsoever arising from loss of data or profits arising out of, or in connection with, the use of this report.



Pendle Hill Properties

154 Whalley Road Read BB12 7PN 01282 772048 andrew@pendlehillproperties.co.uk www.pendlehillproperties.co.uk





















