

# Gisburn Road, N8


£1,100,000

Freehold















## Gisburn Road, N8

A four-bedroom, Edwardian family home requiring modernisation. The property is ideally positioned for Hornsey Station, Rokesly school and the array of amenities on High Street Hornsey and Crouch End Broadway, including a short walk to Hornsey Station with direct trains to Finsbury Park and Moorgate.

This airy accommodation further comprises two receptions, kitchen/diner, bathroom, two w.c.'s (one external), rear garden and spacious cellar.

Offered with no onward chain.

An early viewing is recommended.

Local Authority: Haringey Council Tax band: F

EPC Rating: E Current: 45/E Potential: 79/C

£1,100,000

Freehold



020 8348 5515 crouchend@castles.london













### Gisburn Road, N8

Approximate Gross Internal Area = 1622 sq ft / 150.7 sq m (Excluding Cellar)

**Wc** = 16 sq ft / 1.5 sq m

Up

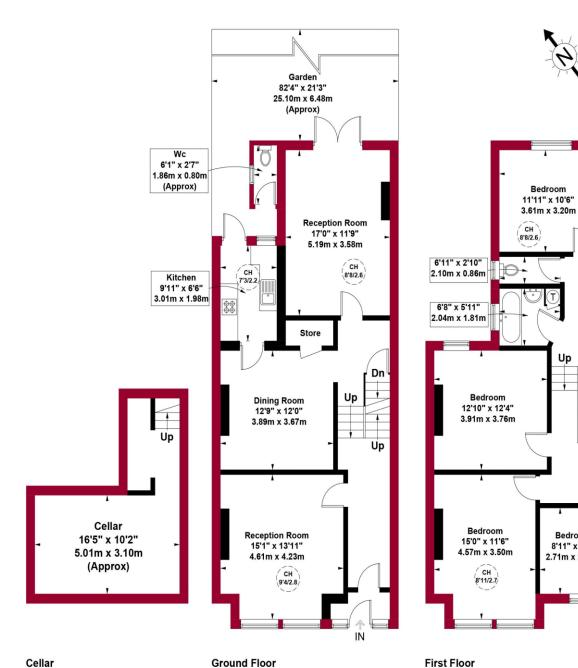
Bedroom

8'11" x 7'5"

2.71m x 2.27m

Dr

#### Cellar = 226 sq ft / 21.0 sq m



Cellar Gross Internal Floor Area 226 sq ft / 21.0 sq m

Gross Internal Floor Area 856 sq ft / 79.5 sq m Gross Internal Floor Area 750 sq ft / 69.7 sq m



This plan is for layout guidance only and is not drawn to scale unless stated. All dimensions, including vindows, doors, and the Total Gross Internal Area (GIA), are approximate. For precise measurements please consult a qualified architect or surveyor before making any decisions based on this plan.



#### An overview of Crouch End

Situated in a valley, Crouch End is overlooked by nearby Muswell Hill, Highgate and Alexandra Palace. The leafy and hilly surroundings enhance the village feel. A vast array of character period properties are progressively being combined with modern high specification developments. With its diverse independent retailers and high street stores accompanied with good schools and parks this bohemian and vibrant location ensures Crouch End remains a desirable place to reside. Packed with lots to see and do with great feeling of community spirit. The area is dominated by a vibrant 'Village' with the landmark Clock tower at the centre of attraction with a fine range of independent retailers, coffee shops, bars and restaurants, while there is a distinct open feel to the area, owing to a large number of green spaces including Parkland walk.

#### History

Once a medieval route from London to the north of England, Crouch End, which was governed as part of Hornsey, was a mainly wooded area containing farms and villas, including Crouch Hall, built in the 17th century at the intersection of what came to be known as Crouch End. The area changed rapidly in the late 18th century from a largely rural area to a prosperous middle-class suburb, due to a sharp rise in professionals, including clerical workers moving to the area looking to commute into the city, thanks to the development of the railway in the area. Many of the old houses were demolished and replaced with housing aimed at the middle-class.

#### Housing Stock

With its vast array of both Edwardian and Victorian properties and the progressive emergence of modern high specification developments, Crouch End attracts many different types of property buyers and tenants, from professionals and families to first-time buyers and students. It is also very popular with buy-to-let investors. Property prices and rents reflect the predominately affluent area.

#### Shopping, food and drink

Crouch End offers an amazing array of shops, services restaurants, bars and cafes, with a perfect blend of old and new. Shops on the Broadway include upmarket restaurants and supermarkets as well as numerous cafes and bars spilling out onto the pavements. There is also a long-standing baker, Dunn's, as well as two butchers, a fishmonger and a greengrocer. Whether one is looking for traditional English grub or somewhere that serves something a little more exotic, there is no shortage of gastropubs, elegant restaurants, wine bars and pubs to suit all tastes.

#### **Recreational Grounds & Amenities**

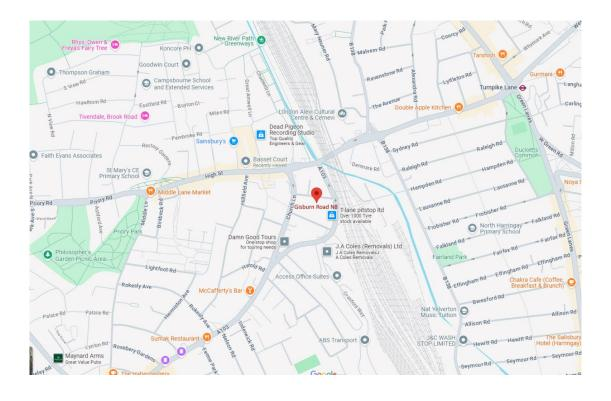
There are plenty of open green spaces in and around Crouch End, including Highgate Woods to the west, with Queen's Wood adjacent. Additionally, Alexandra Park is to the north of Crouch End, with Finsbury Park to the south. These two parks are connected by 'The Parkland Walk', a former railway line. Other parks in the area include Stationers Park and Priory Park. In addition there a number of fitness centres, Tennis & Cricket clubs and Park Road swimming pool.

#### Emergency services

Crouch End is considered a safe neighbourhood. It is served by Highgate Police Station on Archway Road and Muswell Hill Police Station on Fortis Green. Hornsey Fire Station is located on Priory Road. There are a number of GP & Dental practices including The Vale Practice in Park Road, Queenswood Medical Practice at 151 Park Road, Crouch End Health Centre at 45 Middle Lane and Muswell Practice (Pinnacle Close at top of Muswell Hill). The nearest hospital is The Whittington & University College Hospital

#### Transportation

There are plenty of transport options in and around Crouch End. The nearest Tube and train stations are Highgate (Northern Line, Zone 3), Finsbury Park (Overground, Piccadilly & Victoria, Zone 2), Crouch Hill (Overground, Zone 3), Hornsey (Overground, Zone 3), Haringey (Overground, Zone 3) and Archway (Northern Line, Zone 2/3).Buses and night buses, including the 41, 91, 210, W3, W5, W7, N41 and N91, provide a good service to other parts of London.





12 Topsfield Parade, Crouch End London N8 8PR 020 8348 5515 crouchend@castles.london www.castles.london

All details including floorplans are for representation purposes only and do not constitute a contract or warranty. Whilst every effort is made to ensure accuracy of descriptions and measurements, no responsibility is taken for errors, omissions and misstatements.

rightmove find your happy



Ombudsman







A free, fair and independent service for buyers, sellers, tenants and landlords of property in the UK.