



See More Online

Your Key Facts Guide For Buyers & Interested Parties

KFB: Key Facts For Buyers

A Guide to This Property & the Local Area

Tuesday 20th May 2025



CANLEY ROAD, COVENTRY, CV5

Price Estimate: £675,000

Walmsley's The Way to Move

18a Earlsdon Street, Earlsdon, Coventry, CV5 6EG 0330 1180062

mark@walmsleysthewaytomove.co.uk www.walmsleysthewaytomove.co.uk





Introduction Our Comments



Dear Your Key Facts Guide For Buyers & Interested Parties

Your property details in brief......

A much loved and exceptional detached period home
Sat within an extraordinary landscaped plot
Three first floor bedrooms & first floor four piece bathroom
Substantial driveway leading to garage & carport
Mature, private gardens with orchard & ornamental stream
Full width extension creating garden room
Versatile & generous utility room & adjoining, spacious garage
Open plan kitchen dining room & separate sitting room
Welcoming hallway with ground floor cloakroom
EPC ORDERED, NO CHAIN, Total 1722 Sq.Ft or 160 Sq.M

These details do not form part of any legally binding contract or offer and are presented as an indicator of property key features. For all enquiries, questions, queries and concerns please contact us on sales@walmsleysthewaytomove.co.uk or 0330 1180 062

Property **Overview**









Property

Type: Detached

Bedrooms:

Floor Area: $1,722 \text{ ft}^2 / 159 \text{ m}^2$

Plot Area: 0.25 acres

Council Tax: Band E

Annual Estimate: £2,950

Title Number: WK115538

Price Estimate: £675,000
Tenure: Freehold

Local Area

Local Authority: Coventry **Conservation Area:** No

Flood Risk:

Rivers & SeasSurface WaterVery low

entry **Estimated Broadband Speeds**(Standard - Superfast - Ultrafast)

6 35 10000

6 35 mb/s

7

mb/s

Mobile Coverage:

(based on calls indoors)

Dased on Calls Indoor

























Market Sold in Street



262, Canley Road, Coventry, CV5 6AP

 Last Sold Date:
 03/02/2023
 25/09/2006

 Last Sold Price:
 £550,000
 £360,000

246, Canley Road, Coventry, CV5 6AP

 Last Sold Date:
 14/09/2022
 10/04/2015
 17/11/2000

 Last Sold Price:
 £805,000
 £425,000
 £247,000

254, Canley Road, Coventry, CV5 6AP

 Last Sold Date:
 30/11/2021

 Last Sold Price:
 £475,000

250, Canley Road, Coventry, CV5 6AP

 Last Sold Date:
 04/08/2017
 16/06/2006

 Last Sold Price:
 £450,000
 £312,000

274, Canley Road, Coventry, CV5 6AP

Last Sold Date: 23/05/2017 Last Sold Price: £334,000

252, Canley Road, Coventry, CV5 6AP

Last Sold Date: 01/07/2016 Last Sold Price: £340,000

264, Canley Road, Coventry, CV5 6AP

Last Sold Date: 27/06/2014
Last Sold Price: £376,000

266, Canley Road, Coventry, CV5 6AP

Last Sold Date: 27/11/2013 **Last Sold Price:** £312,500

272, Canley Road, Coventry, CV5 6AP

Last Sold Date: 19/03/2004 Last Sold Price: £277,500

248, Canley Road, Coventry, CV5 6AP

 Last Sold Date:
 27/09/2002
 20/10/1999

 Last Sold Price:
 £250,000
 £177,000

268, Canley Road, Coventry, CV5 6AP

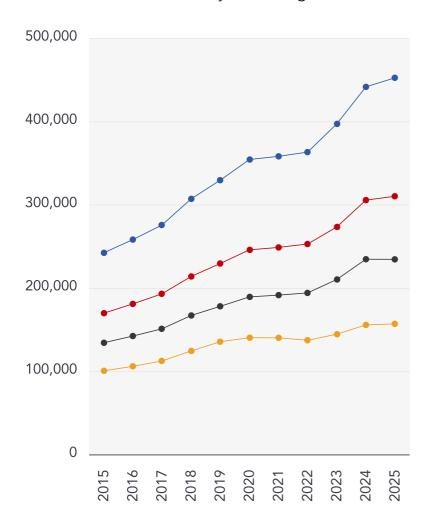
Last Sold Price: 14/07/1995 **Last Sold Price:** £120,000

NOTE: In this list we display up to 6 most recent sales records per property, since 1995.

Market House Price Statistics



10 Year History of Average House Prices by Property Type in CV5





Maps Coal Mining



This map displays nearby coal mine entrances and their classifications.



Mine Entry

- × Adit
- X Gutter Pit
- × Shaft

The Coal Authority has records of over 175,000 mine entries within the UK captured in the National Coal Mining database, derived from sources including abandonment plans, geological and topographical plans.

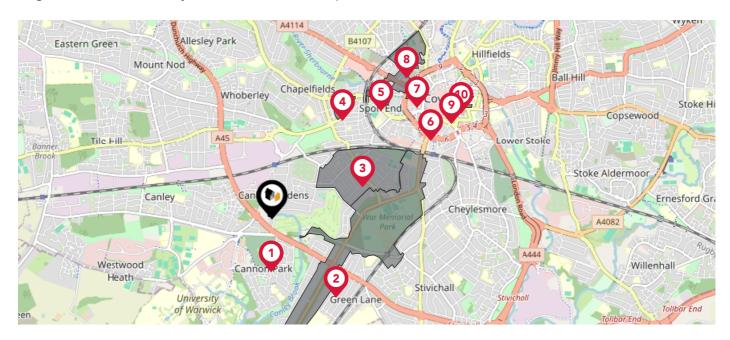
Coal mining activity is recorded as far back as the 13th century, but prior to 1872 there was no requirement to deposit abandonment plans. It is therefore believed there may be many unrecorded mine entries of which the Authority has no information or knowledge. These entries do not, therefore, appear within the Authority's national dataset as shown on this map.

Maps

Conservation Areas



This map displays nearby official conservation areas. Every local authority in England has at least one conservation area. Most are designated by the Council as the local planning authority, though Historic England and the Secretary of State also have the power to create them.



Nearby Cons	servation Areas
1	Ivy Farm Lane (Canley Hamlet)
2	Kenilworth Road
3	Earlsdon
4	Chapelfields
5	Spon End
6	Greyfriars Green
7	Spon Street
8	Naul's Mill
9	High Street
10	Hill Top and Cathedral

Maps Council Wards



The UK is divided into wards that are used for local elections to elect local government councillors. Sometimes these are known as 'electoral divisions'. Population counts can vary substantially between wards, but the national average is about 5,500

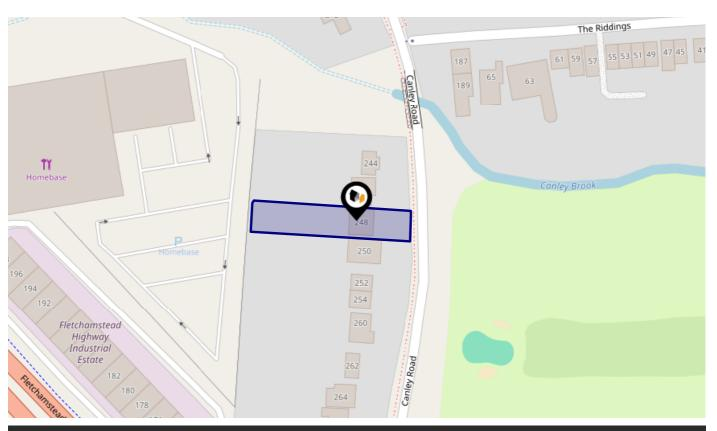


Nearby Cour	Nearby Council Wards			
1	Earlsdon Ward			
2	Wainbody Ward			
3	Whoberley Ward			
4	Westwood Ward			
5	Sherbourne Ward			
6	Woodlands Ward			
7	St. Michael's Ward			
8	Cheylesmore Ward			
9	Radford Ward			
10	Kenilworth Park Hill Ward			

Maps Rail Noise



This map displays the noise levels from nearby network rail and HS1 railway routes that affect this property...



Rail Noise Data

This data indicates the level of noise according to the strategic noise mapping of rail sources within areas with a population of at least 100,000 people (agglomerations) and along Network Rail and HS1 traffic routes.

The data indicates the annual average noise levels for the 16-hour period between 0700 - 2300.

Noise levels are modelled on a 10m grid at a receptor height of 4m above ground, polygons are then produced by merging neighbouring cells within the following noise classes:

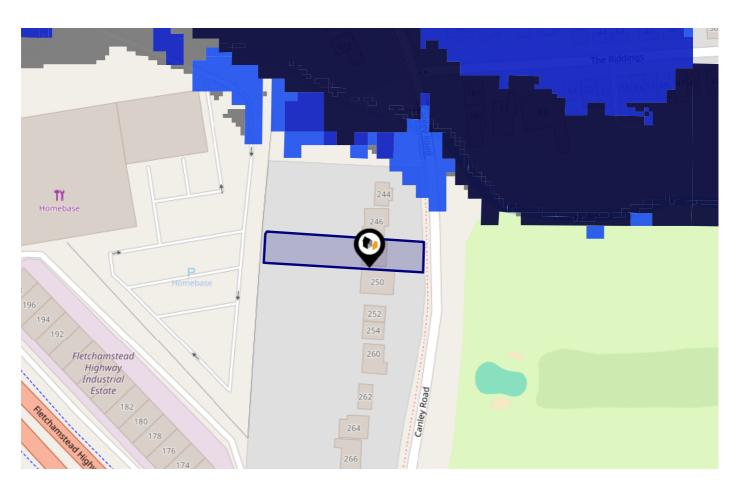


Flood Risk

Rivers & Seas - Flood Risk



This map shows the chance of flooding from rivers and / or the sea, taking into account flood defences and their condition.



Risk Rating: Very low

The map does not contain sufficient information for it to be used to determine flood risk to individual properties, but it does give you an indication of whether your area may be affected by surface water flooding at this risk level.

- **High Risk** an area which has a chance of flooding of greater than 1 in 30 (3.3%) in any one year.
- **Medium Risk -** an area which has a chance of flooding of greater than 1 in 100 (1.0%) in any one year.
- **Low Risk -** an area which has a chance of flooding of greater than 1 in 1000 (0.25%) in any one year.
- Very Low Risk an area in which the risk is below 1 in 1000 (0.25%) in any one year.

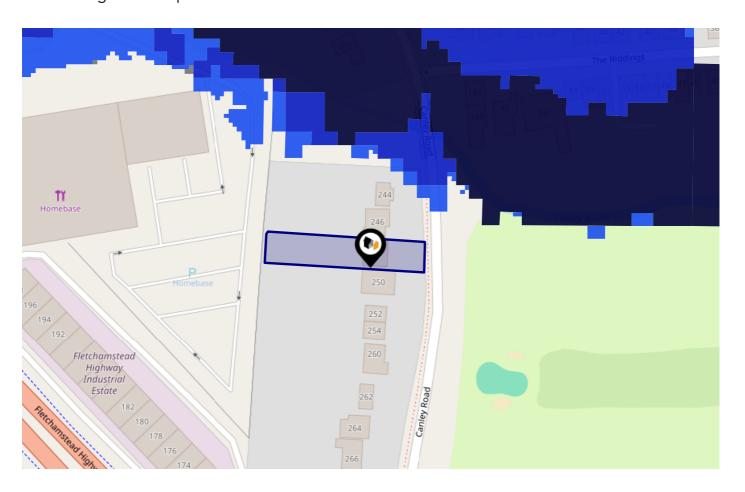


Flood Risk

Rivers & Seas - Climate Change




This map shows the future chance of flooding from rivers and / or the sea **between 2036 and 2069**, taking into account flood defences and their condition. The government climate change models cannot predict exactly when the chance of flooding will go up. It could happen at any time during the time period.



Risk Rating: Very low

The map does not contain sufficient information for it to be used to determine flood risk to individual properties, but it does give you an indication of whether your area may be affected by surface water flooding at this risk level.

- **High Risk -** an area which has a chance of flooding of greater than 1 in 30 (3.3%) in any one year.
- **Medium Risk -** an area which has a chance of flooding of greater than 1 in 100 (1.0%) in any one year.
- **Low Risk -** an area which has a chance of flooding of greater than 1 in 1000 (0.1%) in any one year.
- Very Low Risk an area in which the risk is below 1 in 1000 (0.1%) in any one year.



Flood Risk **Surface Water - Flood Risk**



This map shows the chance of flooding where rainwater has nowhere to drain. This kind of flooding can occur far from rivers or seas.



Risk Rating: Very low

The map does not contain sufficient information for it to be used to determine flood risk to individual properties, but it does give you an indication of whether your area may be affected by surface water flooding at this risk level.

- **High Risk -** an area which has a chance of flooding of greater than 1 in 30 (3.3%) in any one year.
- **Medium Risk -** an area which has a chance of flooding of greater than 1 in 100 (1.0%) in any one year.
- **Low Risk -** an area which has a chance of flooding of greater than 1 in 1000 (0.25%) in any one year.
- Very Low Risk an area in which the risk is below 1 in 1000 (0.25%) in any one year.

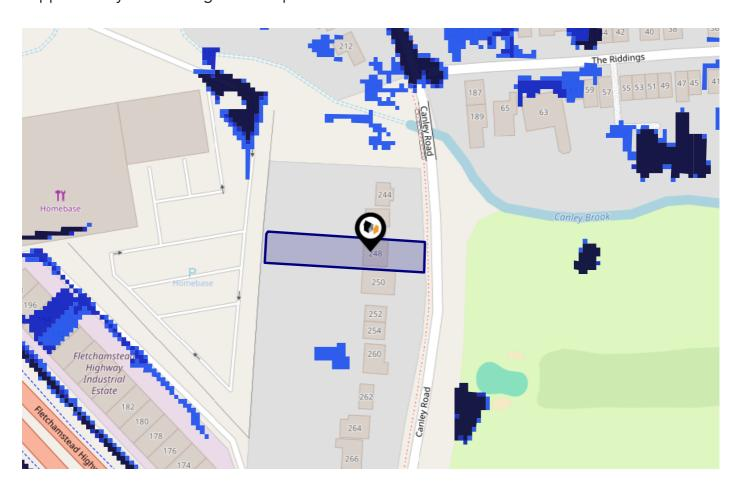


Flood Risk

Surface Water - Climate Change



This map shows the future chance of flooding **between 2040 and 2060** where rainwater has nowhere to drain. This kind of flooding can occur far from rivers or seas. The government climate change models cannot predict exactly when the chance of flooding will go up. It could happen at any time during the time period.



Risk Rating: Very low

The map does not contain sufficient information for it to be used to determine flood risk to individual properties, but it does give you an indication of whether your area may be affected by surface water flooding at this risk level.

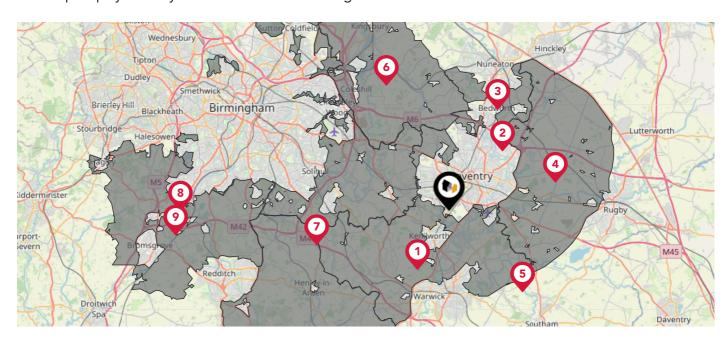
- **High Risk -** an area which has a chance of flooding of greater than 1 in 30 (3.3%) in any one year.
- Medium Risk an area which has a chance of flooding of greater than 1 in 100 (1.0%) in any one year.
- **Low Risk -** an area which has a chance of flooding of greater than 1 in 1000 (0.1%) in any one year.
- Very Low Risk an area in which the risk is below 1 in 1000 (0.1%) in any one year.



Maps **Green Belt**



This map displays nearby areas that have been designated as Green Belt...



Nearby Gree	Nearby Green Belt Land		
1	Birmingham Green Belt - Warwick		
2	Birmingham Green Belt - Coventry		
3	Birmingham Green Belt - Nuneaton and Bedworth		
4	Birmingham Green Belt - Rugby		
5	Birmingham Green Belt - Stratford-on-Avon		
6	Birmingham Green Belt - North Warwickshire		
7	Birmingham Green Belt - Solihull		
8	Birmingham Green Belt - Birmingham		
9	Birmingham Green Belt - Bromsgrove		

Maps Landfill Sites



This map displays the location of known landfill sites. Historic sites are where there is no environmental permit in force. Active sites are currently authorised by the Environment Agency under Environmental Permitting Regulations.

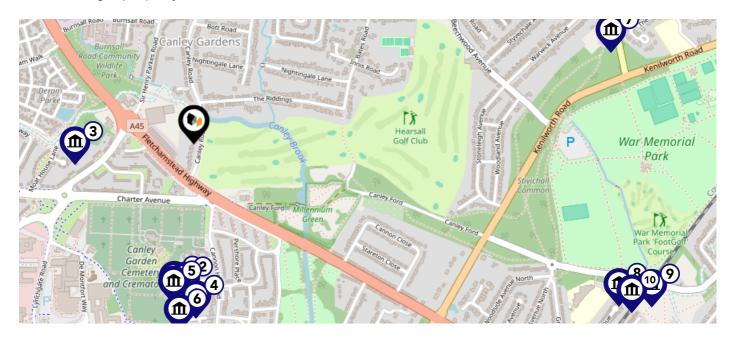


Nearby	Landfill Sites	
1	Fletchampstead Highway-Canley, Coventry	Historic Landfill
2	Prior Deram Park-Canley, Coventry	Historic Landfill
3	Hearsall Common-Whoberley, Coventry	Historic Landfill
4	Cryfield Grange-Cryfield Grange Road, Gibbet Hill, Coventry, Warwickshire	Historic Landfill
5	Cryfield Grange-Cryfield Grange Road, Gibbet Hill, Coventry, Warwickshire	Historic Landfill
6	Holyhead Road-Coundon, Coventry	Historic Landfill
7	Coundon Social Club-Coundon, Coventry	Historic Landfill
3	Hall Drive-Baginton	Historic Landfill
9	The Old Sewerage Works, Off Dalehouse Lane, Kenilworth-Old Sewerage Works, Dalehouse Lane, Kenilworth, Warwickshire	Historic Landfill
10	Duggins Lane-Berkswell, Solihull, West Midlands	Historic Landfill

Maps **Listed Buildings**



This map displays nearby listed buildings and protected structures, as well as their listed tier and distance from the target property...



Listed B	uildings in the local district	Grade	Distance
	1138979 - Barn At Ivy Farm	Grade II	0.3 miles
m ²	1076618 - Ivy Farmhouse	Grade II	0.3 miles
m ³	1076627 - The Moat House The Moat House And Barn	Grade II	0.3 miles
(m) ⁽⁴⁾	1342914 - Canley Hall Farmhouse	Grade II	0.4 miles
m ⁵	1342915 - Stables At Ivy Farm	Grade II	0.4 miles
6	1076619 - Canley Hall Farmhouses	Grade II	0.4 miles
(m ⁷)	1443610 - Earlsdon Drinking Fountain	Grade II	1.0 miles
m ⁸	1265651 - Stivichall Animal Pound	Grade II	1.0 miles
(m) 9	1076608 - Bridge Cottage	Grade II	1.1 miles
(m)10	1320289 - The Cottage	Grade II	1.1 miles

Area **Schools**

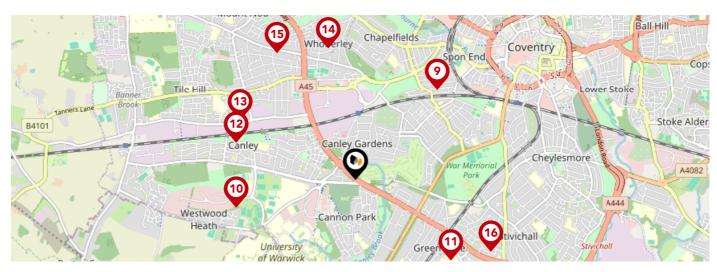




		Nursery	Primary	Secondary	College	Private
1	Cannon Park Primary School Ofsted Rating: Good Pupils: 204 Distance:0.67		✓			
2	Charter Academy Ofsted Rating: Good Pupils: 344 Distance:0.9		\checkmark			
3	Earlsdon Primary School Ofsted Rating: Good Pupils: 423 Distance:0.93		\checkmark	0		
4	WMG Academy for Young Engineers Ofsted Rating: Good Pupils: 504 Distance:0.94			\checkmark		
5	The Westwood Academy Ofsted Rating: Requires improvement Pupils: 915 Distance: 0.94			\checkmark		
6	Stivichall Primary School Ofsted Rating: Good Pupils: 534 Distance:0.96		⊘			
7	Bishop Ullathorne Catholic School Ofsted Rating: Good Pupils: 1140 Distance:1.01			\checkmark		
8	All Souls' Catholic Primary School Ofsted Rating: Good Pupils: 239 Distance:1.01		✓			

Area **Schools**

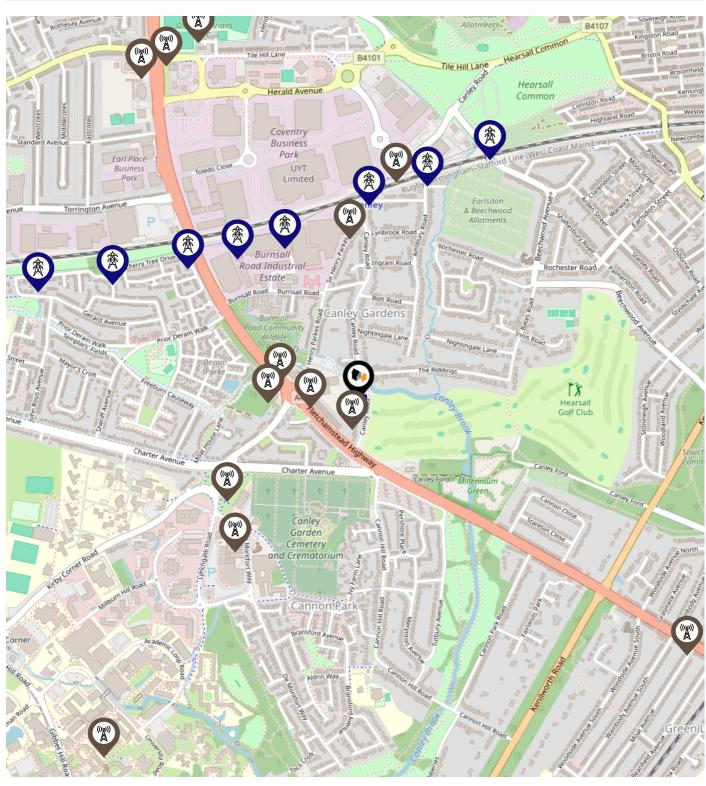




		Nursery	Primary	Secondary	College	Private
9	Hearsall Community Academy Ofsted Rating: Good Pupils: 466 Distance:1.1		✓			
10	The National Mathematics and Science College Ofsted Rating: Not Rated Pupils: 137 Distance:1.11			\checkmark		
(11)	Finham Park School Ofsted Rating: Outstanding Pupils: 1711 Distance:1.13			\checkmark		
12	Finham Park 2 Ofsted Rating: Good Pupils: 711 Distance:1.13			\checkmark		
13	Templars Primary School Ofsted Rating: Good Pupils: 666 Distance:1.18		✓			
14	Whoberley Hall Primary School Ofsted Rating: Good Pupils: 240 Distance:1.22		✓			
15)	St John Vianney Catholic Primary School Ofsted Rating: Good Pupils: 236 Distance:1.35		✓			
16)	Grange Farm Primary School Ofsted Rating: Good Pupils: 421 Distance:1.39		\checkmark			

Local Area Masts & Pylons





Key:

Power Pylons

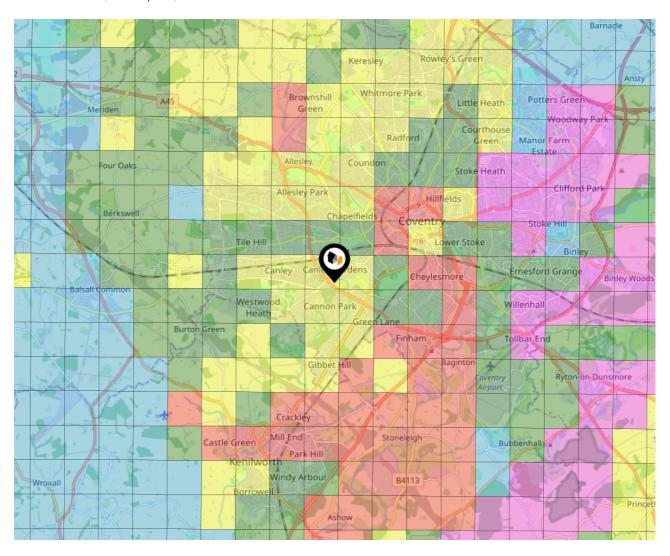
Communication Masts

Environment Radon Gas



What is Radon?

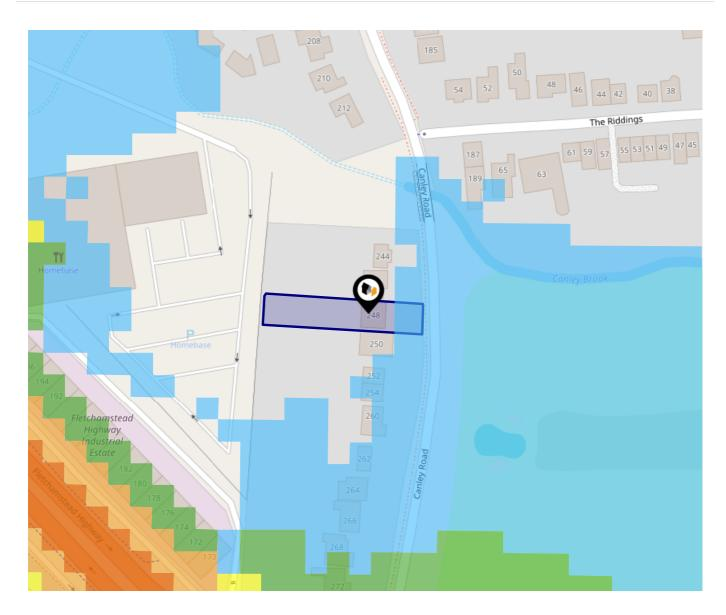
Radon is a natural radioactive gas, which enters buildings from the ground. Exposure to high concentrations increases the risk of lung cancer. The UK Health Security Agency (UKHSA) recommends that radon levels should be reduced in homes where the annual average is at or above 200 becquerels per cubic metre (200 Bq/m3).





Local Area Road Noise





This data indicates the level of noise according to the strategic noise mapping of road sources within areas with a population of at least 100,000 people (agglomerations) and along major traffic routes. This indicates a 24 hour annual average noise level with separate weightings for the evening and night periods.

Noise levels are modelled on a 10m grid at a receptor height of 4m above ground, polygons are then produced by merging neighbouring cells within the following noise classes:

- 75.0+ dB
- 70.0-74.9 dB
- 65.0-69.9 dB
- 60.0-64.9 dB
- 55.0-59.9 dB

Environment **Soils & Clay**



Ground Composition for this Address (Surrounding square kilometer zone around property)

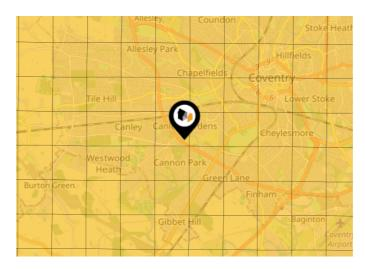
Carbon Content: NONE Soil Texture: CLAYEY LOAM TO SANDY

Parent Material Grain: ARGILLIC - LOAM

ARENACEOUS Soil Depth: INTERMEDIATE-SHALLOW

Soil Group: MEDIUM TO LIGHT(SILTY)

TO HEAVY



Primary Classifications (Most Common Clay Types)

C/M Claystone / Mudstone

FPC,S Floodplain Clay, Sand / Gravel

FC,S Fluvial Clays & Silts

FC,S,G Fluvial Clays, Silts, Sands & Gravel

PM/EC Prequaternary Marine / Estuarine Clay / Silt

QM/EC Quaternary Marine / Estuarine Clay / Silt

RC Residual Clay

RC/LL Residual Clay & Loamy Loess

RC,S River Clay & Silt

RC,FS Riverine Clay & Floodplain Sands and Gravel
RC,FL Riverine Clay & Fluvial Sands and Gravel

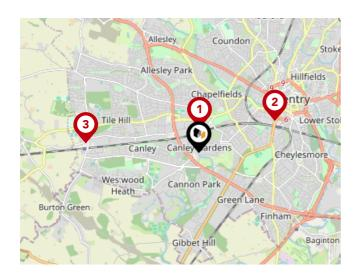
TC Terrace Clay

TC/LL Terrace Clay & Loamy Loess

Area

Transport (National)





National Rail Stations

Pin	Name	Distance
•	Canley Rail Station	0.45 miles
2	Coventry Rail Station	1.49 miles
3	Tile Hill Rail Station	2.05 miles



Trunk Roads/Motorways

Pin	Name	Distance
•	M6 J3	5.37 miles
2	M6 J2	6 miles
3	M40 J14	9.56 miles
4	M40 J15	9.58 miles
5	M6 J3A	8.14 miles



Airports/Helipads

Pin	Name	Distance
1	Baginton	3.54 miles
2	Birmingham Airport	8.78 miles
3	East Mids Airport	31.37 miles
4	Kidlington	40.09 miles

Area

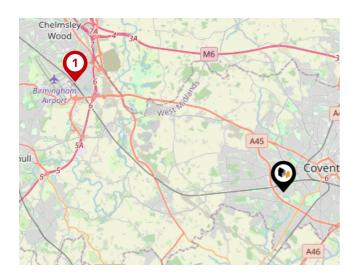
Transport (Local)





Bus Stops/Stations

Pin	Name	Distance
1	Canley Rd	0.14 miles
2	Fletchamstead Highway	0.18 miles
3	Sir Henry Parkes Rd	0.11 miles
4	Coventry Police Station	0.13 miles
5	Fletchamstead Highway	0.18 miles



Local Connections

Pin	Name	Distance
1	Birmingham Intl Rail Station (Air-Rail Link)	8.51 miles

Walmsley's The Way to Move **Testimonials**



Testimonial 1



"Out of all of the realtors/estate agents I've dealt with, Mark has been the most honest, knowledgeable and straightforward." - LinkedIn

Testimonial 2



"A pleasure to deal with." - LinkedIn

Testimonial 3



"Great photography and video." - LinkedIn

Testimonial 4



"No pushy sales pitch, just relaxed knowledge transfer." - LinkedIn



/walmsleysthewaytomove



/walmsleysthewaytomove/



/walmsleysthewaytomove

Agent **Disclaimer**



Important - Please Read

These particulars do not constitute any part of an offer or contract. All statements in these details are made without liability on the part of Walmsley's The Way to Move or the seller.

They should not be relied upon as a statement or representation of fact and, although believed to be correct, are not guaranteed and form no part of an offer or contract. Any intending buyers must satisfy themselves as to their correctness.

Please note that all appliances and heating systems are not tested by Walmsley's The Way to Move and therefore no warranties can be given as to their good working order.

Walmsley's The Way to Move **Data Quality**

We are committed to comprehensive property data being made available upfront to make the home buying and selling process quicker, easier and cheaper. This is why we have partnered with Sprift, the UK's leading supplier of property-specific data.



Contains public sector information licensed under the Open Government License v3.0

The information contained within this report is for general information purposes only and to act as a guide to the best way to market your property for the asking price.

Sprift Technologies Ltd aggregate this data from a wide variety of sources and while we endeavour to keep the information up to date and correct, we make no representations or warranties of any kind, express or implied, about the completeness, accuracy, reliability, of the information or related graphics contained within this report for any purpose.

Any reliance you place on such information is therefore strictly at your own risk. In no event will we be liable for any loss or damage including without limitation, indirect or consequential loss or damage, or any loss or damage whatsoever arising from loss of data or profits arising out of, or in connection with, the use of this report.



Walmsley's The Way to Move

18a Earlsdon Street, Earlsdon, Coventry, CV5 6EG 0330 1180062

mark@walmsleysthewaytomove.co.uk www.walmsleysthewaytomove.co.uk





















