



See More Online

MIR: Material Info

The Material Information Affecting this Property

Friday 16th May 2025



KINGS MEADOW LANE, HIGHAM FERRERS, RUSHDEN, NN10

Henderson Connellan

43 Nene Court Wellingborough Northamptonshire NN8 1LD 01933 829 222

Tom.cheshire@hendersonconnellan.co.uk www.hendersonconnellan.co.uk





Property **Overview**







Property

Type: Terraced

Bedrooms:

Plot Area: 0.05 acres Year Built: 2005 **Council Tax:** Band D **Annual Estimate:** £2,302 **Title Number:** NN256612 Tenure: Freehold

Local Area

Local Authority:

Conservation Area:

Flood Risk:

• Rivers & Seas

Surface Water

North northamptonshire

No

Very low

Very low

Estimated Broadband Speeds

(Standard - Superfast - Ultrafast)

mb/s

53 mb/s 10000

mb/s







Mobile Coverage:

(based on calls indoors)













Satellite/Fibre TV Availability:

















Planning records for: 10 Kings Meadow Lane Higham Ferrers Rushden Northamptonshire NN10 8JE

Reference - 06/01381/FUL

Decision: Refused

Date: 22nd June 2006

Description:

Relocation of boundary fence

Planning records for: 3A Kings Meadow Lane Higham Ferrers Northamptonshire NN10 8JE

Reference - 13/01159/FUL

Decision: Permitted

Date: 18th July 2013

Description:

Erection of first floor bedroom extension over existing garage

Reference - 86/00554/OUT

Decision: Permitted

Date: 02nd May 1986

Description:

Three detached dwellings

Reference - 87/00945/FUL

Decision: Permitted

Date: 09th September 1987

Description:

Three detached dwellings with garages





Planning records for: 3 Kings Meadow Lane Higham Ferrers Rushden Northamptonshire NN10 8JE

Reference - 02/00338/FUL

Decision: Permitted

Date: 15th April 2002

Description:

Close-boarded fence on existing stone wall.

Planning records for: *Spring Cottage 7 Kings Meadow Lane Higham Ferrers Rushden Northamptonshire NN10 8JE*

Reference - 86/00132/FUL

Decision: Permitted

Date: 29th January 1986

Description:

Convert car port to domestic store and new garage

Reference - 06/02134/FUL

Decision: Permitted

Date: 17th October 2006

Description:

Single storey rear extension, creating new corridor, study and shower room

Reference - 12/00924/CND

Decision: Permitted

Date: 06th June 2012

Description:

Application 12/00392/FUL: First floor extension over existing garage. Condition 3 - Drawings Condition 5 -

Roofing





Planning records for: *Spring Cottage 7 Kings Meadow Lane Higham Ferrers Rushden Northamptonshire NN10 8JE*

Reference - 06/02133/LBC

Decision: Permitted

Date: 06th October 2006

Description:

Single storey rear extension, creating new corridor, study and shower room

Reference - 92/00650/LBC

Decision: Permitted

Date: 19th August 1992

Description:

Replacement windows

Reference - 12/00393/LBC

Decision: Permitted

Date: 08th March 2012

Description:

First floor extension over existing garage, comprising new doorway through the existing wall for access to new room; new wall and door into bedroom 2.

Planning records for: 15 Kings Meadow Lane Higham Ferrers Northamptonshire NN10 8JE

Reference - 13/00785/CND

Decision: Decided

Date: 22nd May 2013

Description:

Single storey dwelling with integral garage Condition 2 - Roofing material Condition 3 - Scheme of investigation Condition 4 - tree protection plan Condition 5 - Arboricultural method statement Condition 7 - Details of floor levels





Planning records for: 15 Kings Meadow Lane Higham Ferrers Northamptonshire NN10 8JE

Reference - 12/01341/FUL

Decision: Permitted

Date: 16th August 2012

Description:

Single storey dwelling with integral garage

Reference - 11/01344/OUT

Decision: Permitted

Date: 23rd August 2011

Description:

Outline: Proposed single-storey dwelling on under-utilised garden land (some matters reserved)

Reference - 00/00796/OUT

Decision: Withdrawn

Date: 02nd October 2000

Description:

One bungalow.

Planning records for: The Spinney 18 Kings Meadow Lane Higham Ferrers Rushden NN10 8JE

Reference - NE/22/01105/FUL

Decision:

Date: 02nd September 2022

Description:

Part first floor rear extension to allow for addition of dressing/ en-suite room





Planning records for: *The Spinney 18 Kings Meadow Lane Higham Ferrers Rushden Northamptonshire NN10 8JE*

Reference - 06/01674/FUL

Decision: Refused

Date: 13th September 2006

Description:

Erection of 1.8 metre high fence and associated gates

Material Information

Additional Property (keeping main residence) - £22,500



Stamp Duty

At the asking price (£325,000), the current stamp duty payments are as follows (as of Nov 2024). First Time Buyer - £1250 Moving Home - £6250

Powered by Powered by Know any property instantly

Henderson Connellan **About Us**





Tom Cheshire - Director

Tom first joined Henderson Connellan in 2009 and with his dedication to clients, passion for hard work and desire for success he quickly became the company's benchmark for performance.

As a Director in our Market Harborough Team, Tom's contribution was instrumental in the success of the Branch, gaining number 1 status and delivering an award winning service. As well as extensive Estate Agency experience, Tom has also worked for Rightmove, which gives him a unique approach to the estate agency business. Tom has the ability to offer unrivalled expertise in customer service, property marketing, local market trends and after-sales advice.

The combination of the innovative brand that is Henderson Connellan together with Tom's skills, experience and personality is a union that we're excited to bring to home owners in the Nene Valley. This is why we are; 'Known for Quality, Known as Henderson Connellan'.

Henderson Connellan **Testimonials**



Testimonial 1



Having moved many times in the past, Henderson Connellan are hands down the best agents I have ever dealt with. Service was second to none, with continual updates and quick replies to queries, right through to completion. Would not hesitate to recommend them to anyone!

Testimonial 2



Excellent service from Tom and Simon, selling our home very quickly for a really good price. Fully supportive throughout the process. They can be totally recommended to sell your house!

Testimonial 3



The best estate agents ever! Extremely helpful, polite, innovative and they get the job done.

Testimonial 4



Our experience with Henderson Connellan was a very pleasant one, with a house sale that was far from straightforward Tom, Lily and Simon remained professional throughout and always managed to keep the stress to a minimum!



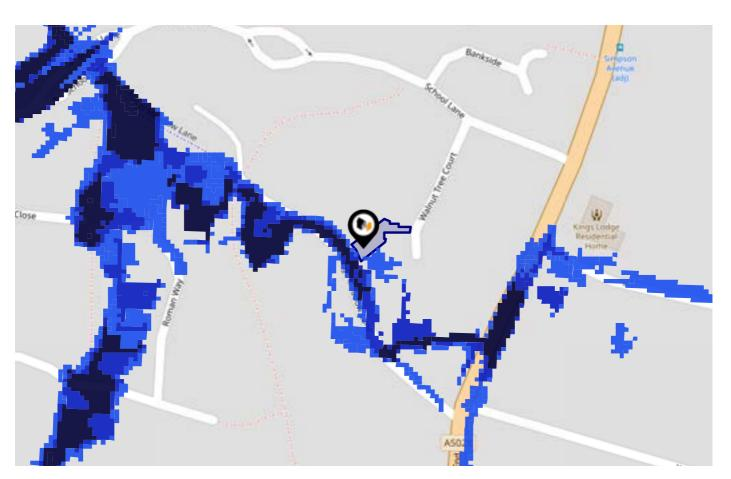
/hcnenevalley/



Surface Water - Flood Risk



This map shows the chance of flooding where rainwater has nowhere to drain. This kind of flooding can occur far from rivers or seas.



Risk Rating: Very low

The map does not contain sufficient information for it to be used to determine flood risk to individual properties, but it does give you an indication of whether your area may be affected by surface water flooding at this risk level.

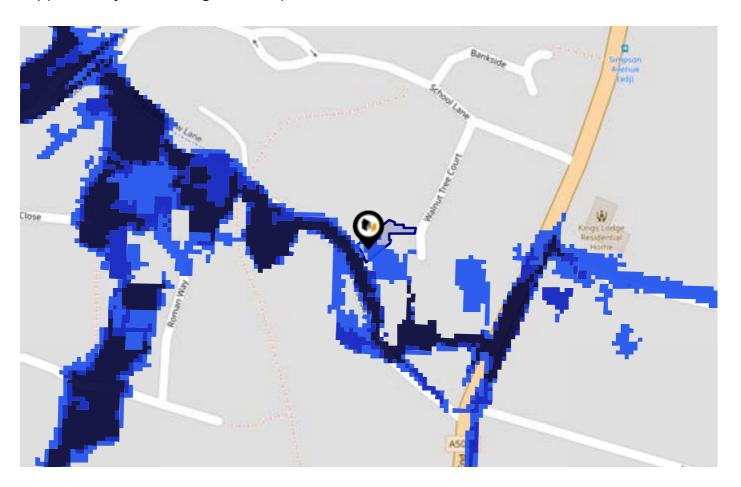
- **High Risk -** an area which has a chance of flooding of greater than 1 in 30 (3.3%) in any one year.
- **Medium Risk -** an area which has a chance of flooding of greater than 1 in 100 (1.0%) in any one year.
- **Low Risk -** an area which has a chance of flooding of greater than 1 in 1000 (0.25%) in any one year.
- Very Low Risk an area in which the risk is below 1 in 1000 (0.25%) in any one year.



Surface Water - Climate Change



This map shows the future chance of flooding **between 2040 and 2060** where rainwater has nowhere to drain. This kind of flooding can occur far from rivers or seas. The government climate change models cannot predict exactly when the chance of flooding will go up. It could happen at any time during the time period.



Risk Rating: Low

The map does not contain sufficient information for it to be used to determine flood risk to individual properties, but it does give you an indication of whether your area may be affected by surface water flooding at this risk level.

- **High Risk -** an area which has a chance of flooding of greater than 1 in 30 (3.3%) in any one year.
- **Medium Risk -** an area which has a chance of flooding of greater than 1 in 100 (1.0%) in any one year.
- **Low Risk -** an area which has a chance of flooding of greater than 1 in 1000 (0.1%) in any one year.
- Very Low Risk an area in which the risk is below 1 in 1000 (0.1%) in any one year.

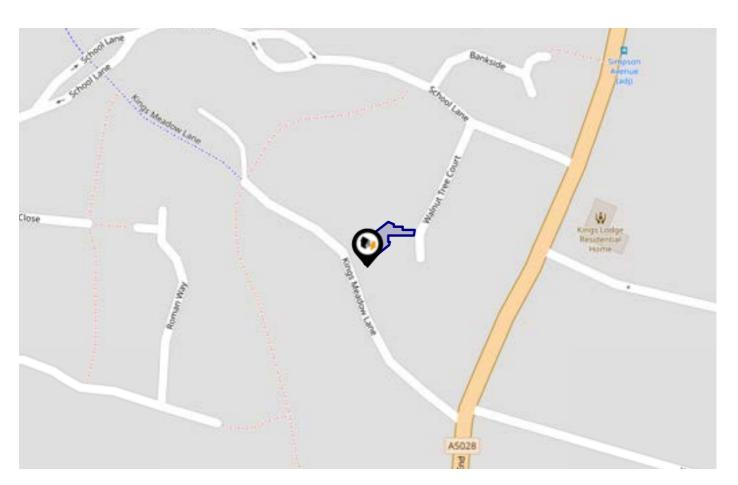




Rivers & Seas - Flood Risk



This map shows the chance of flooding from rivers and / or the sea, taking into account flood defences and their condition.



Risk Rating: Very low

The map does not contain sufficient information for it to be used to determine flood risk to individual properties, but it does give you an indication of whether your area may be affected by surface water flooding at this risk level.

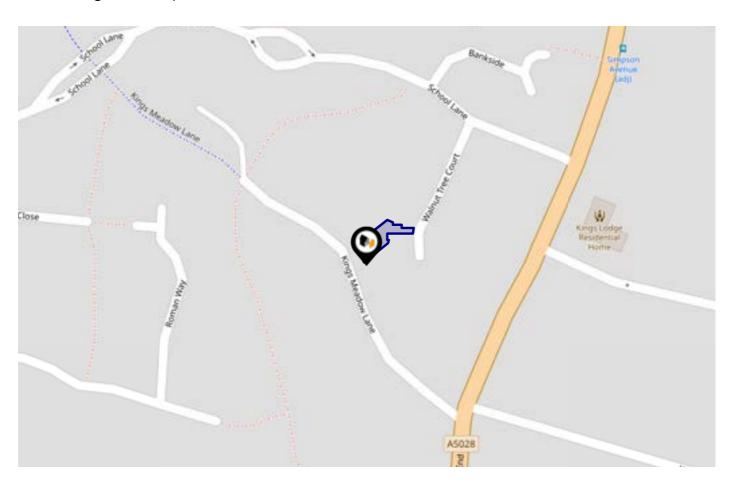
- **High Risk -** an area which has a chance of flooding of greater than 1 in 30 (3.3%) in any one year.
- **Medium Risk -** an area which has a chance of flooding of greater than 1 in 100 (1.0%) in any one year.
- **Low Risk -** an area which has a chance of flooding of greater than 1 in 1000 (0.25%) in any one year.
- Very Low Risk an area in which the risk is below 1 in 1000 (0.25%) in any one year.



Rivers & Seas - Climate Change




This map shows the future chance of flooding from rivers and / or the sea **between 2036 and 2069**, taking into account flood defences and their condition. The government climate change models cannot predict exactly when the chance of flooding will go up. It could happen at any time during the time period.



Risk Rating: Very low

The map does not contain sufficient information for it to be used to determine flood risk to individual properties, but it does give you an indication of whether your area may be affected by surface water flooding at this risk level.

- **High Risk -** an area which has a chance of flooding of greater than 1 in 30 (3.3%) in any one year.
- **Medium Risk -** an area which has a chance of flooding of greater than 1 in 100 (1.0%) in any one year.
- **Low Risk -** an area which has a chance of flooding of greater than 1 in 1000 (0.1%) in any one year.
- Very Low Risk an area in which the risk is below 1 in 1000 (0.1%) in any one year.





Maps

Conservation Areas



This map displays nearby official conservation areas. Every local authority in England has at least one conservation area. Most are designated by the Council as the local planning authority, though Historic England and the Secretary of State also have the power to create them.



Nearby Cons	ervation Areas
1	Higham Ferrers
2	Irthlingborough
3	Rushden
4	Finedon
5	Wellingborough
6	Upper Dean
7	Great Doddington
3	Covington
9	Orlingbury
10	Swineshead

Maps Landfill Sites



This map displays the location of known landfill sites. Historic sites are where there is no environmental permit in force. Active sites are currently authorised by the Environment Agency under Environmental Permitting Regulations.



Sewage Disposal Works-Kings Meadow Lane, Higham Ferrers, Northamptonshire Mill Chrome-Station Road, Higham Ferrers Historic Landfill Rushden and Higham Ferrers Bypass-Skewbridge, Rushden Rushden Pit-Northampton Road, Rushden Historic Landfill Stanwick Quarry-Higham Road, Stanwick, Northamptonshire Station Road-Irthlingborough Historic Landfill EMGAS Shirley Road-Rushden Historic Landfill Off Finedon Road-Irthlingborough, Northamptonshire OS Plot 182, South Of Wellingborogh Road-Irthlingborough Stanwick Landfill Site-Hillstone Farm, Stanwick Historic Landfill Stanwick Landfill Site-Hillstone Farm, Stanwick Historic Landfill	Nearby Landfill Sites				
Rushden and Higham Ferrers Bypass-Skewbridge, Rushden Ristoric Landfill Stanwick Quarry-Higham Road, Rushden Historic Landfill Station Road-Irthlingborough Ristoric Landfill Thistoric Landfill Off Finedon Road-Rushden Ristoric Landfill Off Finedon Road-Irthlingborough, Northamptonshire Ristoric Landfill Ristoric Landfill Ristoric Landfill Ristoric Landfill Ristoric Landfill Historic Landfill Ristoric Landfill Historic Landfill Ristoric Landfill	1		Historic Landfill		
Rushden Rushden Pit-Northampton Road, Rushden Stanwick Quarry-Higham Road, Stanwick, Northamptonshire Station Road-Irthlingborough Historic Landfill EMGAS Shirley Road-Rushden Historic Landfill Off Finedon Road-Irthlingborough, Northamptonshire OS Plot 182, South Of Wellingborogh Road-Irthlingborough Historic Landfill Historic Landfill Historic Landfill Historic Landfill	2	Mill Chrome-Station Road, Higham Ferrers	Historic Landfill		
Stanwick Quarry-Higham Road, Stanwick, Northamptonshire Station Road-Irthlingborough Historic Landfill EMGAS Shirley Road-Rushden Historic Landfill Off Finedon Road-Irthlingborough, Northamptonshire OS Plot 182, South Of Wellingborogh Road-Irthlingborough Historic Landfill Historic Landfill Historic Landfill Historic Landfill	3		Historic Landfill		
Northamptonshire Station Road-Irthlingborough Historic Landfill EMGAS Shirley Road-Rushden Historic Landfill Off Finedon Road-Irthlingborough, Northamptonshire OS Plot 182, South Of Wellingborogh Road-Irthlingborough Historic Landfill Historic Landfill	4	Rushden Pit-Northampton Road, Rushden	Historic Landfill		
EMGAS Shirley Road-Rushden Bistoric Landfill Off Finedon Road-Irthlingborough, Northamptonshire OS Plot 182, South Of Wellingborogh Road-Irthlingborough Historic Landfill Historic Landfill Historic Landfill	5		Historic Landfill		
Off Finedon Road-Irthlingborough, Northamptonshire OS Plot 182, South Of Wellingborogh Road-Irthlingborough Historic Landfill	6	Station Road-Irthlingborough	Historic Landfill		
OS Plot 182, South Of Wellingborogh Road- Irthlingborough Historic Landfill	7	EMGAS Shirley Road-Rushden	Historic Landfill		
Irthlingborough	8	Off Finedon Road-Irthlingborough, Northamptonshire	Historic Landfill		
Stanwick Landfill Site-Hillstone Farm, Stanwick Historic Landfill	9		Historic Landfill		
	10	Stanwick Landfill Site-Hillstone Farm, Stanwick	Historic Landfill		



Maps Coal Mining



This map displays nearby coal mine entrances and their classifications.



Mine Entry

- × Adit
- X Gutter Pit
- × Shaft

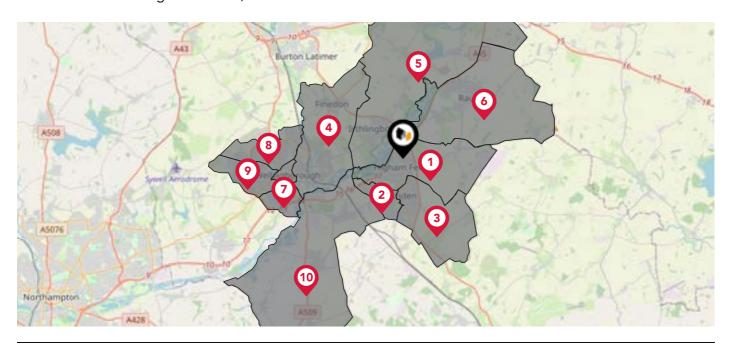
The Coal Authority has records of over 175,000 mine entries within the UK captured in the National Coal Mining database, derived from sources including abandonment plans, geological and topographical plans.

Coal mining activity is recorded as far back as the 13th century, but prior to 1872 there was no requirement to deposit abandonment plans. It is therefore believed there may be many unrecorded mine entries of which the Authority has no information or knowledge. These entries do not, therefore, appear within the Authority's national dataset as shown on this map.

Maps **Council Wards**



The UK is divided into wards that are used for local elections to elect local government councillors. Sometimes these are known as 'electoral divisions'. Population counts can vary substantially between wards, but the national average is about 5,500



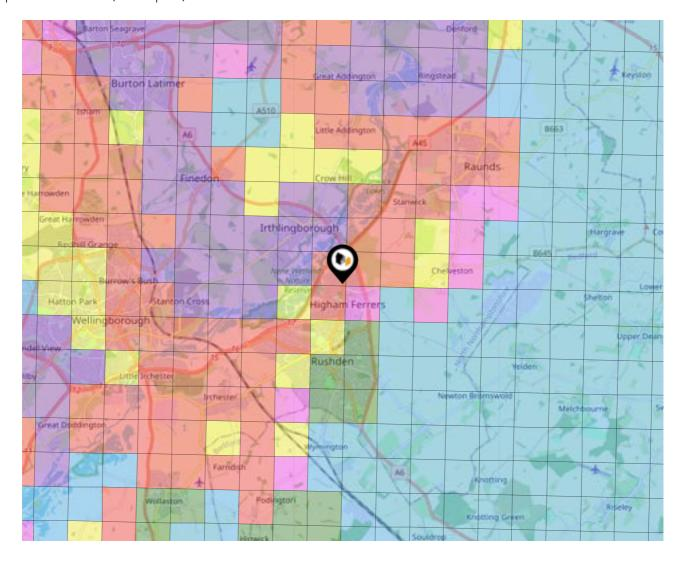
Nearby Cour	Nearby Council Wards			
1	Higham Ferrers Ward			
2	Rushden Pemberton West Ward			
3	Rushden South Ward			
4	Finedon Ward			
5	Irthlingborough Ward			
6	Raunds Ward			
7	Croyland and Swanspool Ward			
8	Hatton Park Ward			
9	Brickhill and Queensway Ward			
10	Irchester Ward			

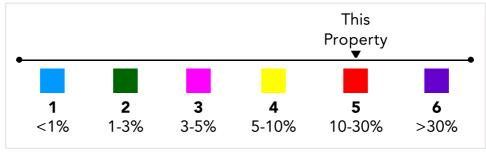
Environment Radon Gas



What is Radon?

Radon is a natural radioactive gas, which enters buildings from the ground. Exposure to high concentrations increases the risk of lung cancer. The UK Health Security Agency (UKHSA) recommends that radon levels should be reduced in homes where the annual average is at or above 200 becquerels per cubic metre (200 Bq/m3).







Environment **Soils & Clay**



Ground Composition for this Address (Surrounding square kilometer zone around property)

Carbon Content: VARIABLE(LOW) Soil Texture: CLAY TO LOAM

Parent Material Grain: ARGILLACEOUS Soil Depth: DEEP

Soil Group: HEAVY TO MEDIUM



Primary Classifications (Most Common Clay Types)

C/M Claystone / Mudstone

FPC,S Floodplain Clay, Sand / Gravel

FC,S Fluvial Clays & Silts

FC,S,G Fluvial Clays, Silts, Sands & Gravel

PM/EC Prequaternary Marine / Estuarine Clay / Silt

QM/EC Quaternary Marine / Estuarine Clay / Silt

RC Residual Clay

RC/LL Residual Clay & Loamy Loess

RC,S River Clay & Silt

RC,FS Riverine Clay & Floodplain Sands and Gravel
RC,FL Riverine Clay & Fluvial Sands and Gravel

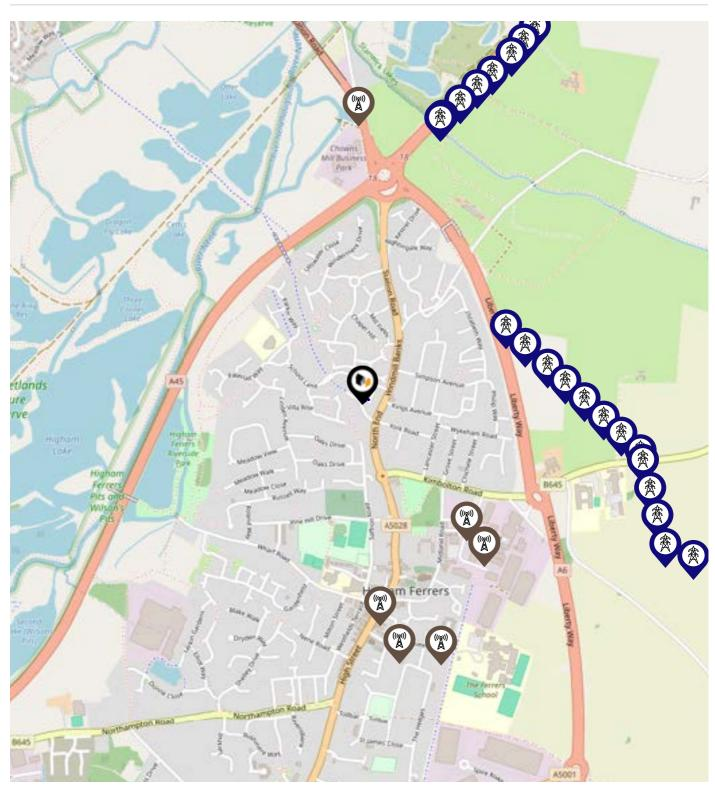
TC Terrace Clay

TC/LL Terrace Clay & Loamy Loess

Local Area

Masts & Pylons





Key:

Power Pylons

Communication Masts



Maps **Listed Buildings**



This map displays nearby listed buildings and protected structures, as well as their listed tier and distance from the target property...



Listed B	uildings in the local district	Grade	Distance
	1371871 - Numbers 5 And 7 (spring Cottage)	Grade II	0.0 miles
m ²	1371875 - Walnut Tree Farmhouse	Grade II	0.1 miles
m ³	1371909 - Outbuilding Approximately 5 Metres West Of South Range Of Chichele College	Grade II	0.3 miles
m 4	1191853 - 14, 16 And 16a, College Street	Grade II	0.3 miles
(m) (5)	1371908 - Chichele College, North Range And Attached Foundations	Grade I	0.3 miles
6	1191858 - Bottle Cottage	Grade II	0.3 miles
(m) ⁷⁾	1040350 - Chichele College, Perimeter Wall Gateway And Attached Foundations	Grade II	0.3 miles
(m) 8	1040390 - Chichele College, South And East Ranges And Atttached Foundations	Grade I	0.3 miles
(m) 9	1371887 - Peartree Cottage	Grade II	0.3 miles
(m) 10	1040349 - Chichele College, Group Of Foundations	Grade II	0.3 miles



Maps **Green Belt**



This map displays nearby areas that have been designated as Green Belt...



Nearby Green Belt Land

No data available.

Area **Schools**

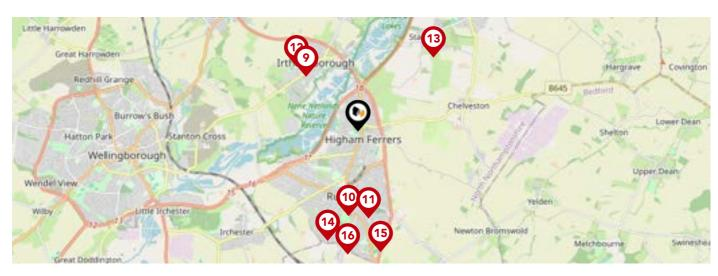




		Nursery	Primary	Secondary	College	Private
1	Henry Chichele Primary School Ofsted Rating: Requires improvement Pupils: 401 Distance:0.11		\checkmark			
2	Higham Ferrers Junior School Ofsted Rating: Requires improvement Pupils: 321 Distance: 0.29		\checkmark			
3	Higham Ferrers Nursery and Infant School Ofsted Rating: Good Pupils: 270 Distance: 0.42		\checkmark			
4	Chelveston Road School Ofsted Rating: Good Pupils: 92 Distance: 0.49			⊘		
5	The Ferrers School Ofsted Rating: Good Pupils: 928 Distance:0.67			\checkmark		
6	Rushden Academy Ofsted Rating: Good Pupils: 892 Distance:1.02			\checkmark		
7	Denfield Park Primary School Ofsted Rating: Good Pupils: 432 Distance:1.26		\checkmark	0		
8	Irthlingborough Junior School Ofsted Rating: Good Pupils: 358 Distance:1.3		igwidtharpoons			

Area **Schools**





		Nursery	Primary	Secondary	College	Private
9	Irthlingborough Nursery and Infant School Ofsted Rating: Good Pupils: 316 Distance:1.36		\checkmark			
100	Alfred Lord Tennyson School-2 sites (Tennyson Rd and Alfred St) Ofsted Rating: Requires improvement Pupils: 147 Distance:1.55		✓			
11)	Newton Road School Ofsted Rating: Requires improvement Pupils: 243 Distance:1.59		\checkmark			
12	Huxlow Academy Ofsted Rating: Not Rated Pupils: 854 Distance:1.63			\checkmark		
13	Stanwick Academy Ofsted Rating: Good Pupils: 199 Distance:1.9		\checkmark			
14	Whitefriars Primary School Ofsted Rating: Good Pupils: 411 Distance:2.07		\checkmark			
(15)	Rushden Primary Academy Ofsted Rating: Good Pupils: 389 Distance:2.23		\checkmark			
16)	South End Infant School Ofsted Rating: Good Pupils: 246 Distance: 2.25		▽			

Area

Transport (National)





National Rail Stations

Pin	Name	Distance
1	Wellingborough Rail Station	3.52 miles
2	Kettering Rail Station	8.07 miles
3	Corby Rail Station	12.85 miles



Trunk Roads/Motorways

Pin	Name	Distance
1	M1 J14	18.08 miles
2	M1 J13	19.73 miles
3	M1 J15	15.45 miles
4	A1(M) J13	14.75 miles
5	A1(M) J15	15.92 miles



Airports/Helipads

Pin	Name	Distance
1	Luton Airport	31.32 miles
2	Kidlington	45.04 miles
3	Baginton	37.4 miles
4	Stansted Airport	46.71 miles



Area

Transport (Local)



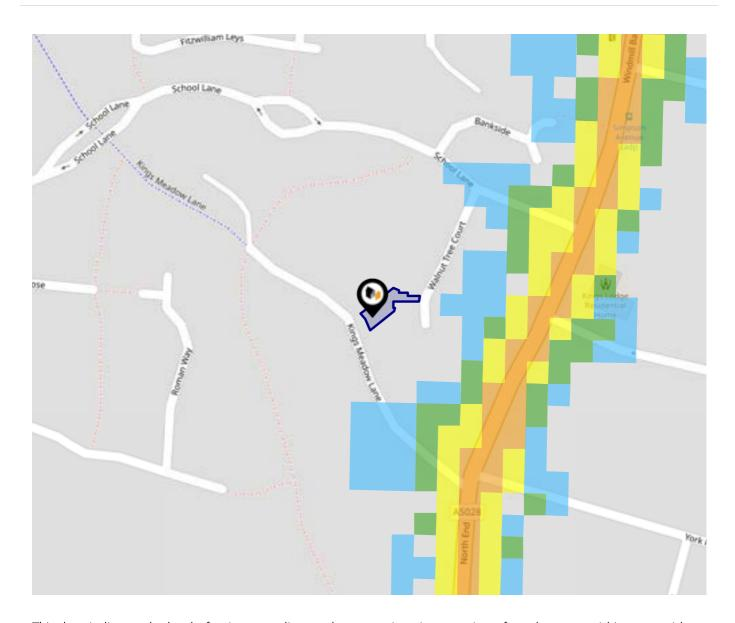


Bus Stops/Stations

Pin	Name	Distance
①	High Meadows Lane	0.08 miles
2	12 North End	0.1 miles
3	Simpson Avenue	0.1 miles
4	97 Oaks Drive	0.16 miles
5	Wykeham Road	0.17 miles

Local Area Road Noise





This data indicates the level of noise according to the strategic noise mapping of road sources within areas with a population of at least 100,000 people (agglomerations) and along major traffic routes. This indicates a 24 hour annual average noise level with separate weightings for the evening and night periods.

Noise levels are modelled on a 10m grid at a receptor height of 4m above ground, polygons are then produced by merging neighbouring cells within the following noise classes:

- 75.0+ dB
- 70.0-74.9 dB
- 65.0-69.9 dB
- 60.0-64.9 dB
- 55.0-59.9 dB

Henderson Connellan Data Quality

We are committed to comprehensive property data being made available upfront to make the home buying and selling process quicker, easier and cheaper. This is why we have partnered with Sprift, the UK's leading supplier of property-specific data.



Contains public sector information licensed under the Open Government License v3.0

The information contained within this report is for general information purposes only and to act as a guide to the best way to market your property for the asking price.

Sprift Technologies Ltd aggregate this data from a wide variety of sources and while we endeavour to keep the information up to date and correct, we make no representations or warranties of any kind, express or implied, about the completeness, accuracy, reliability, of the information or related graphics contained within this report for any purpose.

Any reliance you place on such information is therefore strictly at your own risk. In no event will we be liable for any loss or damage including without limitation, indirect or consequential loss or damage, or any loss or damage whatsoever arising from loss of data or profits arising out of, or in connection with, the use of this report.



Henderson Connellan

43 Nene Court Wellingborough Northamptonshire NN8 1LD 01933 829 222

Tom.cheshire@hendersonconnellan.co.uk www.hendersonconnellan.co.uk





















