











## **Your Property**

### **Colne Road**

Bluntisham, Huntingdon, PE28



### **Property Details**

Type of Home Detached

**Tenure** Freehold

Number of Bedrooms 5

Estimated

Title Number CB245436

Local Authority Huntingdonshire

Constituency -

Ward Holywell-cum-Needingworth

Council Tax Band F

Current Annual Charge - £3,524\*

\* May vary slightly for local parish council differences

#### **Mobile Coverage**

EE Okay O2 Good

Three Okay Vodafone Okay

#### **Estimated Broadband Speeds**

5Mb Basic 61Mb Superfast 1000Mb Ultrafast 1000Mb Overall

#### Flood Risk

**Very Low** – Each year, there is a chance of flooding of less than 1 in 1000 (0.1%)

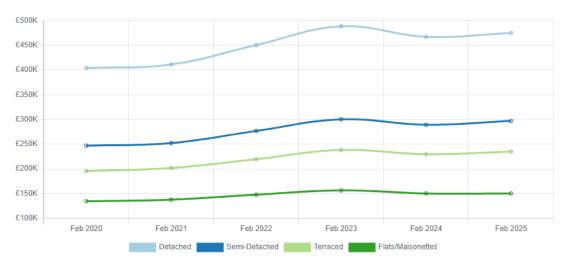
Katy Poore 07930019620 katy.poore@exp.uk.com

KATY POORE **e%p** uk

## **Your Area**

### **Average House Prices in the Huntingdonshire Local Authority**

Since 2020



£482,410

Average price for a Detached property in PE28

£512,993

Average price for a Detached property in England

12,515

Number of Detached properties in PE28

£47,050 18%

Average Price Change since 2020

£70,867 18%

**Detached Price Change** 

14278

**Number of Detached Transactions** 

## **Your Area**

### **Average House Prices in the Huntingdonshire Local Authority**

Last 12 Months



£387,552 25,093

Average price for property in PE28

Number of properties in PE28

£359,854

Average price for a property in England

Average Price Change Last 12 Months

£5,575 12%

£7,842 12%

**Detached Price Change** Last 12 Months

266

**Number of Detached Transactions** Last 12 Months

# **Local Sales Activity**



Wheatley Crescent

£260,000

Offers over

□ 0.24 km

□ 3 ♠ Detached



Wheatley Crescent

£290,000

Offers over

□ 0.26 km

□ 3 • Detached



The Sycamores £375,000 Offers over 如 0.31 km 用 4 n Detached



Wheatley Crescent

£325,000

Offers over

□ 0.24 km

□ 3 ♠ Other



Wheatley Crescent

£250,000

Offers over

□ 0.27 km

□ 2 • Other



The Hawthorns

£210,000

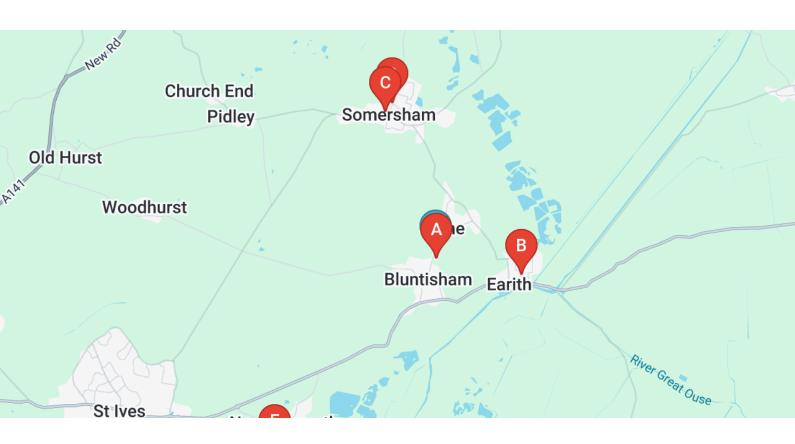
Offers over

□ 0.32 km

□ 2

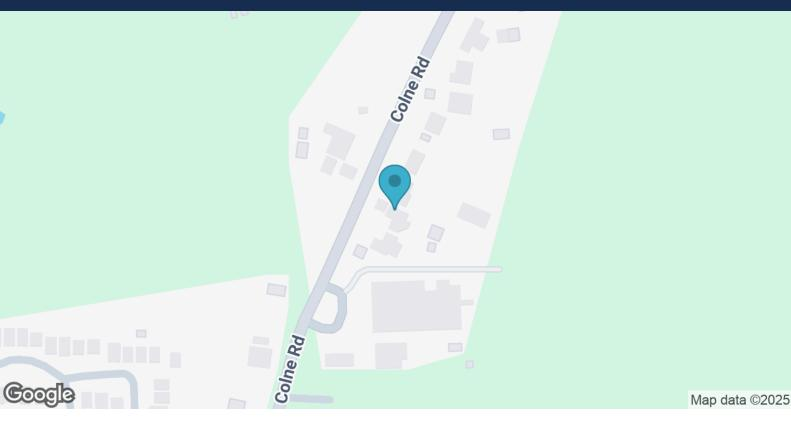
↑ Terraced

# **Nearby Schools**



NAME	POSTCODE	EDUCATION LEVEL	DISTANCE	RATING
St Helen's Primary School	PE28 3NY	Primary	58 metres	Good
B Earith Primary School	PE28 3QB	Primary	1.66 km	Good
Whitehall School	PE28 3EH	Independent, Nursery, Primary	2.86 km	Not rated
Somersham Primary School	PE28 3EU	Primary	2.97 km	Outstanding
Holywell CofE Primary School	PE27 4TF	Primary	4.73 km	Outstanding

# **Transport Links**



### **Nearest Motorway Junction**\*

NAME	DISTANCE
J14 of M11	14.44 km

### **Nearby Airports**\*

NAME	DISTANCE
Cambridge Airport	19.95 km

\*Details provided by Department for Transport