







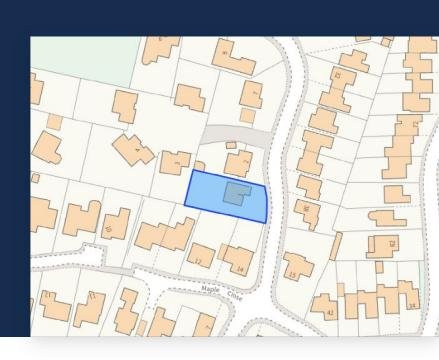




Your Property

The Sycamores

Bluntisham, Huntingdon, PE28



Property Details

Type of Home Detached

Tenure Freehold

Number of Bedrooms 4

Actual

Title Number CB140946

Local Authority Huntingdonshire

Constituency -

Ward Holywell-cum-Needingworth

Council Tax Band E

Current Annual Charge – £2,982*

* May vary slightly for local parish council differences

Mobile Coverage

EE

Okay O2

Three Good Vodafone Okay

Estimated Broadband Speeds

5Mb Basic 56Mb Superfast

1800Mb Ultrafast 1800Mb Overall

Flood Risk

Very Low – Each year, there is a chance of flooding of less than 1 in

1000 (0.1%)

Good

Your Area

Average House Prices in the Huntingdonshire Local Authority

Since 2020



£483,223

Average price for a Detached property in PE28

£512,869

Average price for a Detached property in England

12,515

Number of Detached properties in PE28

£47,050 18%

Average Price Change since 2020

£70,867 18%

Detached Price Change

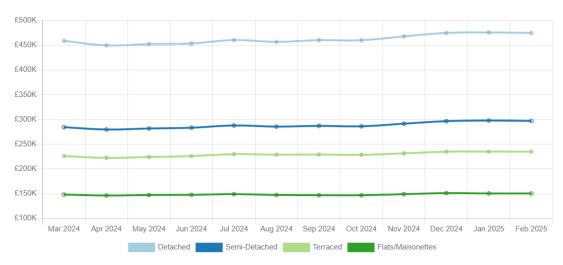
14278

Number of Detached Transactions

Your Area

Average House Prices in the Huntingdonshire Local Authority

Last 12 Months



£385,579 25,091

Average price for property in PE28

Number of properties in PE28

£359,840

Average price for a property in England

£5,575 12% Average Price Change

Last 12 Months

£7,842 12%

Detached Price Change Last 12 Months

271

Number of Detached Transactions Last 12 Months

Local Sales Activity



The Sycamores £425,000 Offers over 1 45 metres 四 5 ♠ Detached



The Sycamores £375,000 Offers over 🗯 70 metres ♠ Detached



Wheatley Crescent £290,000 Offers over 0.12 km



Wood End £400,000 Offers over 0.20 km



Offers over

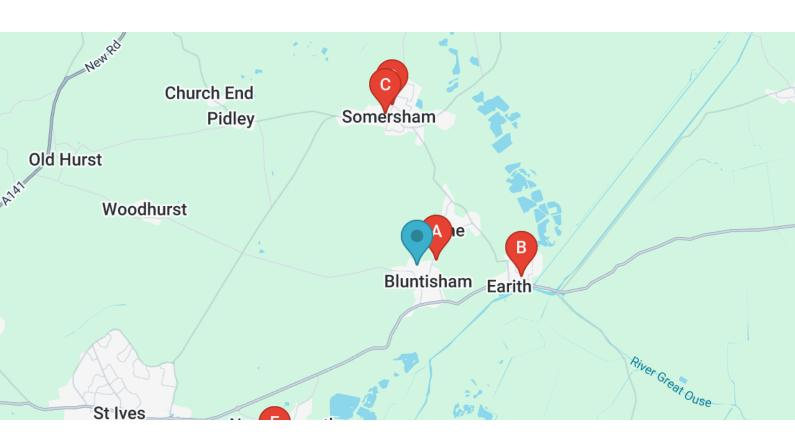


LISTED 7 MONTHS AGO

🗯 0.20 km

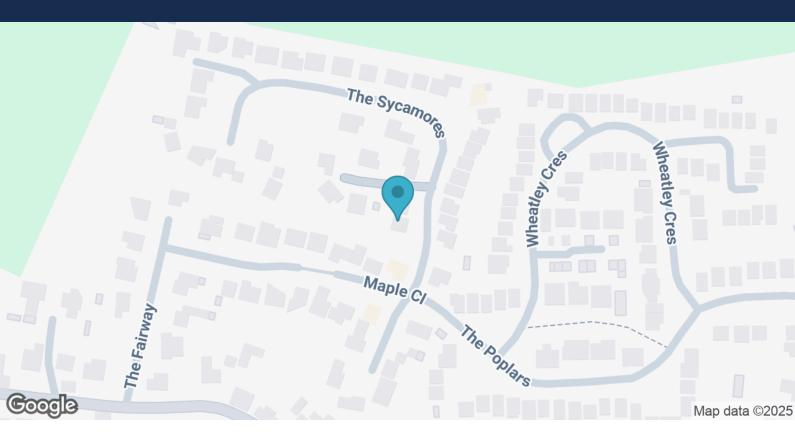
Offers over

Nearby Schools



NAME	POSTCODE	EDUCATION LEVEL	DISTANCE	RATING
A St Helen's Primary School	PE28 3NY	Primary	0.37 km	Good
B Earith Primary School	PE28 3QB	Primary	1.98 km	Good
Whitehall School	PE28 3EH	Independent, Nursery, Primary	2.90 km	Not rated
Somersham Primary School	PE28 3EU	Primary	3.04 km	Outstanding
Holywell CofE Primary School	PE27 4TF	Primary	4.40 km	Outstanding

Transport Links



Nearest Motorway Junction*

NAME	DISTANCE
J14 of M11	14.40 km

Nearby Airports*

NAME	DISTANCE
Cambridge Airport	20.03 km

*Details provided by Department for Transport

Your Agent

Katy Poore

Owner



Email Address

katy.poore@exp.uk.com

Mobile Number

07930019620

Office

99 Needingworth Road

St. Ives PE27 5JZ

07930019620

https://katypoore.exp.uk.com/

About Katy Poore

I've been in estate agency for nearly 20 years in the lovely town of St Ives and local villages.

With a humble approach and a focus on integrity, I've built a reputation for delivering great results for my clients.

Feel free to reach out anytime – I'm just a phone call (text or whatsapp whatever you prefer) away and always happy to help!

KATY POORE **Ē**X**p** uk

Disclaimer

All reasonable efforts have been made by Street Group to ensure the accuracy, validity and completeness of the enclosed information, with accuracy, validity and completeness neither warranted nor guaranteed. Street Group accepts zero liability for any and all losses or damages resulting from the data and information contained within this document.

Data and information displayed in the above Property Report has been aggregated from a number of data points by the Street Group Property Service and the Street Group Automated Valuation Model. The data and information contained is up-to-date as of the date of publication.

Data and information displayed within the Property Report does not constitute professional advice. Thoroughly discuss your options with a trained property expert before taking action. For a free and accurate valuation, please contact Katy Poore on 07930019620 or visit https://katypoore.exp.uk.com/. To opt out of future communication, contact Katy Poore.

Information produced by HM Land Registry. © Crown copyright and database rights 2022

The polygons (including the associated geometry, namely x, y co-ordinates) and UPRNs are subject to Crown and GeoPlace LLP copyright and database rights 2022 Ordnance Survey 100026316.