



# KFB: Key Facts For Buyers

A Guide to This Property & the Local Area **Tuesday 16<sup>th</sup> July 2024** 



**WICKHAM CLOSE, TADLEY, RG26** 

#### **Avocado Property**

07545 349240 ollie@avocadopropertyagents.co.uk www.avocadopropertyagents.co.uk





## Property **Overview**









#### **Property**

Type: Terraced

**Bedrooms:** 

Floor Area:  $807 \text{ ft}^2 / 75 \text{ m}^2$ 

Plot Area: 0.06 acres 1991-1995 Year Built: **Council Tax:** Band D **Annual Estimate:** £2,046 **Title Number:** HP275653 Tenure: Freehold

#### **Local Area**

**Local Authority:** Hampshire

**Conservation Area:** 

Flood Risk:

• Rivers & Seas

Surface Water

No

No Risk

Low

**Estimated Broadband Speeds** 

(Standard - Superfast - Ultrafast)

**12** mb/s

35 mb/s

mb/s





Satellite/Fibre TV Availability:



#### **Mobile Coverage:**

(based on calls indoors)





























# Property **EPC - Certificate**



	Wickham Close, RG26	Ene	ergy rating
	Valid until 28.11.2027		
Score	Energy rating	Current	Potential
92+	A		
81-91	В		82   B
69-80	C		
55-68	D	66   D	
39-54	E		
21-38	F		
1-20	G		

## Property **EPC - Additional Data**



#### **Additional EPC Data**

**Property Type:** House

**Build Form:** Detached

Marketed sale **Transaction Type:** 

**Energy Tariff:** Single

Main Fuel: Mains gas (not community)

Main Gas: Yes

Flat Top Storey: No

**Top Storey:** 

**Glazing Type:** Double glazing, unknown install date

**Previous Extension:** 1

**Open Fireplace:** 0

**Ventilation:** Natural

Walls: Cavity wall, filled cavity

Walls Energy: Good

**Roof:** Pitched, 100 mm loft insulation

**Roof Energy:** Average

Main Heating: Boiler and radiators, mains gas

**Main Heating Controls:** 

Programmer, room thermostat and TRVs

**Hot Water System:** From main system

**Hot Water Energy** 

**Efficiency:** 

Good

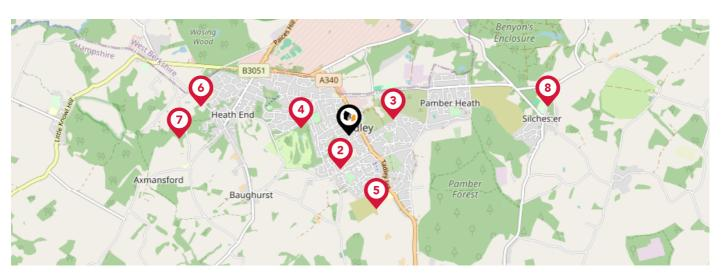
**Lighting:** Low energy lighting in 91% of fixed outlets

Floors: Solid, no insulation (assumed)

**Total Floor Area:**  $75 \, \text{m}^2$ 

# Area **Schools**

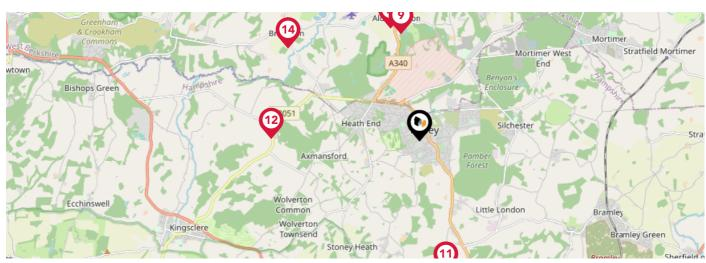




		Nursery	Primary	Secondary	College	Private
1	Bishopswood Infant School Ofsted Rating: Good   Pupils: 178   Distance:0.32		✓			
2	Bishopswood Junior School Ofsted Rating: Good   Pupils: 244   Distance:0.32		$\checkmark$			
3	Tadley Court School Ofsted Rating: Good   Pupils: 59   Distance: 0.43			$\checkmark$		
4	Burnham Copse Primary School Ofsted Rating: Good   Pupils: 302   Distance:0.45		<b>▽</b>			
5	Tadley Community Primary School Ofsted Rating: Good   Pupils: 304   Distance:0.73		<b>V</b>			
6	The Hurst Community College Ofsted Rating: Good   Pupils: 988   Distance:1.4			$\checkmark$		
7	Grantham Farm Montessori School Ofsted Rating: Good   Pupils: 33   Distance:1.58		<b>✓</b>			
8	Silchester Church of England Primary School Ofsted Rating: Good   Pupils: 208   Distance:1.86		$\checkmark$			

# Area **Schools**



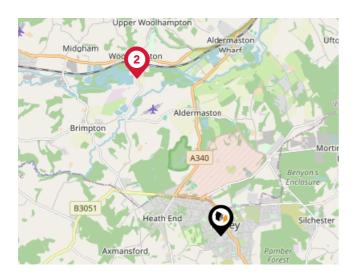


		Nursery	Primary	Secondary	College	Private
<b>9</b>	The Cedars School Ofsted Rating: Not Rated   Pupils: 37   Distance: 2.02		$\checkmark$			
10	Aldermaston C.E. Primary School Ofsted Rating: Requires Improvement   Pupils: 145   Distance: 2.15		$\checkmark$			
<b>11</b>	The Priory Primary School Ofsted Rating: Good   Pupils: 178   Distance: 2.48		$\checkmark$			
12	Ashford Hill Primary School Ofsted Rating: Inadequate   Pupils: 134   Distance: 2.75		$\checkmark$			
13	Padworth College Ofsted Rating: Not Rated   Pupils: 59   Distance:2.81			lacksquare		
14	Brimpton C.E. Primary School Ofsted Rating: Good   Pupils: 55   Distance: 2.97		$\checkmark$			
15	Alder Bridge School Ofsted Rating: Inadequate   Pupils: 64   Distance: 3.13			$\checkmark$		
16	Elstree School Ofsted Rating: Not Rated   Pupils: 219   Distance: 3.71			$\checkmark$		

### Area

## **Transport (National)**





#### National Rail Stations

Pin	Name	Distance
•	Midgham Rail Station	3.3 miles
2	Midgham Rail Station	3.31 miles
3	Midgham Rail Station	3.32 miles



### Trunk Roads/Motorways

Pin	Name	Distance
1	M4 J12	6.76 miles
2	M3 J6	7.3 miles
3	M3 J7	9.36 miles
4	M3 J8	10.03 miles
5	M4 J11	8.39 miles



### Airports/Helipads

Pin	Name	Distance
1	Southampton Airport	29.47 miles
2	Southampton Airport	29.47 miles
3	London Heathrow Airport Terminal 5	29.35 miles
4	London Heathrow Airport Terminal 3	30.43 miles



## Area

# **Transport (Local)**





### Bus Stops/Stations

Pin	Name	Distance
1	The Parade	0.06 miles
2	The Parade	0.08 miles
3	Silchester Road	0.2 miles
4	Mulfords Hill	0.17 miles
5	Silchester Road	0.23 miles



### **Local Connections**

Pin	Name	Distance
1	Wallingford (Cholsey & Wallingford Railway)	16.89 miles



# Avocado Property About Us





#### **Avocado Property**

We are proud to be different, we want to create a legacy as the business that positively disrupted the industry and challenged the estate agent status quo.

Our clients all get direct access to business partners who live locally and are part of their local community. We work with local businesses to help promote their companies free of charge and we give back to teachers, nurses and armed forces servicemen/women.

We are passionate about changing the industry, passionate about helping people move on to the next chapter in their lives and passionate about property.



# Agent **Disclaimer**



#### Important - Please Read

These particulars do not constitute any part of an offer or contract. All statements in these details are made without liability on the part of Avocado Property or the seller.

They should not be relied upon as a statement or representation of fact and, although believed to be correct, are not guaranteed and form no part of an offer or contract. Any intending buyers must satisfy themselves as to their correctness.

Please note that all appliances and heating systems are not tested by Avocado Property and therefore no warranties can be given as to their good working order.



# Avocado Property **Data Quality**

We are committed to comprehensive property data being made available upfront to make the home buying and selling process quicker, easier and cheaper. This is why we have partnered with Sprift, the UK's leading supplier of property-specific data.



## Contains public sector information licensed under the Open Government License v3.0

The information contained within this report is for general information purposes only and to act as a guide to the best way to market your property for the asking price.

Sprift Technologies Ltd aggregate this data from a wide variety of sources and while we endeavour to keep the information up to date and correct, we make no representations or warranties of any kind, express or implied, about the completeness, accuracy, reliability, of the information or related graphics contained within this report for any purpose.

Any reliance you place on such information is therefore strictly at your own risk. In no event will we be liable for any loss or damage including without limitation, indirect or consequential loss or damage, or any loss or damage whatsoever arising from loss of data or profits arising out of, or in connection with, the use of this report.



#### **Avocado Property**

07545 349240

ollie@avocadopropertyagents.co.uk www.avocadopropertyagents.co.uk





















