




See More Online

KFB: Key Facts For Buyers

A Guide to This Property & the Local Area **Tuesday 20th August 2024**



CHAPMAN DRIVE, BINFIELD, BRACKNELL, RG42

Avocado Property

07519 024 359 matt.m@avocadopropertyagents.co.uk www.avocadopropertyagents.co.uk





Property **Overview**





Property

Туре:	Terraced	Tenure:	Freehold	
Bedrooms:	2			
Floor Area:	882 ft ² / 82 m ²			
Plot Area:	0.04 acres			
Year Built :	2021			
Council Tax :	Band D			
Annual Estimate:	£2,051			
Title Number:	BK517670			

Local Area

Local Authority:	Bracknell forest
Conservation Area:	No
Flood Risk:	
 Rivers & Seas 	No Risk
 Surface Water 	Very Low

Estimated Broadband Speeds (Standard - Superfast - Ultrafast)

35

mb/s










Mobile Coverage: (based on calls indoors)



Satellite/Fibre TV Availability:





Property EPC - Certificate



	Binfield, RG42	Ene	ergy rating
	Valid until 24.05.2031		
Score	Energy rating	Current	Potential
92+	Α		96 A
81-91	B	84 B	
69-80	С		
55-68	D		
39-54	E		
21-38	F		
1-20	G		



Property EPC - Additional Data



Additional EPC Data

Property Type:	House
Build Form:	Semi-Detached
Transaction Type:	New dwelling
Energy Tariff:	Standard tariff
Main Fuel:	Gas: mains gas
Flat Top Storey:	No
Top Storey:	0
Previous Extension:	0
Open Fireplace:	0
Walls:	Average thermal transmittance 0.25 W/m-¦K
Walls Energy:	Very Good
Roof:	Average thermal transmittance 0.11 W/m-¦K
Roof Energy:	Very Good
Main Heating:	Boiler and radiators, mains gas
Main Heating Controls:	Time and temperature zone control
Hot Water System:	From main system
Hot Water Energy Efficiency:	Good
Lighting:	Low energy lighting in all fixed outlets
Floors:	Average thermal transmittance 0.11 W/m-¦K
Total Floor Area:	82 m ²



Area **Schools**



Winnersh Interchange Brsh Winnersh Interchange Winnersh Interchange	Forest Road Newell Green &
A329(M)	2 Temple Park
Emmbrook	B3018 Western- Industrial
FoxiHill	Coppid Beech Roundabour Beradmin XNay Coppid Beech Roundabour Beradmin XNay Coppid Beech Roundabour Beradmin XNay Area
Barkham wante	Jennett's A3095 Pork EasthampStead

		Nursery	Primary	Secondary	College	Private
	King's Academy Oakwood Ofsted Rating: Outstanding Pupils: 211 Distance:0.2					
2	Newbold School Ofsted Rating: Outstanding Pupils: 56 Distance:0.66					
3	Binfield Church of England Primary School Ofsted Rating: Good Pupils: 411 Distance:0.74					
4	Floreat Montague Park Primary School Ofsted Rating: Good Pupils: 463 Distance:0.82					
5	Cressex Lodge School Ofsted Rating: Good Pupils: 13 Distance:0.82			\checkmark		
ø	Foundry College Ofsted Rating: Good Pupils: 15 Distance:1.04			\checkmark		
Ø	King's Academy Binfield Ofsted Rating: Good Pupils: 1262 Distance:1.08			\checkmark		
8	Keep Hatch Primary School Ofsted Rating: Good Pupils: 440 Distance:1.12					



Area **Schools**



Winnersh Interchange	A329(M)		Temple Park	
Emmbrook	140	Coppid Beech Roundabout	Western Industrial	
FoxiHill	Tokingha 10 13	Coppid Beech Roundal	A STATE AS A CHINAS OF ANY ANY ANY	Bracknell Mart
kham patron south			Jennett's Pork 12	Easthampstead

		Nursery	Primary	Secondary	College	Private
?	All Saints Church of England Primary School Ofsted Rating: Good Pupils: 234 Distance:1.14					
10	St Crispin's School Ofsted Rating: Good Pupils: 1455 Distance:1.18					
	Meadow Vale Primary School Ofsted Rating: Good Pupils: 600 Distance:1.3					
12	Jennett's Park CofE Primary School Ofsted Rating: Good Pupils: 427 Distance:1.31					
13	Westende Junior School Ofsted Rating: Good Pupils: 236 Distance:1.31					
14	High Close School Ofsted Rating: Good Pupils: 85 Distance:1.37					
(15)	Wescott Infant School Ofsted Rating: Good Pupils: 143 Distance:1.37					
16	St Teresa's Catholic Academy Ofsted Rating: Good Pupils: 341 Distance:1.44					

Area Transport (National)





National Rail Stations

Pin	Name	Distance
	Wokingham Rail Station	1.99 miles
2	Bracknell Rail Station	1.99 miles
3	Martins Heron Rail Station	3.24 miles



Trunk Roads/Motorways

Pin	Name	Distance
	M4 J10	2.61 miles
2	A404(M) J9	7.1 miles
3	A404(M) J9A	6.72 miles
4	M3 J4	7.28 miles
5	M3 J4A	8.02 miles



Airports/Helipads

Pin	Name	Distance
•	London Heathrow Airport Terminal 5	13.83 miles
2	London Heathrow Airport Terminal 3	14.92 miles
3	London Heathrow Airport Terminal 2	15.36 miles
4	London Heathrow Airport Terminal 4	15.36 miles



Area Transport (Local)





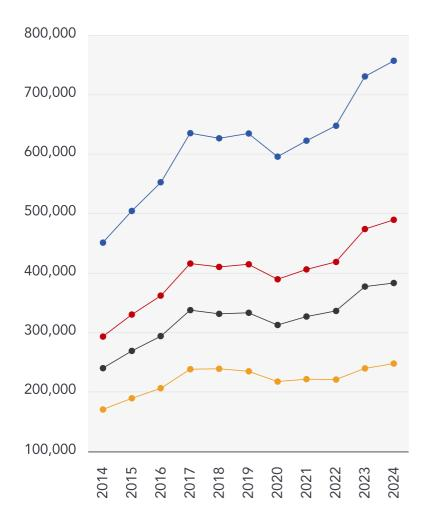
Bus Stops/Stations

Pin	Name	Distance
	Coppid Beech Hill	0.27 miles
2	Coppid Beech Park & Ride	0.39 miles
3	Keephatch Gardens	0.46 miles
4	Merydene Court	0.37 miles
5	Travelodge	0.47 miles



Market House Price Statistics





10 Year History of Average House Prices by Property Type in RG42

Detached

+67.78%

Semi-Detached

+66.97%

Terraced

+59.63%

Flat

+45.31%



Avocado Property **About Us**





Avocado Property

We are proud to be different, we want to create a legacy as the business that positively disrupted the industry and challenged the estate agent status quo.

Our clients all get direct access to business partners who live locally and are part of their local community. We work with local businesses to help promote their companies free of charge and we give back to teachers, nurses and armed forces servicemen/women.

We are passionate about changing the industry, passionate about helping people move on to the next chapter in their lives and passionate about property.



Avocado Property Data Quality

We are committed to comprehensive property data being made available upfront to make the home buying and selling process quicker, easier and cheaper. This is why we have partnered with Sprift, the UK's leading supplier of propertyspecific data.



Contains public sector information licensed under the Open Government License v3.0

The information contained within this report is for general information purposes only and to act as a guide to the best way to market your property for the asking price.

Sprift Technologies Ltd aggregate this data from a wide variety of sources and while we endeavour to keep the information up to date and correct, we make no representations or warranties of any kind, express or implied, about the completeness, accuracy, reliability, of the information or related graphics contained within this report for any purpose.

Any reliance you place on such information is therefore strictly at your own risk. In no event will we be liable for any loss or damage including without limitation, indirect or consequential loss or damage, or any loss or damage whatsoever arising from loss of data or profits arising out of, or in connection with, the use of this report.

