



See More Online

## KFB: Key Facts For Buyers

A Guide to This Property & the Local Area

Friday 09<sup>th</sup> August 2024



### TRUSSELL ROAD, WARFIELD, BRACKNELL, RG42

#### **Avocado Property**

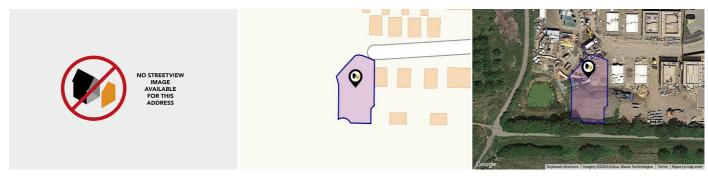
07519 024 359 matt.m@avocadopropertyagents.co.uk www.avocadopropertyagents.co.uk





### Property **Overview**





#### **Property**

Detached Type:

Floor Area: 1,969 ft<sup>2</sup> / 183 m<sup>2</sup>

Plot Area: 0.13 acres Year Built: 2020 **Title Number:** BK530831

#### **Local Area**

**Local Authority: Conservation Area:** 

Flood Risk:

• Rivers & Seas

Surface Water

Bracknell forest

No

No Risk

Very Low

**Estimated Broadband Speeds** 

(Standard - Superfast - Ultrafast)

8 mb/s

Tenure:

80

1000

Freehold

mb/s

mb/s







#### **Mobile Coverage:**

(based on calls indoors)











Satellite/Fibre TV Availability:



















# Property **EPC - Certificate**



	Warfield, RG42	End	ergy rating
	Valid until 12.06.2032		
Score	Energy rating	Current	Potential
92+	A	93   A	94   A
81-91	В		
69-80	C		
55-68	D		
39-54	E		
21-38	F		
1-20	G		

## Property **EPC - Additional Data**



#### **Additional EPC Data**

Property Type: House

Build Form: Detached

**Transaction Type:** New dwelling

**Energy Tariff:** Standard tariff

Main Fuel: Gas: mains gas

Flat Top Storey: No

**Top Storey:** 0

**Previous Extension:** 0

**Open Fireplace:** 0

Walls: Average thermal transmittance 0.23 W/m-¦K

Walls Energy: Very Good

**Roof:** Average thermal transmittance 0.15 W/m-¦K

Time and temperature zone control

Roof Energy: Good

**Main Heating:** Boiler and radiators, mains gas

Main Heating Controls:

Controls:

**Hot Water System:** From main system

**Hot Water Energy** 

Efficiency:

Good

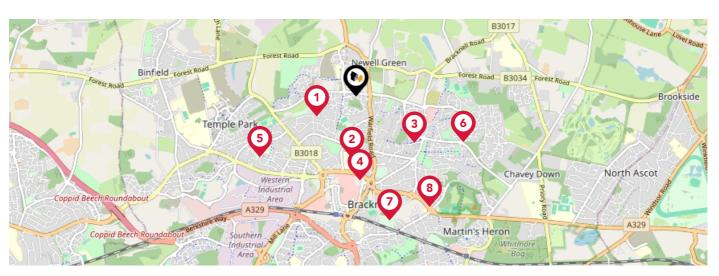
**Lighting:** Low energy lighting in all fixed outlets

Floors: Average thermal transmittance 0.18 W/m-¦K

**Total Floor Area:** 183 m<sup>2</sup>

# Area **Schools**





		Nursery	Primary	Secondary	College	Private
1	Kennel Lane School Ofsted Rating: Good   Pupils:0   Distance:0.41					
2	Sandy Lane Primary School Ofsted Rating: Good   Pupils: 450   Distance:0.57		$\overline{\mathbf{v}}$	0		
3	Warfield Church of England Primary School Ofsted Rating: Good   Pupils: 452   Distance:0.69		$\checkmark$	0		
4	Garth Hill College Ofsted Rating: Good   Pupils: 1476   Distance:0.78			$\checkmark$		
5	Meadow Vale Primary School Ofsted Rating: Good   Pupils: 600   Distance:1.05		<b>✓</b>			
6	Whitegrove Primary School Ofsted Rating: Good   Pupils: 421   Distance: 1.08		<b>V</b>			
7	St Joseph's Catholic Primary School, Bracknell Ofsted Rating: Good   Pupils: 209   Distance:1.19		<b>✓</b>			
8	Holly Spring Primary School Ofsted Rating: Good   Pupils: 642   Distance:1.23		$\checkmark$			

# Area **Schools**





		Nursery	Primary	Secondary	College	Private
9	King's Academy Binfield Ofsted Rating: Good   Pupils: 1262   Distance:1.37		$\checkmark$			
10	Ranelagh School Ofsted Rating: Outstanding   Pupils: 1062   Distance:1.39			$\checkmark$		
<b>11</b>	Lambrook School Ofsted Rating: Not Rated   Pupils: 630   Distance:1.46			$\checkmark$		
12	Newbold School Ofsted Rating: Outstanding   Pupils: 56   Distance:1.68		$\checkmark$			
13	Winkfield St Mary's CofE Primary School Ofsted Rating: Good   Pupils: 198   Distance:1.69		$\checkmark$			
14)	The Brakenhale School Ofsted Rating: Good   Pupils: 1148   Distance:1.69			$\checkmark$		
15)	Cressex Lodge School Ofsted Rating: Good   Pupils: 13   Distance: 1.74			$\checkmark$		
16	Wildridings Primary School Ofsted Rating: Good   Pupils: 428   Distance:1.78		$\checkmark$			

### Area

### **Transport (National)**





#### National Rail Stations

Pin	Name	Distance
•	Bracknell Rail Station	1.25 miles
2	Martins Heron Rail Station	1.92 miles
3	Ascot Rail Station	3.54 miles



#### Trunk Roads/Motorways

Pin	Name	Distance	
1	M4 J8	4.95 miles	
2	A404(M) J9A	5.31 miles	
3	A404(M) J9	6.12 miles	
4	M3 J3	5.94 miles	
5	M4 J10	4.59 miles	



#### Airports/Helipads

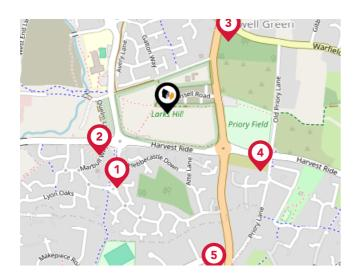
Pin	Name	Distance
1	London Heathrow Airport Terminal 5	11.53 miles
2	London Heathrow Airport Terminal 3	12.63 miles
3	London Heathrow Airport	13.07 miles
4	London Heathrow Airport Terminal 2	13.07 miles



### Area

## **Transport (Local)**





### Bus Stops/Stations

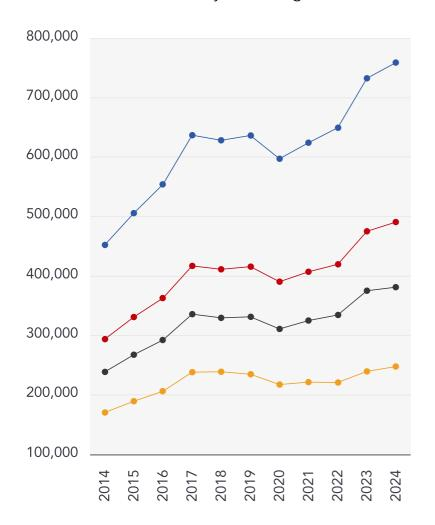
Pin	Name	Distance	
1	Piggy Wood	0.21 miles	
2	Newport Drive	0.18 miles	
3	Plough & Harrow	0.22 miles	
4	Priory Lane	0.25 miles	
5	Warfield Road	0.39 miles	



# Market **House Price Statistics**



### 10 Year History of Average House Prices by Property Type in RG42





## Avocado Property About Us





#### **Avocado Property**

We are proud to be different, we want to create a legacy as the business that positively disrupted the industry and challenged the estate agent status quo.

Our clients all get direct access to business partners who live locally and are part of their local community. We work with local businesses to help promote their companies free of charge and we give back to teachers, nurses and armed forces servicemen/women.

We are passionate about changing the industry, passionate about helping people move on to the next chapter in their lives and passionate about property.



# Avocado Property **Data Quality**

We are committed to comprehensive property data being made available upfront to make the home buying and selling process quicker, easier and cheaper. This is why we have partnered with Sprift, the UK's leading supplier of property-specific data.



## Contains public sector information licensed under the Open Government License v3.0

The information contained within this report is for general information purposes only and to act as a guide to the best way to market your property for the asking price.

Sprift Technologies Ltd aggregate this data from a wide variety of sources and while we endeavour to keep the information up to date and correct, we make no representations or warranties of any kind, express or implied, about the completeness, accuracy, reliability, of the information or related graphics contained within this report for any purpose.

Any reliance you place on such information is therefore strictly at your own risk. In no event will we be liable for any loss or damage including without limitation, indirect or consequential loss or damage, or any loss or damage whatsoever arising from loss of data or profits arising out of, or in connection with, the use of this report.



#### **Avocado Property**

07519 024 359

matt.m@avocadopropertyagents.co.uk www.avocadopropertyagents.co.uk





















