




See More Online

KFB: Key Facts For Buyers

A Guide to This Property & the Local Area

Tuesday 21st January 2025



STAG WALK, BINFIELD, BRACKNELL, RG42

Avocado Property

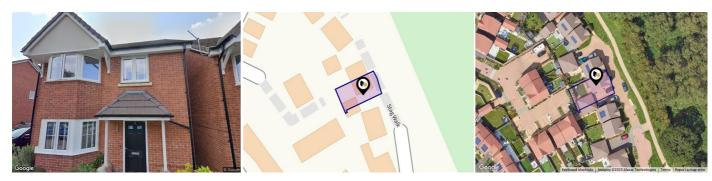
07519 024 359 matt.m@avocadopropertyagents.co.uk www.avocadopropertyagents.co.uk





Property **Overview**





Property

Туре:	Detached	Tenure:	Freehold	
Bedrooms:	4			
Floor Area:	1,194 ft ² / 111 m ²			
Plot Area:	0.06 acres			
Council Tax :	Band E			
Annual Estimate:	£2,507			
Title Number:	BK521556			

Local Area

L	Local Authority:		
Conservation Area:			
Flood Risk:			
•	Rivers & Seas		

- Surface Water
- No Risk Very Low

No

Bracknell forest

Estimated Broadband Speeds (Standard - Superfast - Ultrafast)

31

mb/s

-


5 mb/s



7



(based on calls indoors)



Satellite/Fibre TV Availability:





Property EPC - Certificate



	Stag Walk, Binfield, RG42	Ene	ergy rating
	Valid until 01.07.2030		
Score	Energy rating	Current	Potential
92+	Α		94 A
81-91	B	84 B	
69-80	С		
55-68	D		
39-54	E		
21-38	F		
1-20	G		



Property EPC - Additional Data



Additional EPC Data

Property Type:	House
Build Form:	Detached
Transaction Type:	New dwelling
Energy Tariff:	Standard tariff
Main Fuel:	Mains gas - this is for backwards compatibility only and should not be used
Flat Top Storey:	No
Top Storey:	0
Previous Extension:	0
Open Fireplace:	0
Walls:	Average thermal transmittance 0.25 W/m-¦K
Walls Energy:	Very Good
Roof:	Average thermal transmittance 0.11 W/m-¦K
Roof Energy:	Very Good
Main Heating:	Boiler and radiators, mains gas
Main Heating Controls:	Time and temperature zone control
Hot Water System:	From main system
Hot Water Energy Efficiency:	Good
Lighting:	Low energy lighting in all fixed outlets
Floors:	Average thermal transmittance 0.11 W/m-¦K
Total Floor Area:	111 m ²



Area **Schools**



Winnersh Winnersh Winnersh TO A329(M)	Forest Road Forest Road Temple Park
Emmbrook 2	2 Balanterina Industrial
x Hill nn soat	Coppid Beech Roundabout 5 Lennett S Park A329 A329 Bracknell Martin's Asop Easthampistead

		Nursery	Primary	Secondary	College	Private
•	King's Academy Oakwood Ofsted Rating: Outstanding Pupils: 211 Distance:0.12					
2	Newbold School Ofsted Rating: Outstanding Pupils: 56 Distance:0.6					
3	Binfield Church of England Primary School Ofsted Rating: Good Pupils: 411 Distance:0.76					
4	Cressex Lodge School Ofsted Rating: Good Pupils: 13 Distance:0.81					
5	Floreat Montague Park Primary School Ofsted Rating: Good Pupils: 463 Distance:0.84					
ø	King's Academy Binfield Ofsted Rating: Good Pupils: 1262 Distance:1.04					
Ø	Foundry College Ofsted Rating: Good Pupils: 15 Distance:1.15					
8	Meadow Vale Primary School Ofsted Rating: Good Pupils: 600 Distance:1.21		 Image: A start of the start of			



Area **Schools**



Eminbrook	00	Coppid Beech Roundabout		B Western Industrial Area A329	3018 Bracknell
Fox/Hill Barkham	Wokingha 12	Coppid Beech Roundab	Jennett's Park	Southern state Industrial Area A3095	Easthampstead
ham astronom a start of the sta			() () () () () () () () () () () () () (Birch Hill

		Nursery	Primary	Secondary	College	Private
9	Jennett's Park CofE Primary School Ofsted Rating: Good Pupils: 427 Distance:1.21					
10	Keep Hatch Primary School Ofsted Rating: Good Pupils: 440 Distance:1.23					
(1)	All Saints Church of England Primary School Ofsted Rating: Good Pupils: 234 Distance:1.24					
12	St Crispin's School Ofsted Rating: Good Pupils: 1455 Distance:1.26					
13	Westende Junior School Ofsted Rating: Good Pupils: 236 Distance:1.4					
•	King's Academy Easthampstead Park Ofsted Rating: Good Pupils: 976 Distance:1.42					
(15)	Wescott Infant School Ofsted Rating: Good Pupils: 143 Distance:1.46					
16	High Close School Ofsted Rating: Good Pupils: 85 Distance:1.48					



Area Transport (National)





National Rail Stations

Pin	Name	Distance
	Bracknell Rail Station	1.88 miles
2	Wokingham Rail Station	2.09 miles
3	Martins Heron Rail Station	3.12 miles



Trunk Roads/Motorways

Pin	Name	Distance
1	M4 J10	2.73 miles
2	A404(M) J9	7.13 miles
3	A404(M) J9A	6.72 miles
4	M3 J4	7.2 miles
5	M4 J8	6.65 miles



Airports/Helipads

Pin	Name	Distance
	Heathrow Airport	15.27 miles
2	Heathrow Airport Terminal 4	15.26 miles
3	Kidlington	36.2 miles
4	Gatwick Airport	32.13 miles



Area Transport (Local)





Bus Stops/Stations

Pin	Name	Distance
1	Coppid Beech Hill	0.18 miles
2	Merydene Court	0.25 miles
3	Travelodge	0.37 miles
4	Ski Centre	0.4 miles
5	Springfield Road	0.41 miles



Ferry Terminals

Pin	Name	Distance
	Shepperton Ferry Landing	14.78 miles
2	Weybridge Ferry Landing	14.81 miles
3	Moulsey - Hurst Park Ferry Landing	18.64 miles



Avocado Property **About Us**





Avocado Property

We are proud to be different, we want to create a legacy as the business that positively disrupted the industry and challenged the estate agent status quo.

Our clients all get direct access to business partners who live locally and are part of their local community. We work with local businesses to help promote their companies free of charge and we give back to teachers, nurses and armed forces servicemen/women.

We are passionate about changing the industry, passionate about helping people move on to the next chapter in their lives and passionate about property.



Avocado Property Data Quality

We are committed to comprehensive property data being made available upfront to make the home buying and selling process quicker, easier and cheaper. This is why we have partnered with Sprift, the UK's leading supplier of propertyspecific data.



Contains public sector information licensed under the Open Government License v3.0

The information contained within this report is for general information purposes only and to act as a guide to the best way to market your property for the asking price.

Sprift Technologies Ltd aggregate this data from a wide variety of sources and while we endeavour to keep the information up to date and correct, we make no representations or warranties of any kind, express or implied, about the completeness, accuracy, reliability, of the information or related graphics contained within this report for any purpose.

Any reliance you place on such information is therefore strictly at your own risk. In no event will we be liable for any loss or damage including without limitation, indirect or consequential loss or damage, or any loss or damage whatsoever arising from loss of data or profits arising out of, or in connection with, the use of this report.

