



KFB: Key Facts For Buyers

A Guide to This Property & the Local Area

Sunday 29th December 2024



MANOR ROAD, CHELLASTON, DERBY, DE73

Avocado Property

07538 298 911 clint@avocadopropertyagents.co.uk www.avocadopropertyagents.co.uk





Property **Overview**



street-view-image

os-zoom-map

goolg-street-view

Property

Type: Detached

Bedrooms:

Floor Area: 1,851 ft² / 172 m²

Plot Area: 0.13 acres 1991-1995 Year Built: **Council Tax:** Band E £2,576 **Annual Estimate: Title Number:** DY241531

Tenure: Freehold

Local Area

Local Authority: Derby city **Conservation Area:** No

Flood Risk:

• Rivers & Seas

Surface Water

No Risk

Very Low

Estimated Broadband Speeds

(Standard - Superfast - Ultrafast)

19 mb/s

80 mb/s 1000





Satellite/Fibre TV Availability:



Mobile Coverage:

(based on calls indoors)





























Property **EPC - Certificate**



			Ene	ergy rating
	Valid un	til 23.01.2034		
Score	Energy rating		Current	Potential
92+	A			
81-91	В			84 B
69-80	C		77 C	
55-68	D			
39-54	E			
21-38		F		
1-20		G		

Property **EPC - Additional Data**



Additional EPC Data

Property Type: Detached house

Flat Top Storey: No

Top Storey: 0

Previous Extension: 0

Open Fireplace: 0

Walls: Cavity wall filled cavity

Walls Energy: Good

Roof: Pitched 300 mm loft insulation

Roof Energy: Very good

Main Heating: Boiler and radiators mains gas

Main Heating Controls:

Programmer room thermostat and TRVs

Hot Water System: From main system

Hot Water Energy

Efficiency:

Good

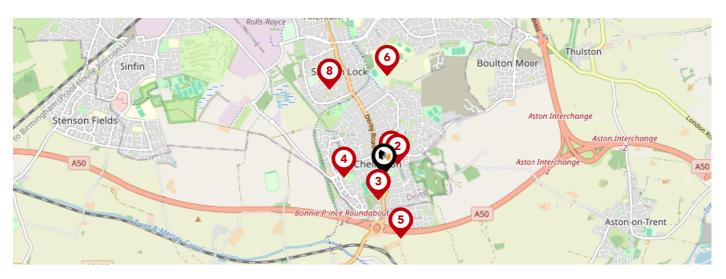
Lighting: Low energy lighting in all fixed outlets

Floors: Solid insulated

Total Floor Area: 172 m²

Area **Schools**

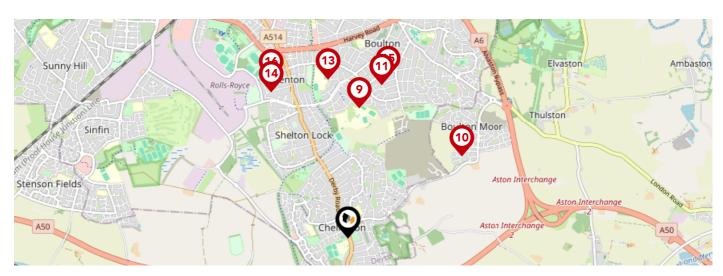




		Nursery	Primary	Secondary	College	Private
1	Chellaston Junior School Ofsted Rating: Good Pupils: 485 Distance: 0.13		✓			
2	Chellaston Infant School Ofsted Rating: Good Pupils: 254 Distance: 0.15		✓			
3	Chellaston Academy Ofsted Rating: Good Pupils: 1807 Distance:0.23			\checkmark		
4	Homefields Primary School Ofsted Rating: Good Pupils: 345 Distance:0.36		V			
5	Chellaston Fields Spencer Academy Ofsted Rating: Good Pupils: 140 Distance:0.59		▽			
6	Noel-Baker Academy Ofsted Rating: Good Pupils: 1143 Distance:0.88			\checkmark		
7	Shelton Junior School Ofsted Rating: Good Pupils: 290 Distance: 0.91		✓			
8	Shelton Infant School Ofsted Rating: Good Pupils: 219 Distance: 0.91		▽			

Area **Schools**



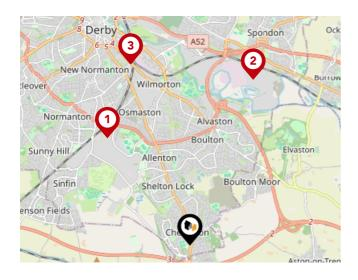


		Nursery	Primary	Secondary	College	Private
9	St Martins School Ofsted Rating: Outstanding Pupils: 230 Distance:1.17			✓		
10	Clover Leys Spencer Academy Ofsted Rating: Not Rated Pupils: 75 Distance: 1.25		✓			
11)	Oakwood Junior School Ofsted Rating: Good Pupils: 355 Distance:1.4		\checkmark			
12	Landau Forte Academy Moorhead Ofsted Rating: Requires improvement Pupils: 197 Distance:1.43		\checkmark			
13	Alvaston Moor Academy Ofsted Rating: Requires improvement Pupils: 880 Distance:1.43			\checkmark		
14	Allenton Primary School Ofsted Rating: Good Pupils: 327 Distance: 1.48		✓			
15)	Oakwood Infant and Nursery School Ofsted Rating: Good Pupils: 311 Distance:1.49		✓			
16)	Lord Street Nursery School Ofsted Rating: Good Pupils: 65 Distance:1.57	\checkmark				

Area

Transport (National)





National Rail Stations

Pin	Name	Distance
•	Peartree Rail Station	2.42 miles
2	Spondon Rail Station	3.17 miles
3	Derby Rail Station	3.4 miles



Trunk Roads/Motorways

Pin	Name	Distance
1	M1 J24A	5.78 miles
2	M1 J23A	6.56 miles
3	M1 J24	6.21 miles
4	M1 J25	6.6 miles
5	M42 J11	13.28 miles



Airports/Helipads

Pin	Name	Distance
•	East Mids Airport	5.43 miles
2	Baginton	34.73 miles
3	Birmingham Airport	31.31 miles
4	Finningley	45.85 miles



Area

Transport (Local)





Bus Stops/Stations

Pin	Name	Distance
(High Street	0.04 miles
2	Junior School	0.12 miles
3	Parkgate	0.09 miles
4	School Lane	0.1 miles
5	Parkgate	0.12 miles



Local Connections

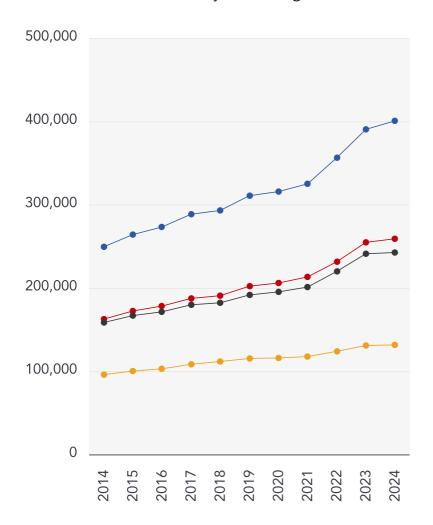
Pin	Name	Distance
1	Duffield (Ecclesbourne Valley Railway)	8.45 miles
2	Tram Park & Ride	8.08 miles
3	Toton Lane Tram Stop	8.08 miles

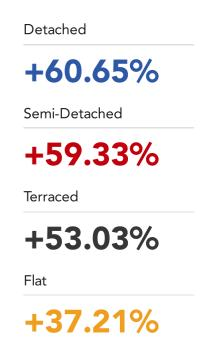


Market **House Price Statistics**



10 Year History of Average House Prices by Property Type in DE73





Avocado Property About Us





Avocado Property

We are proud to be different, we want to create a legacy as the business that positively disrupted the industry and challenged the estate agent status quo.

Our clients all get direct access to business partners who live locally and are part of their local community. We work with local businesses to help promote their companies free of charge and we give back to teachers, nurses and armed forces servicemen/women.

We are passionate about changing the industry, passionate about helping people move on to the next chapter in their lives and passionate about property.



Avocado Property **Data Quality**

We are committed to comprehensive property data being made available upfront to make the home buying and selling process quicker, easier and cheaper. This is why we have partnered with Sprift, the UK's leading supplier of property-specific data.



Contains public sector information licensed under the Open Government License v3.0

The information contained within this report is for general information purposes only and to act as a guide to the best way to market your property for the asking price.

Sprift Technologies Ltd aggregate this data from a wide variety of sources and while we endeavour to keep the information up to date and correct, we make no representations or warranties of any kind, express or implied, about the completeness, accuracy, reliability, of the information or related graphics contained within this report for any purpose.

Any reliance you place on such information is therefore strictly at your own risk. In no event will we be liable for any loss or damage including without limitation, indirect or consequential loss or damage, or any loss or damage whatsoever arising from loss of data or profits arising out of, or in connection with, the use of this report.



Avocado Property

07538 298 911

clint@avocadopropertyagents.co.uk www.avocadopropertyagents.co.uk





















