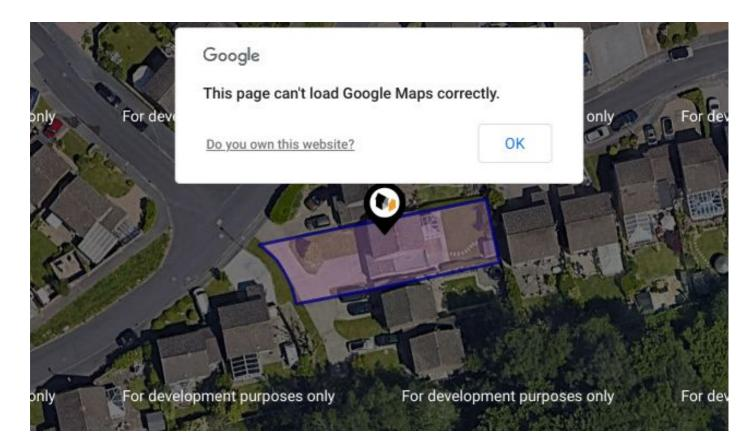




See More Online

KFB: Key Facts For Buyers

A Guide to This Property & the Local Area Wednesday 02nd October 2024



BYERLEY WAY, CRAWLEY, RH10

Avocado Property

07545 349240

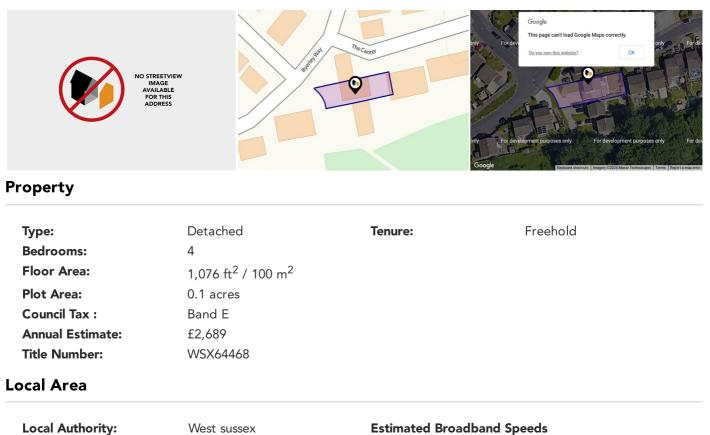
ollie@avocadopropertyagents.co.uk www.avocadopropertyagents.co.uk





Property **Overview**





Local Authority:	West sus
Conservation Area:	No
Flood Risk:	
 Rivers & Seas 	No Risk
 Surface Water 	High

Estimated Broadband Speeds (Standard - Superfast - Ultrafast)

71

mb/s





7





Mobile Coverage: (based on calls indoors)



Satellite/Fibre TV Availability:



Property EPC - Certificate



	CRAWLEY, RH10	Ene	ergy rating
	Valid until 27.09.2034		
Score	Energy rating	Current	Potential
92+	Α		
81-91	B		82 B
69-80	С		
55-68	D	67 D	
39-54	E		
21-38	F		
1-20	G		



Property EPC - Additional Data



Additional EPC Data

Property Type:	Detached house	
Walls:	Timber frame, as built, insulated (assumed)	
Walls Energy:	Good	
Roof:	Pitched, 300 mm loft insulation	
Roof Energy:	Very good	
Window:	Fully double glazed	
Window Energy:	Average	
Main Heating:	Warm air, mains gas	
Main Heating Energy:	Good	
Main Heating Controls:	Programmer and room thermostat	
Main Heating Controls Energy:	Average	
Hot Water System:	From main system, no cylinder thermostat	
Hot Water Energy Efficiency:	Average	
Lighting:	Low energy lighting in all fixed outlets	
Lighting Energy:	Very good	
Floors:	Suspended, no insulation (assumed)	
Secondary Heating:	None	
Total Floor Area:	100 m ²	



Area **Schools**



		Bige Wood Copthorne Control Read A264
A Contraction	Manor Royal	Crowley control of the Control of
Langley Green		3 1
Ifield	Northgate	Pound Hill O
West Green	Three Bridges	Horsepasture Wood
West	Crawley Furnace Green	Worth Balcombe Road

		Nursery	Primary	Secondary	College	Private
•	Pound Hill Junior School, Crawley Ofsted Rating: Good Pupils: 357 Distance:0.51					
2	Pound Hill Infant Academy Ofsted Rating: Outstanding Pupils: 270 Distance:0.51					
3	Milton Mount Primary School Ofsted Rating: Good Pupils: 618 Distance:0.65					
4	Serenity School Crawley Ofsted Rating: Good Pupils: 109 Distance:0.84			\checkmark		
5	Maidenbower Junior School Ofsted Rating: Good Pupils: 570 Distance:0.95		\checkmark			
6	Maidenbower Infant School and Nursery Ofsted Rating: Requires improvement Pupils: 251 Distance:0.95					
Ø	Hazelwick School Ofsted Rating: Outstanding Pupils: 1883 Distance:1.07					
8	Forge Wood Primary School Ofsted Rating: Outstanding Pupils: 390 Distance:1.18					

Area **Schools**



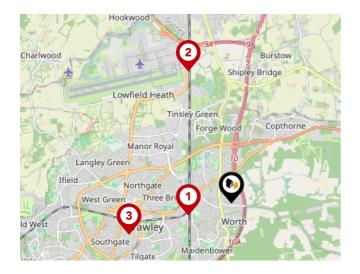
	Lowfield Heath	Shipley Bridge	4264	Felbridge North End
	Manor Royal	1072		East Grinste
A A A A A A A A A A A A A A A A A A A	Langley Green			
Rusper	Ifield 16 Ja West Green Thi 10 Jge		Crawley Down	
	West Green Thr 10 dge	s Miles		Sunnys
Ifield West	Crawle 13	Worth	1070	S / S CAR
	Southgate	11 MA	Turners Hill	The of the second
Kilnwood Vale	Tilgate		runners enn	
Faygate	Broadfield	Worth Forest		Gravetye

		Nursery	Primary	Secondary	College	Private
?	Oriel High School Ofsted Rating: Good Pupils: 1497 Distance:1.23					
10	Three Bridges Primary School Ofsted Rating: Requires improvement Pupils: 670 Distance:1.24					
	Brook Infant School and Nursery Ofsted Rating: Good Pupils: 176 Distance:1.3					
12	Fairway Infant School, Copthorne Ofsted Rating: Good Pupils: 164 Distance:1.38					
13	St Andrew's CofE Primary School Ofsted Rating: Good Pupils: 204 Distance: 1.43					
14	The Gatwick School Ofsted Rating: Good Pupils: 885 Distance:1.52					
15	Copthorne CofE Junior School Ofsted Rating: Requires improvement Pupils: 218 Distance:1.67					
16	Northgate Primary School Ofsted Rating: Good Pupils: 654 Distance:1.76					



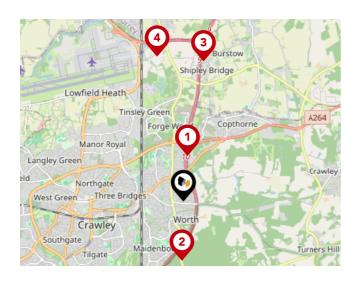
Area Transport (National)





National Rail Stations

Pin	Name	Distance
•	Three Bridges Rail Station	0.83 miles
2	Gatwick Airport Rail Station	2.58 miles
3	Crawley Rail Station	1.99 miles



Trunk Roads/Motorways

Pin	Name	Distance
1	M23 J10	0.85 miles
2	M23 J10A	1.11 miles
3	M23 J9	2.63 miles
4	M23 J9A	2.74 miles
5	M23 J11	3.31 miles



Airports/Helipads

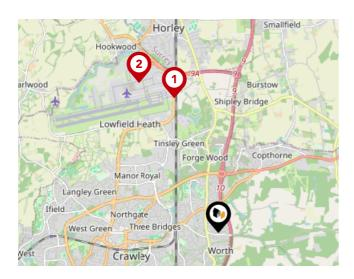
Pin	Name	Distance
1	Gatwick Airport	3.1 miles
2	Leaves Green	16.52 miles
3	Shoreham-by-Sea	20.92 miles
4	Heathrow Airport Terminal 4	26.92 miles



Area Transport (Local)









Bus Stops/Stations

Pin	Name	Distance
1	Sedgefield Close	0.12 miles
2	Kelso Close	0.25 miles
3	Blackheath	0.25 miles
4	Wentworth Drive	0.19 miles
5	Greyhound Slip	0.24 miles

Local Connections

Pin	Name	Distance
•	Gatwick South Terminal Shuttle Station	2.63 miles
2	Gatwick North Terminal Shuttle Station	3.15 miles

Ferry Terminals

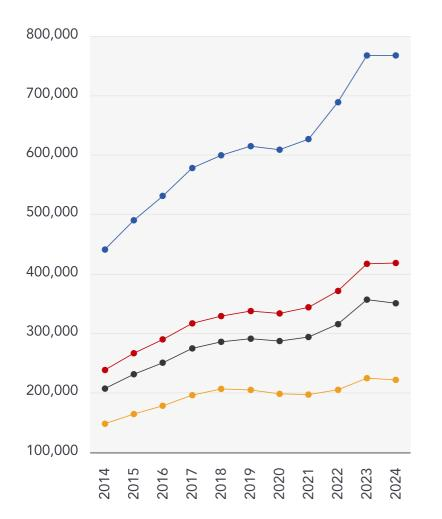
Pin	Name	Distance
	Kingston Town End Pier	20.94 miles
2	Ditton Island Ferry Landing	20.51 miles
3	Hampton Court Pier	21.41 miles



Market House Price Statistics



10 Year History of Average House Prices by Property Type in RH10



Detached

+73.97%

Semi-Detached

+75.35%

Terraced

+69.17%

Flat

+49.74%



Avocado Property **About Us**





Avocado Property

We are proud to be different, we want to create a legacy as the business that positively disrupted the industry and challenged the estate agent status quo.

Our clients all get direct access to business partners who live locally and are part of their local community. We work with local businesses to help promote their companies free of charge and we give back to teachers, nurses and armed forces servicemen/women.

We are passionate about changing the industry, passionate about helping people move on to the next chapter in their lives and passionate about property.



Agent **Disclaimer**



Important - Please Read

These particulars do not constitute any part of an offer or contract. All statements in these details are made without liability on the part of Avocado Property or the seller.

They should not be relied upon as a statement or representation of fact and, although believed to be correct, are not guaranteed and form no part of an offer or contract. Any intending buyers must satisfy themselves as to their correctness.

Please note that all appliances and heating systems are not tested by Avocado Property and therefore no warranties can be given as to their good working order.



Avocado Property Data Quality

We are committed to comprehensive property data being made available upfront to make the home buying and selling process quicker, easier and cheaper. This is why we have partnered with Sprift, the UK's leading supplier of propertyspecific data.



Contains public sector information licensed under the Open Government License v3.0

The information contained within this report is for general information purposes only and to act as a guide to the best way to market your property for the asking price.

Sprift Technologies Ltd aggregate this data from a wide variety of sources and while we endeavour to keep the information up to date and correct, we make no representations or warranties of any kind, express or implied, about the completeness, accuracy, reliability, of the information or related graphics contained within this report for any purpose.

Any reliance you place on such information is therefore strictly at your own risk. In no event will we be liable for any loss or damage including without limitation, indirect or consequential loss or damage, or any loss or damage whatsoever arising from loss of data or profits arising out of, or in connection with, the use of this report.

