



See More Online

KFB: Key Facts For Buyers

A Guide to This Property & the Local Area **Tuesday 18th June 2024**



LAWRENCE PLACE, SHINFIELD, READING, RG2

Avocado Property

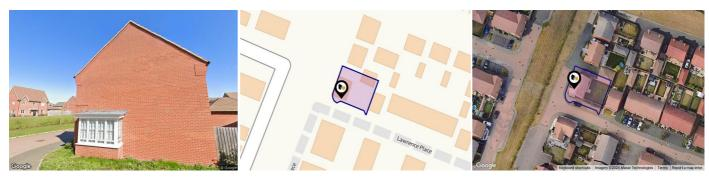
01344 249 500 ellenandsanjay@avocadoberkshire.co.uk www.avocadopropertyagents.co.uk





Property **Overview**





Property

Туре:	Detached	Tenure:	Freehold	
Bedrooms:	4			
Floor Area:	1,377 ft ² / 128 m ²			
Plot Area:	0.08 acres			
Year Built :	2018			
Council Tax :	Band F			
Annual Estimate:	£3,269			
Title Number:	BK490706			

Local Area

Wokingham
No
No Risk
Very Low

Estimated Broadband Speeds (Standard - Superfast - Ultrafast)









Mobile Coverage: (based on calls indoors)





BT





Property EPC - Certificate



	Lawrence Place, Shinfield, RG2	Ene	ergy rating
	Valid until 06.02.2028		
Score	Energy rating	Current	Potential
92+	Α		94 A
81-91	B	85 B	
69-80	С		
55-68	D		
39-54	E		
21-38	F		
1-20	G		



Property EPC - Additional Data



Additional EPC Data

Property Type:	House
Build Form:	Detached
Transaction Type:	New dwelling
Energy Tariff:	Standard tariff
Main Fuel:	Mains gas - this is for backwards compatibility only and should not be used
Flat Top Storey:	No
Top Storey:	0
Previous Extension:	0
Open Fireplace:	0
Walls:	Average thermal transmittance 0.21 W/m-¦K
Walls Energy:	Very Good
Roof:	Average thermal transmittance 0.09 W/m-¦K
Roof Energy:	Very Good
Main Heating:	Boiler and radiators, mains gas
Main Heating Controls:	Time and temperature zone control
Hot Water System:	From main system
Hot Water Energy Efficiency:	Good
Lighting:	Low energy lighting in all fixed outlets
Floors:	Average thermal transmittance 0.13 W/m-¦K
Total Floor Area:	128 m ²



Area **Schools**





		Nursery	Primary	Secondary	College	Private
•	Alder Grove Church of England Primary School Ofsted Rating: Not Rated Pupils:0 Distance:0.25					
2	Shinfield Infant and Nursery School Ofsted Rating: Good Pupils:0 Distance:0.27					
3	Shinfield St Mary's CofE Junior School Ofsted Rating: Good Pupils: 358 Distance:0.33					
4	Oakbank Ofsted Rating: Requires Improvement Pupils: 498 Distance:0.6					
5	OneSchool Global UK Reading Primary Campus Ofsted Rating: Not Rated Pupils: 40 Distance:0.77					
6	The Vine Christian School Ofsted Rating: Inadequate Pupils: 25 Distance:0.95					
Ø	Crosfields School Ofsted Rating: Not Rated Pupils: 572 Distance:1.42					
8	Geoffrey Field Junior School Ofsted Rating: Good Pupils: 358 Distance:1.43					



Area **Schools**



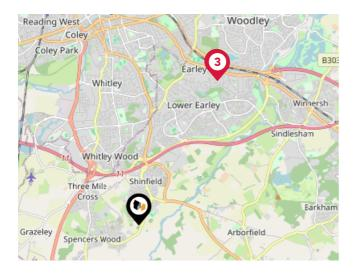
Theale Pords Farm	Whitley 9 14 16 ower Earley 12	Winnersh 2 B3034 10 Sindlesham Emmbrook
Burghfield	14 Whitley Wood	Wokingham
Ufton Nervet	Three Mile Shinfield Cross	Barkham
Burghtield Common	Grazeley Spencers Wood Arbon	field A321
Nest Berkstille Mortimer	A Swallowfield	rborfield Green Finchampstead

		Nursery	Primary	Secondary	College	Private
?	Geoffrey Field Infant School Ofsted Rating: Outstanding Pupils: 321 Distance:1.43					
10	Christ The King Catholic Primary School Ofsted Rating: Good Pupils: 359 Distance:1.51					
	Lambs Lane Primary School Ofsted Rating: Good Pupils: 202 Distance:1.55					
12	Hillside Primary School Ofsted Rating: Good Pupils: 461 Distance:1.56					
13	John Madejski Academy Ofsted Rating: Requires Improvement Pupils: 633 Distance:1.66					
14	The Ridgeway Primary School Ofsted Rating: Good Pupils: 443 Distance:1.68					
(15)	Whiteknights Primary School Ofsted Rating: Good Pupils: 459 Distance:1.89					
16	Whiteknights Primary School Ofsted Rating: Good Pupils: 460 Distance:1.89					



Area Transport (National)





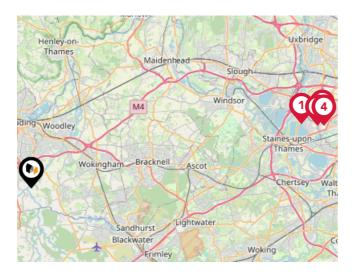
National Rail Stations

Pin	Name	Distance
	Earley Rail Station	3.03 miles
2	Earley Rail Station	3.04 miles
3	Earley Rail Station	3.03 miles



Trunk Roads/Motorways

Pin	Name	Distance
1	M4 J11	1.13 miles
2	M4 J10	4.64 miles
3	M4 J12	5.53 miles
4	M3 J5	9.09 miles
5	M3 J4A	9.58 miles



Airports/Helipads

Pin	Name	Distance
•	London Heathrow Airport Terminal 5	20.52 miles
2	London Heathrow Airport Terminal 3	21.62 miles
3	London Heathrow Airport	22.06 miles
4	London Heathrow Airport Terminal 2	22.06 miles



Area Transport (Local)





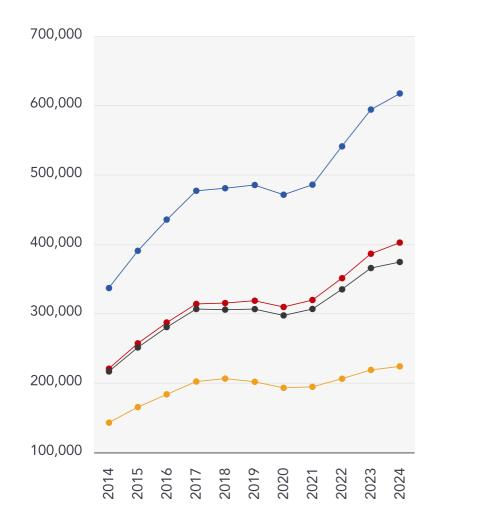
Bus Stops/Stations

Pin	Name	Distance
	Westall Street	0.09 miles
2	Lawrence Place	0.1 miles
3	Lawrence Place	0.1 miles
4	School Green	0.34 miles
5	School Green	0.34 miles

Market House Price Statistics



10 Year History of Average House Prices by Property Type in RG2



Detached

+83.21%

Semi-Detached

+82.31%

Terraced

+72.76%

Flat

+56.72%



Avocado Property **About Us**





Avocado Property

We are proud to be different, we want to create a legacy as the business that positively disrupted the industry and challenged the estate agent status quo.

Our clients all get direct access to business partners who live locally and are part of their local community. We work with local businesses to help promote their companies free of charge and we give back to teachers, nurses and armed forces servicemen/women.

We are passionate about changing the industry, passionate about helping people move on to the next chapter in their lives and passionate about property.



Agent **Disclaimer**



Important - Please Read

These particulars do not constitute any part of an offer or contract. All statements in these details are made without liability on the part of Avocado Property or the seller.

They should not be relied upon as a statement or representation of fact and, although believed to be correct, are not guaranteed and form no part of an offer or contract. Any intending buyers must satisfy themselves as to their correctness.

Please note that all appliances and heating systems are not tested by Avocado Property and therefore no warranties can be given as to their good working order.



Avocado Property Data Quality

We are committed to comprehensive property data being made available upfront to make the home buying and selling process quicker, easier and cheaper. This is why we have partnered with Sprift, the UK's leading supplier of propertyspecific data.



Contains public sector information licensed under the Open Government License v3.0

The information contained within this report is for general information purposes only and to act as a guide to the best way to market your property for the asking price.

Sprift Technologies Ltd aggregate this data from a wide variety of sources and while we endeavour to keep the information up to date and correct, we make no representations or warranties of any kind, express or implied, about the completeness, accuracy, reliability, of the information or related graphics contained within this report for any purpose.

Any reliance you place on such information is therefore strictly at your own risk. In no event will we be liable for any loss or damage including without limitation, indirect or consequential loss or damage, or any loss or damage whatsoever arising from loss of data or profits arising out of, or in connection with, the use of this report.

