




See More Online

KFB: Key Facts For Buyers

A Guide to This Property & the Local Area Monday 03rd June 2024



63, BOYN HILL ROAD, MAIDENHEAD, SL6 4HR

Avocado Property

Stuart@avocadopropertyagents.co.uk www.avocadopropertyagents.co.uk





Property **Overview**





Property

Туре:	Detached	Last Sold Date:	08/11/2013
Bedrooms:	4	Last Sold Price:	£450,000
Plot Area:	0.27 acres	Last Sold £/ft ² :	£266
Year Built :	1900-1929	Tenure:	Freehold
Council Tax :	Band E		
Annual Estimate:	£2,058		
Title Number:	BK47661		
UPRN:	100080351203		

Local Area

Local Authority:	Windsor and maidenhead
Conservation Area:	No
Flood Risk:	
• Rivers & Seas	No Risk
• Surface Water	Low

Satellite/Fibre TV Availability:





Planning History **This Address**



Planning records for: 63, Boyn Hill Road, Maidenhead, SL6 4HR

Reference - 21/02068/TPO			
Decision:	Decision: Decided		
Date:	Date: 05th July 2021		
Description:			
(T9) Sycam	(T9) Sycamore - fell. (TPO 46 of 2002).		

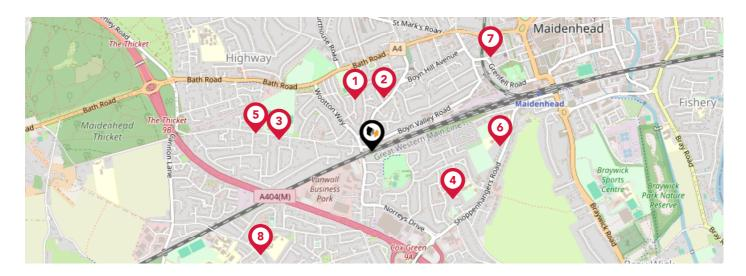
Reference - 20/03323/TPO				
Decision:	Decided			
Date:	09th December 2020			
Description T9 Sycamor 2002)	: e - Crown reduction by 1.5 metres and epicormic growth on main stem up to 1 metre. (TPO 46 of			
Reference -	15/02996/TPO			
Decision:	Decided			
Date:	21st August 2015			
Description:				

(T1) Silver Birch, Reduce Height And Spread By A Third. (T2) Silver Birch, Reduce Height And Spread By A Third



Area **Schools**





		Nursery	Primary	Secondary	College	Private
•	All Saints CofE Junior School Ofsted Rating: Inadequate Pupils: 294 Distance:0.25					
2	Boyne Hill CofE Infant and Nursery School Ofsted Rating: Outstanding Pupils: 239 Distance:0.25					
3	Altwood CofE Secondary School Ofsted Rating: Good Pupils: 473 Distance:0.43			\checkmark		
4	Larchfield Primary and Nursery School Ofsted Rating: Good Pupils: 228 Distance:0.43					
5	St Edmund Campion Catholic Primary School Ofsted Rating: Outstanding Pupils: 420 Distance:0.54					
Ø	Desborough College Ofsted Rating: Good Pupils: 935 Distance:0.59			\checkmark		
Ø	Highfield Preparatory School Limited Ofsted Rating: Not Rated Pupils: 113 Distance:0.7					
8	Wessex Primary School Ofsted Rating: Good Pupils: 450 Distance:0.7		 Image: A start of the start of			



Area **Schools**



A404 Pinkneys Drive Ashley Highway	Adoya	Taplow Bath Road
Hill Bath Road Bath Road Dath Road The Thicket 98	Converter Maller 13 Fishery	
vi Hill	Cox Green 94 Bray Wick Bray	Dorney Reach

		Nursery	Primary	Secondary	College	Private
9	Claires Court Schools Ofsted Rating: Not Rated Pupils: 1006 Distance:0.72					
10	Cox Green School Ofsted Rating: Good Pupils: 1113 Distance:0.8					
	Lowbrook Academy Ofsted Rating: Outstanding Pupils: 330 Distance:0.83					
12	Alwyn Infant School Ofsted Rating: Good Pupils: 250 Distance:0.93					
13	Forest Bridge School Ofsted Rating: Good Pupils: 80 Distance:0.94			\checkmark		
14	Courthouse Junior School Ofsted Rating: Good Pupils: 362 Distance:0.94					
15	Manor Green School Ofsted Rating: Good Pupils: 266 Distance:0.98			\checkmark		
16	Newlands Girls' School Ofsted Rating: Outstanding Pupils: 1150 Distance:0.99					



Area Transport (National)





National Rail Stations

Pin	Name	Distance
	Maidenhead Rail Station	0.81 miles
2	Maidenhead Rail Station	0.81 miles
3	Maidenhead Rail Station	0.81 miles



Trunk Roads/Motorways

Pin	Name	Distance
1	A404(M) J9A	0.6 miles
2	A404(M) J9	1.04 miles
3	M4 J8	1.6 miles
4	M4 J7	3.71 miles
5	M40 J3	6.43 miles



Airports/Helipads

Pin	Name	Distance
•	London Heathrow Airport Terminal 5	11.3 miles
2	London Heathrow Airport Terminal 3	12.44 miles
3	London Heathrow Airport	12.72 miles
4	London Heathrow Airport Terminal 1	12.8 miles



Area Transport (Local)



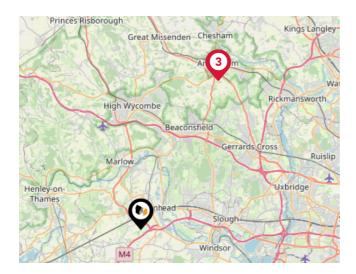
Distance



Pin Name \mathbf{O} Wolbock Pood

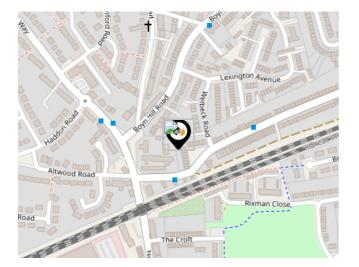
Bus Stops/Stations

	Welbeck Road	0.05 miles
2	Welbeck Road	0.09 miles
3	Wootton Way Shops	0.09 miles
4	North Star Lane	0.14 miles
5	Wootton Way Shops	0.1 miles



Local Connections

Pin	Name	Distance
	Amersham Underground Station	12.37 miles
2	Amersham Underground Station	12.37 miles
3	Amersham Underground Station	12.37 miles



Ferry Terminals

Pin	Name	Distance
	Shepperton Ferry Landing	15.29 miles
2	Shepperton Ferry Landing	15.3 miles
3	Weybridge Ferry Landing	15.35 miles



Market House Price Statistics







Semi-Detached

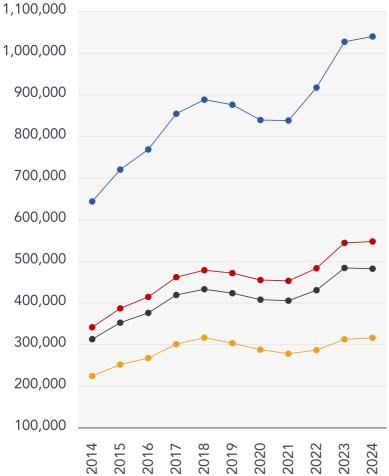
+60.42%

Terraced

+54.19%

Flat

+40.97%





Avocado Property **About Us**





Avocado Property

We are proud to be different, we want to create a legacy as the business that positively disrupted the industry and challenged the estate agent status quo.

Our clients all get direct access to business partners who live locally and are part of their local community. We work with local businesses to help promote their companies free of charge and we give back to teachers, nurses and armed forces servicemen/women.

We are passionate about changing the industry, passionate about helping people move on to the next chapter in their lives and passionate about property.



Avocado Property Data Quality

We are committed to comprehensive property data being made available upfront to make the home buying and selling process quicker, easier and cheaper. This is why we have partnered with Sprift, the UK's leading supplier of propertyspecific data.



Contains public sector information licensed under the Open Government License v3.0

The information contained within this report is for general information purposes only and to act as a guide to the best way to market your property for the asking price.

Sprift Technologies Ltd aggregate this data from a wide variety of sources and while we endeavour to keep the information up to date and correct, we make no representations or warranties of any kind, express or implied, about the completeness, accuracy, reliability, of the information or related graphics contained within this report for any purpose.

Any reliance you place on such information is therefore strictly at your own risk. In no event will we be liable for any loss or damage including without limitation, indirect or consequential loss or damage, or any loss or damage whatsoever arising from loss of data or profits arising out of, or in connection with, the use of this report.

