




See More Online

KFB: Key Facts For Buyers

A Guide to This Property & the Local Area **Thursday 23rd May 2024**



345, FARNBOROUGH ROAD, FARNBOROUGH, GU14 8AY

Avocado Property

stephen@avocadopropertyagents.co.uk www.avocadopropertyagents.co.uk





Property **Overview**





Property

Туре:	Detached
Bedrooms:	3
Council Tax :	Band F
Annual Estimate:	£3,048
UPRN:	100060541589
Local Area	
Local Authority:	Rushmoor

Local Authority:	Rushmoor
Conservation Area:	No
Flood Risk:	
• Rivers & Seas	No Risk
 Surface Water 	Very Low

Satellite/Fibre TV Availability:



Planning History **This Address**



Planning records for: 345, Farnborough Road, Farnborough, GU14 8AY

Reference - 05/00083/TPO			
Decision: Decided			
Date:	Date: 08th February 2005		
Description:			
Remove the lowest branch of a Sweet Chestnut tree overhanging the rear lawn and fell 3 etiolated Birch trees			

Area **Schools**





		Nursery	Primary	Secondary	College	Private
1	The Sixth Form College Farnborough Ofsted Rating: Outstanding Pupils:0 Distance:0.19					
2	Farnborough Hill Ofsted Rating: Not Rated Pupils: 553 Distance:0.21			\checkmark		
3	Cherrywood Community Primary School Ofsted Rating: Good Pupils: 172 Distance:0.38					
4	Henry Tyndale School Ofsted Rating: Outstanding Pupils: 156 Distance:0.38			\checkmark		
5	North Farnborough Infant School Ofsted Rating: Good Pupils: 166 Distance:0.5					
6	St Bernadette's Catholic Primary School Ofsted Rating: Requires Improvement Pupils: 294 Distance:0.5					
?	Samuel Cody Specialist Sports College Ofsted Rating: Good Pupils: 188 Distance:0.6					
8	Farnborough Grange Nursery & Infant Community School Ofsted Rating: Good Pupils: 221 Distance:0.73					

Area **Schools**



Gibraiter Minley Barracks Common	Erimley Frimley 4 9 Hawley Lane	Frimley	Frith Hill Frith Hill Blackdown Hill Dainstone Hill
Minley 4A Log	Totland	Creen 12 Mimley Green	Deepcut
Ancells	Empress		B3012 Hill
Farm Period FleerRoad A327 Southwood	Farnborce Parnboroug Park	// Mytchett	Constant of the second

		Nursery	Primary	Secondary	College	Private
9	Grange Community Junior School Ofsted Rating: Outstanding Pupils: 233 Distance:0.77					
10	St Peter's Church of England Aided Junior School Ofsted Rating: Requires Improvement Pupils: 191 Distance:0.79					
	St Patrick's Catholic Primary School Ofsted Rating: Good Pupils: 262 Distance:0.81					
12	Cross Farm Infant Academy Ofsted Rating: Outstanding Pupils: 145 Distance:0.82					
13	Frimley CofE Junior School Ofsted Rating: Good Pupils: 340 Distance:0.88					
14	Manor Junior School Ofsted Rating: Good Pupils: 344 Distance:1.02					
15	Manor Infant School Ofsted Rating: Outstanding Pupils: 252 Distance:1.02					
16	Fernhill School Ofsted Rating: Inadequate Pupils: 590 Distance:1.1					

Area Transport (National)





National Rail Stations

Pin	Name	Distance
	Farnborough (Main) Rail Station	0.5 miles
2	Farnborough North Rail Station	0.41 miles
3	Frimley Rail Station	0.62 miles



Trunk Roads/Motorways

Pin	Name	Distance
1	M3 J4	0.89 miles
2	M3 J4A	1.98 miles
3	M3 J3	4.81 miles
4	M4 J10	9.89 miles
5	M3 J5	9.29 miles



Airports/Helipads

Pin	Name	Distance
	London Heathrow Airport	17.51 miles
2	London Gatwick Airport	27.47 miles
3	Southampton Airport	35.97 miles
4	Biggin Hill Airport	34.02 miles

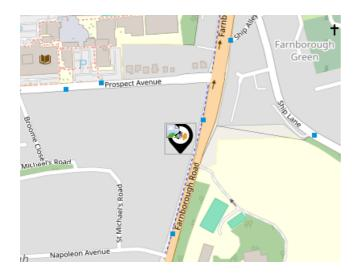
Area Transport (Local)





Bus Stops/Stations

Pin	Name	Distance
1	Prospect Avenue	0.05 miles
2	Napoleon Avenue	0.11 miles
3	Prospect Avenue	0.13 miles
4	Sixth Form College	0.12 miles
5	Sixth Form College	0.13 miles



Ferry Terminals

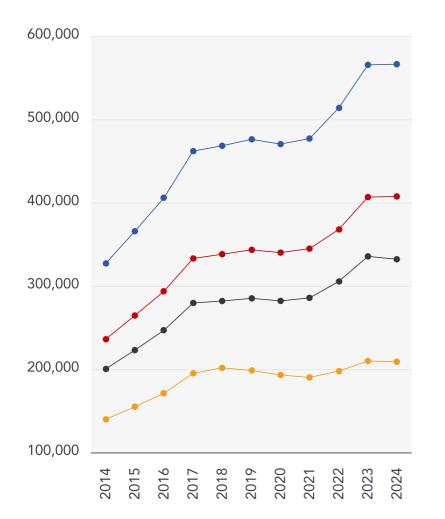
-

Pin	Name	Distance
1	Shepperton Ferry Landing	13.87 miles
2	Weybridge Ferry Landing	13.87 miles
3	Moulsey - Hurst Park Ferry Landing	18.38 miles

Market House Price Statistics



10 Year History of Average House Prices by Property Type in GU14



Detached

+73.13%

Semi-Detached

+72.66%

Terraced

+65.73%

Flat

+49.46%

Avocado Property About Us





Avocado Property

We are proud to be different, we want to create a legacy as the business that positively disrupted the industry and challenged the estate agent status quo.

Our clients all get direct access to business partners who live locally and are part of their local community. We work with local businesses to help promote their companies free of charge and we give back to teachers, nurses and armed forces servicemen/women.

We are passionate about changing the industry, passionate about helping people move on to the next chapter in their lives and passionate about property.

Avocado Property Data Quality

We are committed to comprehensive property data being made available upfront to make the home buying and selling process quicker, easier and cheaper. This is why we have partnered with Sprift, the UK's leading supplier of propertyspecific data.



Contains public sector information licensed under the Open Government License v3.0

The information contained within this report is for general information purposes only and to act as a guide to the best way to market your property for the asking price.

Sprift Technologies Ltd aggregate this data from a wide variety of sources and while we endeavour to keep the information up to date and correct, we make no representations or warranties of any kind, express or implied, about the completeness, accuracy, reliability, of the information or related graphics contained within this report for any purpose.

Any reliance you place on such information is therefore strictly at your own risk. In no event will we be liable for any loss or damage including without limitation, indirect or consequential loss or damage, or any loss or damage whatsoever arising from loss of data or profits arising out of, or in connection with, the use of this report.

