




See More Online

KFB: Key Facts For Buyers

A Guide to This Property & the Local Area

Thursday 23rd May 2024



154, ALEXANDRA ROAD, FARNBOROUGH, GU14 6RY

Avocado Property

stephen@avocadopropertyagents.co.uk www.avocadopropertyagents.co.uk





Property **Overview**







Property

Type: Semi-Detached

Bedrooms:

Floor Area: 1,291 ft² / 120 m²

0.09 acres Plot Area: 1900-1929 Year Built: **Council Tax:** Band D **Annual Estimate:** £2,110 Title Number: HP338875 **UPRN:**

100060536029

Last Sold Date: 18/05/2018 **Last Sold Price:** £438,000 £339 Last Sold £/ft²: Tenure: Freehold

Local Area

Local Authority: Hampshire

Conservation Area: No

Flood Risk:

Rivers & Seas No Risk Surface Water Low

Satellite/Fibre TV Availability:













Planning History **This Address**



Planning records for: 154, Alexandra Road, Farnborough, GU14 6RY

Reference - RSH04546		
Decision:	Decided	
Date:	25th July 1985	
Description:		
Erection of garage and single storey side extension		

Property **EPC - Certificate**



	154, Alexandra Road, GU14 6RY	End	ergy rating
	Valid until 29.02.2028		
Score	Energy rating	Current	Potential
92+	A		
81-91	В		81 B
69-80	C		OIID
55-68	D	64 D	
39-54	E		
21-38	F		
1-20	G		

Property **EPC - Additional Data**



Additional EPC Data

Property Type: House

Build Form: Semi-Detached

Marketed sale **Transaction Type:**

Energy Tariff: Single

Main Fuel: Mains gas (not community)

Main Gas: Yes

Flat Top Storey: No

Top Storey:

Glazing Type: Double glazing installed during or after 2002

Previous Extension: 3

Open Fireplace: 0

Ventilation: Natural

Walls: Cavity wall, as built, no insulation (assumed)

Walls Energy: Poor

Roof: Pitched, 200 mm loft insulation

Roof Energy: Good

Main Heating: Boiler and radiators, mains gas

Main Heating

Programmer, room thermostat and TRVs **Controls:**

Hot Water System: From main system

Hot Water Energy

Efficiency:

Good

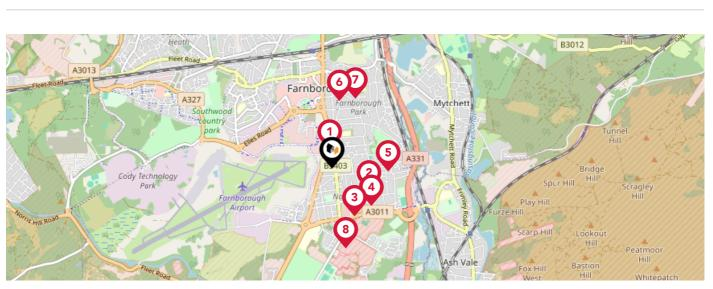
Lighting: No low energy lighting

Floors: Suspended, no insulation (assumed)

Total Floor Area: 120 m^2

Area **Schools**





		Nursery	Primary	Secondary	College	Private
1	Farnborough College of Technology Ofsted Rating: Outstanding Pupils:0 Distance:0.17			$\overline{\hspace{0.1cm}}$		
2	Salesian College Ofsted Rating: Not Rated Pupils: 635 Distance: 0.41			✓		
3	St Mark's Church of England Aided Primary School Ofsted Rating: Outstanding Pupils: 103 Distance:0.49		✓			
4	South Farnborough Infant School Ofsted Rating: Outstanding Pupils: 324 Distance:0.5		\checkmark			
5	South Farnborough Junior School Ofsted Rating: Outstanding Pupils: 390 Distance:0.52		\checkmark			
6	St Peter's Church of England Aided Junior School Ofsted Rating: Requires Improvement Pupils: 191 Distance: 0.63		✓			
7	St Patrick's Catholic Primary School Ofsted Rating: Good Pupils: 262 Distance:0.69		✓			
8	Marlborough Infant School Ofsted Rating: Good Pupils: 101 Distance:0.75		\checkmark			

Area **Schools**





		Nursery	Primary	Secondary	College	Private
9	The Wavell School Ofsted Rating: Good Pupils: 1008 Distance:0.77					
10	Tower Hill Primary School Ofsted Rating: Outstanding Pupils: 387 Distance:0.91		▽	0		
11)	Holly Lodge Primary Academy Ofsted Rating: Good Pupils: 416 Distance:1.1		\checkmark	0		
12	North Farnborough Infant School Ofsted Rating: Good Pupils: 166 Distance:1.18		\checkmark			
13	Farnborough Hill Ofsted Rating: Not Rated Pupils: 553 Distance:1.21			\checkmark		
14	Mytchett Primary & Nursery Academy Ofsted Rating: Good Pupils: 255 Distance:1.23		✓			
15	Henry Tyndale School Ofsted Rating: Outstanding Pupils: 156 Distance: 1.27			\checkmark		
16)	St Bernadette's Catholic Primary School Ofsted Rating: Requires Improvement Pupils: 294 Distance:1.3		\checkmark			

Area

Transport (National)





National Rail Stations

Pin	Name	Distance
1	Farnborough (Main) Rail Station	0.95 miles
2	Farnborough (Main) Rail Station	0.95 miles
3	North Camp Rail Station	1 miles



Trunk Roads/Motorways

Pin	Name	Distance
1	M3 J4	2.29 miles
2	M3 J4A	2.41 miles
3	M3 J3	5.93 miles
4	M4 J10	11.19 miles
5	M3 J5	9.09 miles



Airports/Helipads

Pin	Name	Distance
1	London Heathrow Airport Terminal 5	17.26 miles
2	London Heathrow Airport Terminal 3	17.96 miles
3	London Heathrow Airport Terminal 4	17.92 miles
4	London Heathrow Airport Terminal 2	18.28 miles

Area

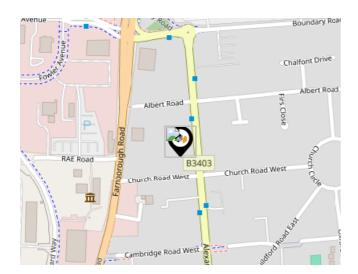
Transport (Local)





Bus Stops/Stations

Pin	Name	Distance
1	Albert Road	0.03 miles
2	Albert Road	0.08 miles
3	Church Road West	0.08 miles
4	Church Road West	0.09 miles
5	F.A.S.T Museum	0.1 miles



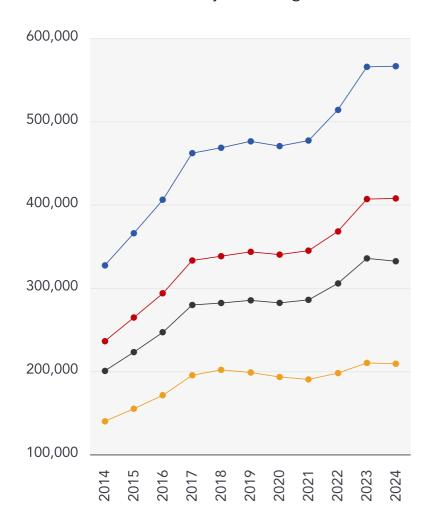
Ferry Terminals

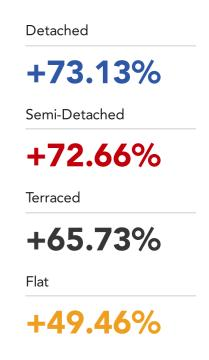
Pin	Name	Distance
•	Shepperton Ferry Landing	14.45 miles
2	Weybridge Ferry Landing	14.44 miles
3	Weybridge Ferry Landing	14.45 miles

Market **House Price Statistics**



10 Year History of Average House Prices by Property Type in GU14





Avocado Property About Us





Avocado Property

We are proud to be different, we want to create a legacy as the business that positively disrupted the industry and challenged the estate agent status quo.

Our clients all get direct access to business partners who live locally and are part of their local community. We work with local businesses to help promote their companies free of charge and we give back to teachers, nurses and armed forces servicemen/women.

We are passionate about changing the industry, passionate about helping people move on to the next chapter in their lives and passionate about property.

Avocado Property **Data Quality**

We are committed to comprehensive property data being made available upfront to make the home buying and selling process quicker, easier and cheaper. This is why we have partnered with Sprift, the UK's leading supplier of property-specific data.



Contains public sector information licensed under the Open Government License v3.0

The information contained within this report is for general information purposes only and to act as a guide to the best way to market your property for the asking price.

Sprift Technologies Ltd aggregate this data from a wide variety of sources and while we endeavour to keep the information up to date and correct, we make no representations or warranties of any kind, express or implied, about the completeness, accuracy, reliability, of the information or related graphics contained within this report for any purpose.

Any reliance you place on such information is therefore strictly at your own risk. In no event will we be liable for any loss or damage including without limitation, indirect or consequential loss or damage, or any loss or damage whatsoever arising from loss of data or profits arising out of, or in connection with, the use of this report.



Avocado Property

stephen@avocadopropertyagents.co.uk www.avocadopropertyagents.co.uk





















