

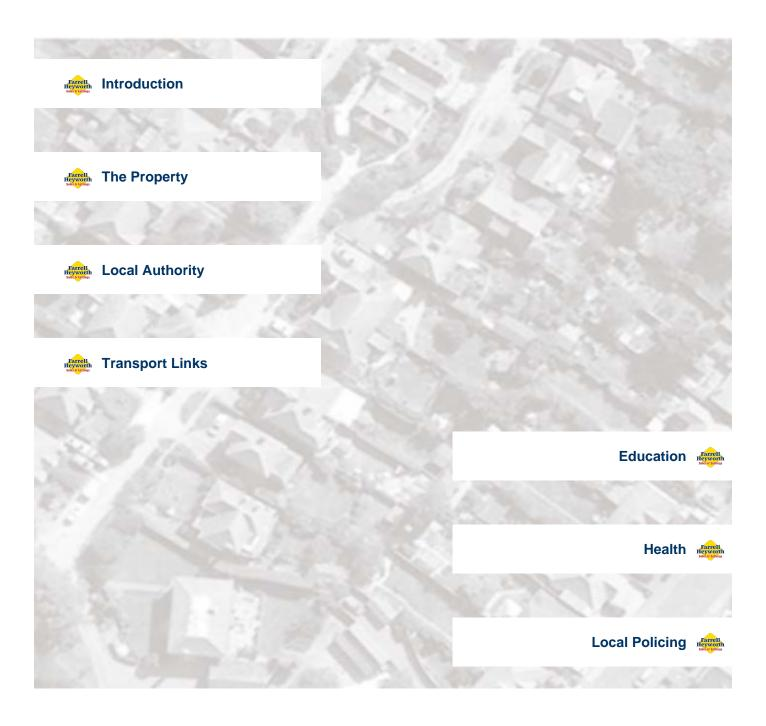


Everything you need to know about:

Mears Beck Close, Heysham, Morecambe, LA3 1FL

Farrell Heyworth Tel: 0808 501 5150 Web: farrellheyworth.co.uk

i-PACK Contents



i-PACK Introduction



An invaluable insight into your new home

This i-PACK brochure offers an informed overview of **Mears Beck Close** as a potential new home, along with essential material about its surrounding area and its local community. It provides a valuable insight for any prospective owner or tenant.

We wanted to provide you with information that you can absorb quickly, so we have presented it as visually as possible, making use of maps, icons, tables, graphs and charts. Overall, the brochure contains information about:

- The Property including property details, floor plans, room details, photographs and Energy Performance Certificate.
- Transport including locations of bus and coach stops, railway stations and ferry ports.
- Health including locations, contact details and organisational information on the nearest GPs, pharmacies, hospitals and dentists.
- Local Policing including locations, contact details and information about local community policing and the nearest police station, as well as police officers assigned to the area.
- Education including locations of infant, primary and secondary schools and Key Performance Indicators (KPIs) for each key stage.





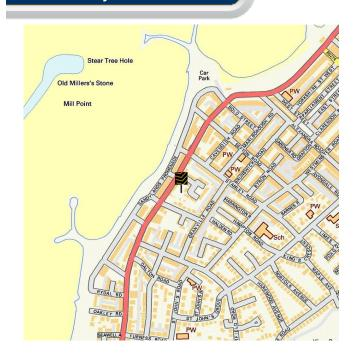
MEARS BECK CLOSE, MORECAMBE £120,000

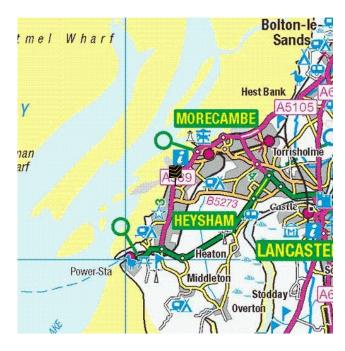






Where you are










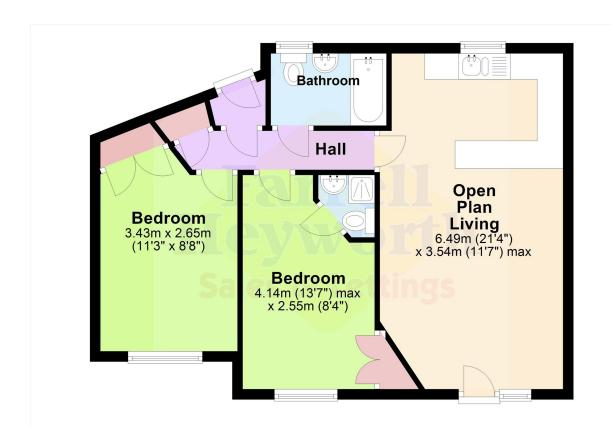








i-PACK Floor Plans










Everything you want to know about local authorities



i-PACK Authorities



Get to know your local authorities

Local government directly affects quality of life, particularly when it comes to council tax, planning, waste disposal and the impact of local policies. You may want to investigate how this is likely to affect you if you decide to move.

There are nearly 400 local authorities in England, with five different types of local government structure. These can be broadly divided into **single-tier** and **two-tier authorities**.

Single-tier authorities are Metropolitan Authorities, London Boroughs and Unitary or Shire Authorities.

Two-tier authorities have both a County Council, and a District Council or City Council.

There are also around 10,000 parish and town councils, effectively creating an additional tier in some areas - mostly, but not exclusively, in rural areas. The National Association of Local Councils (NALC) represents and works on behalf of these community councils and is a useful contact point.

The local authority locations and contact details for **Mears Beck Close** are:

Shire / County / District Website	Address Contact details	
-----------------------------------	-------------------------	--

Disclaimer: The information displayed above has been obtained using the property's postcode in proximity to its local authority. It i recommended that this information is independently verified.





Everything you want to know about transport links

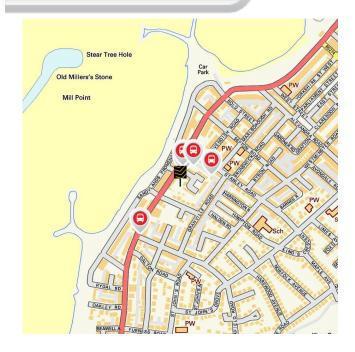


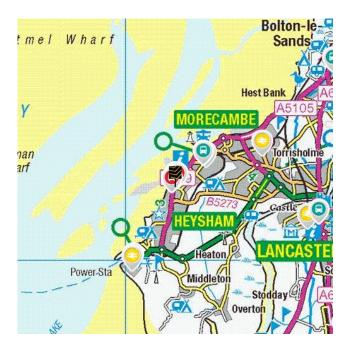


Become familiar with public transport links

Being able to choose to travel by public transport is important for many reasons. It helps to reduce congestion, provides access to work and education, and facilitates use of health and leisure facilities. If you or your family members travel abroad, access to the nearest ferry terminals is also likely to be a significant factor in choosing a new property. Using the maps below, you can pinpoint the precise locations of transport links for **Mears Beck Close**. Tables for each type of transport indicate the property's distance from the nearest bus stops, railway stations, coach stops and ferry terminals (providing that these facilities are within the scale proximity of the maps.)

Transport Links





	Airports	Approx Distance
	Blackpool International Airport	20.61 miles
	Ferry ports	Approx Distance
	Heysham Ferry Terminal	2.22 miles
	Knott End-On-Sea Ferry Landing	10.25 miles
	Fleetwood for Knott End Ferry Landing	10.47 miles
	Piel Island Ferry Landing	11.54 miles
	Roa Island Ferry Landing	11.63 miles
	Train Stations	Approx Distance
	Morecambe Rail Station	0.92 miles
	Heysham Port Rail Station	2.27 miles
~	Bare Lane Rail Station	2.28 miles
	Lancaster Rail Station	3.38 miles
	Carnforth Rail Station	6.62 miles

Disclaimer: The information represented in this section has been sourced from the Department of Transport's Open Data and is based on the property's postcode. It is recommended that this information is independently verified.



Transport Links

	Bus Stops	Approx Distance
	Stanley Road	0.03 miles
	Stanley Road	0.05 miles
~~	Cavendish Road	0.05 miles
	Stanley Road	0.07 miles
	Fairfield Road	0.12 miles
	Coach Stops	Approx Distance
	Coach Stops Morecambe: Central Drive Bus Station	Approx Distance 0.89 miles
9		
9	Morecambe: Central Drive Bus Station	0.89 miles
9	Morecambe: Central Drive Bus Station Lancaster Bus Station	0.89 miles 3.62 miles

Disclaimer: The information represented in this section has been sourced from the Department of Transport's Open Data and is based on the property's postcode. It is recommended that this information is independently verified.







Everything you want to know about local schools



i-PACK Education

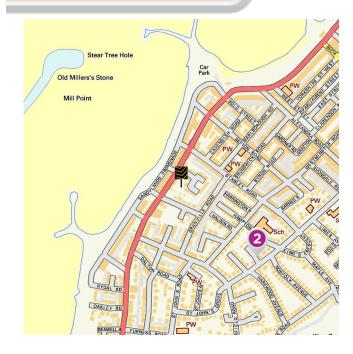


How are local schools performing?

If schools are important to you, then this section sets out the published Key Performance Indicators for schools near to your prospective new home. Key Performance Indicators look primarily at how well pupils perform in their tests and examinations, as well as some other measures like attendance.

If you want to know more about a particular school or college, you can also visit the Ofsted website http://www.ofsted.gov.uk/inspection-reports/find-inspection-report

Local Schools





i-PACK Key Stages

The next page shows tables and charts divided into Key Stages and a list of respective schools local to **Mears Beck Close**. There are four main age-related Key Stages defined as:

Special schools are marked with this icon

Key Stage	Definition
Key Stage 1	Fits broadly with the first stage of education, i.e. ages 5-7.
Key Stage 2	Fits the later stage of primary education, often known as junior schools, i.e. ages 8-11. This takes pupils up to the standardised break at age 11 after which pupils generally change schools and transfer to secondary education.
Key Stage 3	Secondary education split between key stages 3 and 4, with key stage 3 covering ages 11-13.
Key Stage 4	Key Stage 4 (ages 14-16) covers the two year period of study for GCSE level examinations.
Key Stage 5	Beyond key stage 4 is 16+ or Sixth Form provision, sometimes unofficially referred to as Key Stage 5.



Key Stage 2

	Key Stage 2 - Information	Approx Distance
2	Name: Morecambe and Heysham Sandylands Community Primary School Address: Hampton Road, Morecambe, LA3 1EJ Contact Number: 01524410286 Age Range: 2-11 yrs Local Education Authority: Lancashire Religious Character: Does not apply	0.2 miles
	Name: West End Primary School Address: Chatsworth Road, Morecambe, LA3 1BW Contact Number: 01524411227 Age Range: 4-11 yrs Local Education Authority: Lancashire Religious Character: Does not apply	0.4 miles
	Name: Mossgate Primary School Address: Kingsway, Morecambe, LA3 2EE Contact Number: 01524850736 Age Range: 4-11 yrs Local Education Authority: Lancashire Religious Character: Does not apply	0.89 miles
	Name: St Patrick's Catholic Primary School Address: Littledale Avenue, Morecambe, LA3 2ER Contact Number: 01524851766 Age Range: 5-11 yrs Local Education Authority: Lancashire Religious Character: Roman Catholic	0.97 miles
	Name: Morecambe and Heysham Westgate Primary School Address: Langridge Way, Morecambe, LA4 4XF Contact Number: 01524832747 Age Range: 4-11 yrs Local Education Authority: Lancashire Religious Character: Does not apply	1.07 miles

i-PACK

Disclaimer: The information represented in this section has been sourced from the Department of Education's 2019 results data s and is based on the property's postcode.



Reading, Writing and Maths

	Name	Expected	Higher
	Morecambe and Heysham Sandylands Community Primary School	46.0 %	2.0 %
2	West End Primary School	46.0 %	4.0 %
	Mossgate Primary School	50.0 %	11.0 %
	St Patrick's Catholic Primary School	48.0 %	0.0 %
	Morecambe and Heysham Westgate Primary School	57.0 %	0.0 %
	Lancashire	64.0 %	10.0 %
	National	65.0 %	11.0 %

Primary Progress Measures

As well as actual pupil performance in tests and exams an important Key Performance Indicator is that of progress measures that compare the actual achievements of other pupils nationally with similar prior attainment. Any increase in attainment achieved by each pupil will be reflected in the schools progress scores. They are fairer to schools in challenging circumstances, as they recognise a school that is doing a good job with an intake with poor prior attainment

Progress Measures for 2019

	Name	Math	Reading	Writing
2	Morecambe and Heysham Sandylands Community Primary School	-1.6 %	-3.1 %	-3.2 %
	West End Primary School	-1.8 %	-3.4 %	-0.4 %
	Mossgate Primary School	1.1 %	-0.9 %	0.0 %
	St Patrick's Catholic Primary School	0.1 %	0.6 %	0.9 %
	Morecambe and Heysham Westgate Primary School	-0.7 %	-0.6 %	-1.2 %

Disclaimer: The information represented in this section has been sourced from the Department of Education's 2019 results data st and is based on the property's postcode.



i-PACK Key Stage 4

	Key Stage 4 - Information	Approx Distance
4	Name: Morecambe Bay Academy Address: Dallam Avenue, Morecambe, LA4 5BG Contact Number: 01524410207 Age Range: 11-18 yrs Local Education Authority: Lancashire Religious Character: Does not apply	1.76 miles
	Name: Morecambe Community High School Address: Dallam Avenue, Morecambe, LA4 5BG Contact Number: 01524410207 Age Range: 11-18 yrs Local Education Authority: Lancashire Religious Character: Does not apply	1.76 miles
	Name: Morecambe Road School Address: Morecambe Road, Morecambe, LA3 3AB Contact Number: 01524414384 Age Range: 3-16 yrs Local Education Authority: Lancashire Religious Character: Does not apply	2.18 miles
	Name: The Loyne Specialist School Address: Sefton Drive, Lancaster, LA1 2PZ Contact Number: 0152464543 Age Range: 2-19 yrs Local Education Authority: Lancashire Religious Character: Does not apply	2.94 miles
	Name: Our Lady's Catholic College Address: Morecambe Road, Lancaster, LA1 2RX Contact Number: 0152466689 Age Range: 11-18 yrs Local Education Authority: Lancashire Religious Character: Roman Catholic	3.4 miles

Disclaimer: The information represented in this section has been sourced from the Department of Education's 2019 results data s and is based on the property's postcode.



Percentage of pupils achieving 5+ A*-C/9-4 or equivalents including 9-4 in both English and mathematics GCSEs

	Name	2019	2018	2017	2016
	Morecambe Bay Academy	N/A	N/A	N/A	N/A
4	Morecambe Community High School	58.0 %	54.0 %	50.0 %	50.0 %
	Morecambe Road School	0.0 %	0.0 %	0.0 %	0.0 %
	The Loyne Specialist School	N/A	N/A	N/A	N/A
	Our Lady's Catholic College	51.0 %	56.0 %	50.0 %	52.0 %
	Lancashire	66.0 %	66.1 %	61.7 %	58.5 %
	National	60.0 %	59.4 %	56.6 %	53.5 %

Disclaimer: The information represented in this section has been sourced from the Department of Education's 2017 results data se and is based on the property's postcode.

Average number of GCSE entries per pupil

	Name	Number
	Morecambe Bay Academy	N/A
4	Morecambe Community High School	6.9
	Morecambe Road School	1.2
	The Loyne Specialist School	N/A
	Our Lady's Catholic College	6.6
	Lancashire	7.5
	National	7.1

Disclaimer: The information represented in this section has been sourced from the Department of Education's 2019 results data se and is based on the property's postcode.



i-PACK Key Stage 5

	Key Stage 5 - Information	Approx Distance
5	Name: Bay Leadership Academy Address: Limes Avenue, Morecambe, LA3 1HS Contact Number: 01524416830 Age Range: 11-18 yrs Local Education Authority: Lancashire Religious Character: Does not apply	0.36 miles
	Name: Morecambe Community High School Address: Dallam Avenue, Morecambe, LA4 5BG Contact Number: 01524410207 Age Range: 11-18 yrs Local Education Authority: Lancashire Religious Character: Does not apply	1.76 miles
	Name: Lancaster and Morecambe College Address: Morecambe Road, Lancaster, LA1 2TY Contact Number: 0152466215 Age Range: 16+ yrs Local Education Authority: Lancashire Religious Character: Does not apply Admission Policy: Not applicable	2.49 miles
	Name: Our Lady's Catholic College Address: Morecambe Road, Lancaster, LA1 2RX Contact Number: 0152466689 Age Range: 11-18 yrs Local Education Authority: Lancashire Religious Character: Roman Catholic	3.4 miles
	Name: Lancaster Girls' Grammar School Address: Regent Street, Lancaster, LA1 1SF Contact Number: 01524581661 Age Range: 11-18 yrs Local Education Authority: Lancashire Religious Character: None Admission Policy: Selective	3.6 miles

Disclaimer: The information represented in this section has been sourced from the Department of Education's 2019 results data s and is based on the property's postcode.



Percentage of A level students achieving at least three levels at grades AAB or better, at least two of which are in facilitating subjects

	Name	%
	Bay Leadership Academy	N/A
5	Morecambe Community High School	6.1 %
	Lancaster and Morecambe College	N/A
	Our Lady's Catholic College	10.0 %
	Lancaster Girls' Grammar School	46.9 %
	Lancashire	15.1 %
	National	16.5 %

Disclaimer: The information represented in this section has been sourced from the Department of Education's 2019 results data st and is based on the property's postcode.

As well as actual pupil performance in tests and exams, an important Key Performance Indicator is that o Value Added. When pupils start a school, they all have varying levels of ability and social advantage. A school's Value Added score measures how much progress they have made from the beginning to the end of their compulsory secondary education (i.e. between the end of Key Stage 2 and the end of Key Stage 4 It is a quick measurement of the effect of a school on its pupils.

	Name	Value Added
5	Bay Leadership Academy	-0.5
	Morecambe Community High School	-0.5
	Lancaster and Morecambe College	N/A
	Our Lady's Catholic College	0.5
	Lancaster Girls' Grammar School	0.0







Everything you want to know about local health services



i-PACK Health











How local are the health services?

We all want good access to local health facilities, wherever we live. To see how well **Mears Beck Close** is served, we have set out below the exact locations of hospitals, Accident & Emergency centres, GPs, pharmacies, dentists, out-of-hours medical care and walk-in clinics. Where it's available, you will find more detailed information, including the names of practitioners and their contact details.

ospitals	Approx Distance
oyal Lancaster Infirmary, Ashton Road, Lancaster, Lancashire, LA1 4RP	3.83 miles
rness General Hospital, Dalton Lane, Barrow-In-Furness, Cumbria, LA14 4LF	13.94 miles
ackpool Victoria Hospital, Whinney Heys Road, Blackpool, Lancashire, FY3 8NR	17.49 miles
estmorland General Hospital, Kendal, LA9 7RG	18.0 miles
oyal Preston Hospital, Sharoe Green Lane North, Preston, Lancashire, PR2 9HT	20.1 miles
&E	Approx Distance
oyal Lancaster Infirmary, Ashton Road, Lancaster, Lancashire, LA1 4RP	3.83 miles
rness General Hospital, Dalton Lane, Barrow-In-Furness, Cumbria, LA14 4LF	13.94 miles
ackpool Victoria Hospital, Whinney Heys Road, Blackpool, Lancashire, FY3 8NR	17.49 miles
oyal Preston Hospital, Sharoe Green Lane North, Preston, Lancashire, PR2 9HT	20.1 miles
oyal Blackburn Hospital, Haslingden Road, Blackburn, Lancashire, BB2 3HH	28,26 miles
	nyal Lancaster Infirmary, Ashton Road, Lancaster, Lancashire, LA1 4RP rness General Hospital, Dalton Lane, Barrow-In-Furness, Cumbria, LA14 4LF ackpool Victoria Hospital, Whinney Heys Road, Blackpool, Lancashire, FY3 8NR estmorland General Hospital, Kendal, LA9 7RG nyal Preston Hospital, Sharoe Green Lane North, Preston, Lancashire, PR2 9HT SE nyal Lancaster Infirmary, Ashton Road, Lancaster, Lancashire, LA1 4RP rness General Hospital, Dalton Lane, Barrow-In-Furness, Cumbria, LA14 4LF ackpool Victoria Hospital, Whinney Heys Road, Blackpool, Lancashire, FY3 8NR nyal Preston Hospital, Sharoe Green Lane North, Preston, Lancashire, PR2 9HT

i-PACK Health

	Walk-in Clinics	Approx Distance
<u>k</u> 1	Same Day Health Centre – Morecambe, Same Day Health Centre, Morecambe, Lancashire, LA4 5LY	1.35 miles
	Same Day Health Centre – Fleetwood, Same Day Health Centre, Fleetwood, Lancashire, FY7 6HP	10.96 miles
	Blackpool Victoria Hospital, Whinney Heys Road, Blackpool, Lancashire, FY3 8NR	17.49 miles
	Westmorland General Hospital, Kendal, LA9 7RG	18.0 miles
	Blackpool Nhs Walk-in Centre, Whitegate Health Centre, Blackpool, Lancashire, FY3 9ES	18.23 miles
	GPs	Approx Distance
<u></u>	GPs THE WESTGATE MED PRACTICE, THE WESTGATE MED PRACTICE, MORECAMBE, LANCASHIRE, LA4 4UZ	Approx Distance 1.3 miles
<u></u>	THE WESTGATE MED PRACTICE, THE WESTGATE MED PRACTICE,	
<u></u>	THE WESTGATE MED PRACTICE, THE WESTGATE MED PRACTICE, MORECAMBE, LANCASHIRE, LA4 4UZ	1.3 miles
<u></u>	THE WESTGATE MED PRACTICE, THE WESTGATE MED PRACTICE, MORECAMBE, LANCASHIRE, LA4 4UZ COASTAL MEDICAL GROUP, COASTAL MEDICAL GROUP, LA4 5LY	1.3 miles 1.35 miles

	Dental Surgeons	Approx Distance
	Mayo Dental Clinic, 3 Meeting House Lane, LANCASTER, Lancashire, LA1 1TJ	3.47 miles
	Central Dental Practice, Telephone House, LANCASTER, Lancashire, LA1 1AB	3.52 miles
	Mayo Dental Clinic, Dallas Road, LANCASTER, Lancashire, LA1 1TW	3.53 miles
	Lancaster Dental Clinic, 8 Aldrens Lane, LANCASTER, Lancashire, LA1 2DU	3.57 miles
	Bay Dental Partnership, 6 New Street, LANCASTER, Lancashire, LA1 1EG	3.58 miles

Disclaimer: The information represented in this section has been sourced from Experian and is based on the property's postcode.







Everything you want to know about local policing



i-PACK Policing



Understanding who polices your neighbourhood

When you move to a new area, you want to know the arrangements for local community policing. See below for essential information about police services near to **Mears Beck Close**. We have included location and contact details for the police station and wherever possible, details of police officers assigned to the area.

Your policing neighbourhood

The name of your policing neighbourhood is **Heysham North** and it has a population of **5274**.

Your Local Policing Team					
Name	Rank	Tel No.	E-mail		
Joanne Hill	Constable				
Judith Knowles	Constable				

Disclaimer: The information represented in this section has been sourced from data.police.uk.

Disclaimer: The information represented in this section has been sourced from data.police.uk.



