




See More Online

MIR: Material Info

The Material Information Affecting this Property

Friday 22nd November 2024



NORTHBOURNE STREET, GATESHEAD, NE8

Walkersxchange Estate Agents

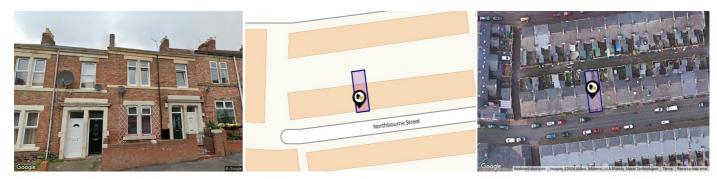
2a Gateshead Road, Sunniside 0191 440 8173 chris@walkersxchange.com www.walkersxchange.com/





Property **Overview**





Property

Туре:	Flat / Maisonette
Bedrooms:	2
Floor Area:	731 ft ² / 68 m ²
Plot Area:	0.03 acres
Council Tax :	Band A
Annual Estimate:	£1,634
Title Number:	TY143748

Tenure: Start Date: End Date: Lease Term: Term Remaining: Leasehold 09/02/1984 10/02/2083 99 years from 10 February 1984 58 years

Local Area

Local Authority:	Gateshead	
Conservation Area:	No	
Flood Risk:		
• Rivers & Seas	No Risk	
Surface Water	Low	

Estimated Broadband Speeds (Standard - Superfast - Ultrafast)









Mobile Coverage:

(based on calls indoors)



Satellite/Fibre TV Availability:







Property EPC - Certificate



	NE8	En	ergy rating
	Valid until 18.07.2033		
Score	Energy rating	Current	Potential
92+	Α		
81-91	B		
69-80	С		
55-68	D		62 D
39-54	E	49 E	
21-38	F		
1-20	G		



Property EPC - Additional Data



Additional EPC Data

Property Type:	Flat
Build Form:	Mid-Terrace
Transaction Type:	Rental
Energy Tariff:	Unknown
Main Fuel:	Mains gas (not community)
Main Gas:	Yes
Floor Level:	01
Flat Top Storey:	No
Top Storey:	0
Glazing Type:	Double glazing, unknown install date
Previous Extension:	2
Open Fireplace:	0
Ventilation:	Natural
Walls:	Solid brick, as built, no insulation (assumed)
Walls Energy:	Very Poor
Roof:	Pitched, no insulation (assumed)
Roof Energy:	Very Poor
Main Heating:	Boiler and radiators, mains gas
Main Heating Controls:	Programmer and room thermostat
Hot Water System:	From main system
Hot Water Energy Efficiency:	Good
Lighting:	Low energy lighting in 78% of fixed outlets
Floors:	(another dwelling below)
Total Floor Area:	68 m ²



Area Schools



Statths South Bank est Redheugh Bridge Roundabout	Gateshead Gase Un Gateshead Case Un Gateshead East Cemetery A167 B1426	Part Road Felling Bypass
ummenan post	Mount Pleasant	Durham Coast Line S
A184 Covert In Food T Bensham	Deckilan	Crowhall Lane Wat
shead Quays 69 Lobley Hill 68	Durham Road	Contraction of the second

		Nursery	Primary	Secondary	College	Private
•	South Street Community Primary School Ofsted Rating: Good Pupils: 226 Distance:0.22					
2	Caedmon Community Primary School Ofsted Rating: Good Pupils: 253 Distance:0.33					
3	Keser Torah Boys' School Ofsted Rating: Requires improvement Pupils: 187 Distance:0.4					
4	Dryden School Ofsted Rating: Outstanding Pupils: 65 Distance:0.43					
5	Haskel School Ofsted Rating: Good Pupils: 18 Distance:0.45					
6	Keser Girls School Ofsted Rating: Requires improvement Pupils: 340 Distance:0.48					
Ø	Gateshead Jewish Boarding School Ofsted Rating: Requires improvement Pupils: 132 Distance:0.49					
8	River Tyne Academy Gateshead Ofsted Rating: Good Pupils: 111 Distance:0.51					



Area Schools



Abys Statswood Road Handy Drive Handy Drive Redheugh Bridge Roundabout Teams 71 Dunston 70 Dunston	Mount Pleasant	nover type Pelaw
Dunston Hill hickham bickham	Deckham	lling Wardley W Follu

		Nursery	Primary	Secondary	College	Private
9	Kelvin Grove Community Primary School Ofsted Rating: Good Pupils: 387 Distance:0.51					
10	Corpus Christi Catholic Primary School, Gateshead Ofsted Rating: Outstanding Pupils: 230 Distance:0.53					
1	St Joseph's Catholic Primary School, Gateshead Ofsted Rating: Good Pupils: 191 Distance:0.55					
12	Brighton Avenue Primary School Ofsted Rating: Outstanding Pupils: 362 Distance:0.58		\checkmark			
13	Tashbar Boys Nursery Ofsted Rating: Good Pupils: 25 Distance:0.6		\checkmark			
14	Gateshead Jewish Nursery School Ofsted Rating: Good Pupils: 144 Distance:0.6					
15	St Peter's Catholic Primary School, Low Fell Ofsted Rating: Good Pupils: 213 Distance:0.6					
1 6	The Gateshead Cheder Primary School Ofsted Rating: Requires improvement Pupils: 424 Distance:0.6					

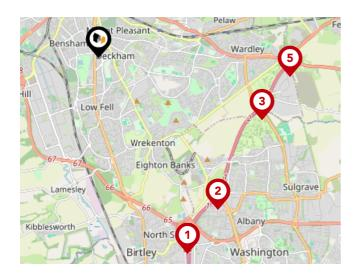


Area Transport (National)



National Rail Stations

Pin	Name	Distance
	Manors Rail Station	1.59 miles
2	Newcastle Rail Station	1.48 miles
3	Heworth Rail Station	1.68 miles





Trunk Roads/Motorways

Pin	Name	Distance
1	A1(M) J65	3.67 miles
2	A194(M) J1	3.29 miles
3	A194(M) J2	2.98 miles
4	A1(M) J64	4.83 miles
5	A194(M) J3	3.28 miles

Airports/Helipads

Pin	Name	Distance
1	Airport	7.48 miles
2	Teesside Airport	31 miles
3	Leeds Bradford Airport	74.84 miles
4	Irthington	47.92 miles

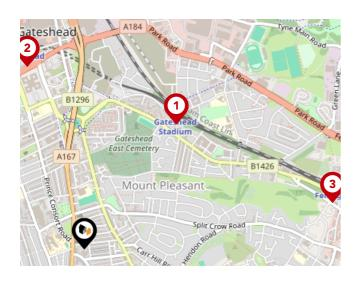


Area Transport (Local)



Bus Stops/Stations

Pin	Name	Distance
1	High Street	0.64 miles
2	High West Street-Civic Centre	0.71 miles
3	Jackson Street	0.82 miles
4	High Street - Swan Street	0.88 miles
5	Gateshead Interchange	0.87 miles





Local Connections

Pin	Name	Distance
•	Gateshead Stadium (Tyne and Wear Metro Station)	0.66 miles
2	Gateshead (Tyne and Wear Metro Station)	0.81 miles
3	Felling (Tyne and Wear Metro Station)	1.08 miles

Ferry Terminals

Pin	Name	Distance
1	Newcastle International Ferry Terminal	6.59 miles



Walkersxchange Estate Agents Data Quality

We are committed to comprehensive property data being made available upfront to make the home buying and selling process quicker, easier and cheaper. This is why we have partnered with Sprift, the UK's leading supplier of propertyspecific data.



Contains public sector information licensed under the Open Government License v3.0

The information contained within this report is for general information purposes only and to act as a guide to the best way to market your property for the asking price.

Sprift Technologies Ltd aggregate this data from a wide variety of sources and while we endeavour to keep the information up to date and correct, we make no representations or warranties of any kind, express or implied, about the completeness, accuracy, reliability, of the information or related graphics contained within this report for any purpose.

Any reliance you place on such information is therefore strictly at your own risk. In no event will we be liable for any loss or damage including without limitation, indirect or consequential loss or damage, or any loss or damage whatsoever arising from loss of data or profits arising out of, or in connection with, the use of this report.

