




See More Online

MIR: Material Info

The Material Information Affecting this Property

Wednesday 13th November 2024



BLUEBELL WYND, BACKWORTH, NEWCASTLE UPON TYNE, NE27

Walkersxchange Estate Agents

2a Gateshead Road, Sunniside 0191 440 8173 chris@walkersxchange.com www.walkersxchange.com/





Property **Overview**









Property

Detached Type:

Bedrooms:

Floor Area: 1,603 ft² / 149 m²

Plot Area: 0.08 acres Year Built: 2020 Band E **Council Tax: Annual Estimate:** £2,714 **Title Number:** TY573210

Freehold Tenure:

Local Area

Local Authority: Conservation Area:

Flood Risk:

• Rivers & Seas

Surface Water

North tyneside

No

No Risk

Medium

Estimated Broadband Speeds

(Standard - Superfast - Ultrafast)

28

1000

mb/s

mb/s





Mobile Coverage:

(based on calls indoors)













Satellite/Fibre TV Availability:



























Planning records for: 22 Bluebell Wynd Backworth Newcastle Upon Tyne NE27 0XE

Reference - 24/00693/CLPROP				
Decision:	zision: Decided			
Date:	05th June 2024			

Description:

Change of use of garden summerhouse from home office to nail treatment business plus office

Gallery **Photos**



















Gallery **Photos**



















Gallery **Photos**































BLUEBELL WYND, BACKWORTH, NEWCASTLE UPON TYNE, NE27









BLUEBELL WYND, BACKWORTH, NEWCASTLE UPON TYNE, NE27







	Bluebell Wynd, Backworth, NE27	En	ergy rating
	Valid until 05.02.2030		
Score	Energy rating	Current	Potential
92+	A		021 4
81-91	B		92 A

69-80

55-68

39-54

21-38

1-20

Property **EPC - Additional Data**



Additional EPC Data

Property Type: House

Build Form: Detached

Transaction Type: New dwelling

Energy Tariff: Standard tariff

Main Fuel: Mains gas - this is for backwards compatibility only and should not be used

Flat Top Storey: No

Top Storey: 0

Previous Extension: 0

Open Fireplace: 0

Walls: Average thermal transmittance 0.22 W/m-Â|K

Walls Energy: Very Good

Roof: Average thermal transmittance 0.10 W/m-¦K

Time and temperature zone control

Roof Energy: Very Good

Main Heating: Boiler and radiators, mains gas

Main Heating Controls:

Hot Water System: From main system

Hot Water Energy

Efficiency:

Good

Lighting: Low energy lighting in all fixed outlets

Floors: Average thermal transmittance 0.17 W/m-¦K

Total Floor Area: 149 m²

Area **Schools**





		Nursery	Primary	Secondary	College	Private
1	Backworth Park Primary School Ofsted Rating: Good Pupils: 330 Distance:0.26		\checkmark			
2	Parkside House School Ofsted Rating: Good Pupils: 54 Distance: 0.47			\checkmark		
3	Holystone Primary School Ofsted Rating: Good Pupils: 463 Distance: 0.89		\checkmark	0		
4	Amberley Primary School Ofsted Rating: Good Pupils: 408 Distance:1.07		▽			
5	Shiremoor Primary School Ofsted Rating: Good Pupils: 384 Distance:1.15		\checkmark			
6	Moorbridge Ofsted Rating: Good Pupils: 166 Distance:1.18			\checkmark		
7	Westmoor Primary School Ofsted Rating: Requires improvement Pupils: 334 Distance:1.38		\checkmark			
8	George Stephenson High School Ofsted Rating: Good Pupils: 1207 Distance:1.38			\checkmark		

Area **Schools**



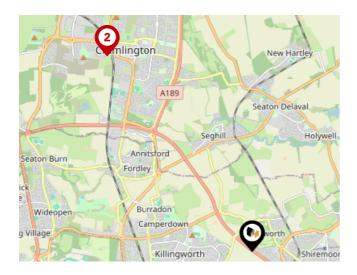


		Nursery	Primary	Secondary	College	Private
<u></u>	Percy Hedley School					
V	Ofsted Rating: Outstanding Pupils: 155 Distance:1.39					
<u></u>	Bailey Green Primary School					
•	Ofsted Rating: Outstanding Pupils: 457 Distance:1.42					
<u></u>	St Marys Catholic Primary School, Forest Hall					
V	Ofsted Rating: Good Pupils: 203 Distance:1.43					
1 20	Ivy Road Primary School					
Y	Ofsted Rating: Good Pupils: 186 Distance:1.46					
<u> </u>	Forest Hall Primary School					
1 3	Ofsted Rating: Good Pupils: 159 Distance: 1.56		✓ <u> </u>			
<u> </u>	Grasmere Academy					
14	Ofsted Rating: Good Pupils: 112 Distance: 1.58		✓			
<u> </u>	Burradon Community Primary School					
15)	Ofsted Rating: Good Pupils: 163 Distance:1.72					
<u> </u>	Seghill First School					
16	Ofsted Rating: Good Pupils: 96 Distance:1.74		\checkmark			

Area

Transport (National)





National Rail Stations

Pin	Name	Distance
•	Railway station	4.13 miles
2	Cramlington Rail Station	4.14 miles
3	Manors Rail Station	5.37 miles



Trunk Roads/Motorways

Pin	Name	Distance
1	A194(M) J3	6.57 miles
2	A194(M) J2	7.27 miles
3	A194(M) J1	8.79 miles
4	A1(M) J65	9.58 miles
5	A1(M) J64	10.72 miles



Airports/Helipads

Pin	Name	Distance
Airport		6.87 miles
2	Teesside Airport	36.73 miles
3	Leeds Bradford Airport	81.15 miles
4	Irthington	50.75 miles



Area

Transport (Local)





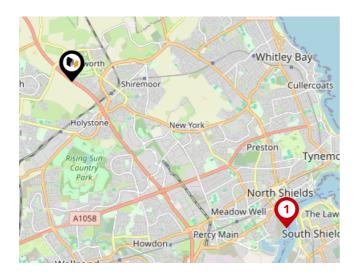
Bus Stops/Stations

Pin	Name	Distance	
1	Railway crossing	1.69 miles	
2 Blake Arms		1.71 miles	
3	Chester Grove	1.7 miles	
4	Killingworth Bus Station	1.18 miles	
5	Reid's Lane	1.72 miles	



Local Connections

Pin	Name	Distance
1	Palmersville (Tyne and Wear Metro Station)	1.11 miles
2	Northumberland Park (Tyne & Wear Metro Station)	0.8 miles
3	Shiremoor (Tyne and Wear Metro Station)	1.26 miles



Ferry Terminals

Pin	Name	Distance
1	North Shields Ferry Terminal	4.41 miles



Walkersxchange Estate Agents **Data Quality**

We are committed to comprehensive property data being made available upfront to make the home buying and selling process quicker, easier and cheaper. This is why we have partnered with Sprift, the UK's leading supplier of property-specific data.



Contains public sector information licensed under the Open Government License v3.0

The information contained within this report is for general information purposes only and to act as a guide to the best way to market your property for the asking price.

Sprift Technologies Ltd aggregate this data from a wide variety of sources and while we endeavour to keep the information up to date and correct, we make no representations or warranties of any kind, express or implied, about the completeness, accuracy, reliability, of the information or related graphics contained within this report for any purpose.

Any reliance you place on such information is therefore strictly at your own risk. In no event will we be liable for any loss or damage including without limitation, indirect or consequential loss or damage, or any loss or damage whatsoever arising from loss of data or profits arising out of, or in connection with, the use of this report.



Walkersxchange Estate Agents

2a Gateshead Road, Sunniside 0191 440 8173

chris@walkersxchange.com www.walkersxchange.com/





















