




See More Online

MIR: Material Info

The Material Information Affecting this Property

Tuesday 10th December 2024



GREYSFIELD, BACKWORTH, NEWCASTLE UPON TYNE, NE27

Walkersxchange Estate Agents

2a Gateshead Road, Sunniside 0191 440 8173 chris@walkersxchange.com www.walkersxchange.com/





Property **Overview**





Property

Detached	Tenure:	Freehold	
4			
1,367 ft ² / 127 m ²			
0.07 acres			
Band D			
£2,220			
TY584986			
	4 1,367 ft ² / 127 m ² 0.07 acres Band D £2,220	4 1,367 ft ² / 127 m ² 0.07 acres Band D £2,220	4 1,367 ft ² / 127 m ² 0.07 acres Band D £2,220

Local Area

Local Authority:	North tyneside	
Conservation Area:	No	
Flood Risk:		
• Rivers & Seas	No Risk	
• Surface Water	Very Low	

0

Estimated Broadband Speeds

(Standard - Superfast - Ultrafast)



BT









Satellite/Fibre TV Availability:







Mobile Coverage:

(based on calls indoors)

O₂ 🚦 🚳













































































GREYSFIELD, BACKWORTH, NEWCASTLE UPON TYNE, NE27



1007mm x 1639mm / 3' 4" x 5' 5"





GREYSFIELD, BACKWORTH, NEWCASTLE UPON TYNE, NE27

FIRST FLOOR	
BEDROOM 4	BATH. BEDROOM 3 NDING CYL BEDROOM 2 E/S
Master Bedroom	3507mm x4247mm / 11' 6" x 13' 11"
En-Suite	2034mm x 2246mm I 6' 8" x 7' 4"
Bedroom 2	2950mm x 3556mm I 9' 8" x 11' 8"
Bedroom 3	2950mm x 3556mm I 9' 8" x 11' 8"
Bedroom 4 29	984mm x 2875mm / 9' 1 O" x 9' 5"
Bathroom	2557mm x 1707mm / 8' 5" x 5' 7"



Property EPC - Certificate



	Greysfield, Backworth, NE27	En	ergy rating
	Valid until 25.03.2030		
Score	Energy rating	Current	Potential
92+	Α		93 A
81-91	B	84 B	
69-80	С		
55-68	D		
39-54	E		
21-38	F		
1-20	G		



Property EPC - Additional Data



Additional EPC Data

Property Type:	House
Build Form:	Detached
Transaction Type:	New dwelling
Energy Tariff:	Standard tariff
Main Fuel:	Mains gas - this is for backwards compatibility only and should not be used
Flat Top Storey:	No
Top Storey:	0
Previous Extension:	0
Open Fireplace:	0
Walls:	Average thermal transmittance 0.25 W/m-¦K
Walls Energy:	Very Good
Roof:	Average thermal transmittance 0.10 W/m-¦K
Roof Energy:	Very Good
Main Heating:	Boiler and radiators, mains gas
Main Heating Controls:	Time and temperature zone control
Hot Water System:	From main system
Hot Water Energy Efficiency:	Good
Lighting:	Low energy lighting in all fixed outlets
Floors:	Average thermal transmittance 0.15 W/m-¦K
Total Floor Area:	127 m ²



Area Schools



Alose West Bailey West Bailey Bask Bailey East Bailey East Bailey Camperdown Bask Bailey East Bailey Camperdown Camperdown Camperdown Camperdown Camperdown Camperdown Camperdown Camperdown Camperdown Camperdown Camperdown Camperdown Camperdown Camperdown Camperdown Camperdown Camperdown Camperdown Camperdown Camperdown Camperdown Camperdown Camperdown Camperdown Camperdown Camperdown Camperdown Camperdown Camperdown Camperdown Camperdown Camperdown Camperdown Camperdown Camperdown Camperdown Camperdown Camperdown Camperdown Camperdown Camperdown Camperdown Camperdown Camperdown Camperdown Camperdown Camperdown Camperdown Camperdown Camperdown Camperdown Camperdown Camperdown Camperdown Camperdown Camperdown Camperdown Camperdown Camperdown Camperdown Camperdown Camperdown Camperdown Camperdown Camperdown Camperdown Camperdown Camperdown Camperdown Camperdown Camperdown Camperdown Camperdown Camperdown Camperdown Camperdown Camperdown Camperdown Camperdown Camperdown Camperdown Camperdown Camperdown Camperdown Camperdown Camperdown Camperdown Camperdown Camperdown Camperdown Camperdown Camperdown Camperdown Camperdown Camperdown Camperdown Camperdown Camperdown Camperdown Camperdown Camperdown Camperdown Camperdown Camperdown Camperdown Camperdown Camperdown Camperdown Camperdown Camperdown Camperdown Camperdown Camperdown Camperdown Camperdown Camperdown Camperdown Camperdown Camperdown Camperdown Camperdown Camperdown Camperdown Camperdown Camperdown Camperdown Camperdown Camperdown Camperdown Camperdown Camperdown Camperdown Camperdown Camperdown Camperdown Camperdown Camperdown Camperdown Camperdown Camperdown Camperdown Camperdown Camperdown Camperdown Camperdown Camperdown Camperdown Camperdown Camperdown Camperdown Camperdown Camperdown Camperdown Camperdown Camperdown Camperdown Camperdown Camperdown Camperdown Camperdown Camperdown Camperdown Camperdown Camperdown Camperdown Camperdown Camperdown Camperdown Camperdown Camperdown Camperdown Camperdown Camperdown Camperdown Camperdown Camperdown Camperdow	° A186
East Balley Killingworth Balley	Shiremoor
Northumb Control of the second	

		Nursery	Primary	Secondary	College	Private
•	Backworth Park Primary School Ofsted Rating: Good Pupils: 330 Distance:0.35					
2	Parkside House School Ofsted Rating: Good Pupils: 54 Distance:0.47					
3	Holystone Primary School Ofsted Rating: Good Pupils: 463 Distance:0.82					
4	Amberley Primary School Ofsted Rating: Good Pupils: 408 Distance:1.04					
5	Shiremoor Primary School Ofsted Rating: Good Pupils: 384 Distance:1.13					
6	Moorbridge Ofsted Rating: Good Pupils: 166 Distance:1.2					
Ø	Percy Hedley School Ofsted Rating: Outstanding Pupils: 155 Distance:1.31					
8	Westmoor Primary School Ofsted Rating: Requires improvement Pupils: 334 Distance:1.32					



Area **Schools**

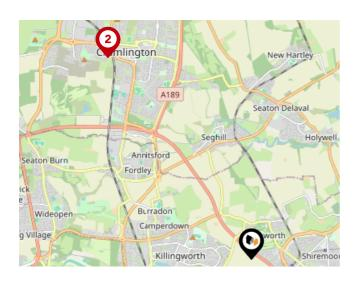


Dinnington	80 Seaton Burn Brunswick Village Wideopen Hazlerigg Village	Ann tsford Fordley B 15 n Camperdown	Seaton Delaval Holywell B1325	A193 A1148 Whitley Bay
Newcastle International Airport	79 North Gosforth	14 9 orth For (11)	Holystone New York Rising Sun Country	Cullercoats

		Nursery	Primary	Secondary	College	Private
Ŷ	George Stephenson High School Ofsted Rating: Good Pupils: 1207 Distance:1.32					
10	St Marys Catholic Primary School, Forest Hall Ofsted Rating: Good Pupils: 203 Distance:1.35					
1	Ivy Road Primary School Ofsted Rating: Good Pupils: 186 Distance:1.36					
12	Bailey Green Primary School Ofsted Rating: Outstanding Pupils: 457 Distance:1.39					
13	Forest Hall Primary School Ofsted Rating: Good Pupils: 159 Distance:1.47		\checkmark			
14	Grasmere Academy Ofsted Rating: Good Pupils: 112 Distance:1.54					
(15)	Burradon Community Primary School Ofsted Rating: Good Pupils: 163 Distance:1.72					
16	Seghill First School Ofsted Rating: Good Pupils: 96 Distance:1.83					



Area Transport (National)



National Rail Stations

Pin	Name	Distance
1	Railway station	4.2 miles
2	Cramlington Rail Station	4.2 miles
3	Manors Rail Station	5.27 miles





Trunk Roads/Motorways

Pin	Name	Distance
1	A194(M) J3	6.48 miles
2	A194(M) J2	7.17 miles
3	A194(M) J1	8.69 miles
4	A1(M) J65	9.48 miles
5	A1(M) J64	10.62 miles

Airports/Helipads

Pin	Name	Distance
1	Airport	6.85 miles
2	Teesside Airport	36.63 miles
3	Leeds Bradford Airport	81.05 miles
4	Irthington	50.71 miles



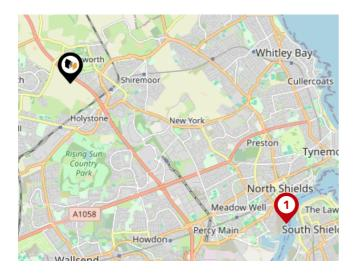
Area Transport (Local)



Bus Stops/Stations

Pin	Name	Distance
	Briardene Way-Priory Ave	0.08 miles
2	Backworth Castle Park	0.15 miles
3	Briardene Way- Killingworth Ave	0.18 miles
4	Killingworth Lane	0.27 miles
5	Killingworth Lane	0.25 miles





Local Connections

Pin	Name	Distance
•	Palmersville (Tyne and Wear Metro Station)	1 miles
2	Northumberland Park (Tyne & Wear Metro Station)	0.77 miles
3	Shiremoor (Tyne and Wear Metro Station)	1.28 miles

Ferry Terminals

Pin	Name	Distance
•	North Shields Ferry Terminal	4.37 miles



Walkersxchange Estate Agents Data Quality

We are committed to comprehensive property data being made available upfront to make the home buying and selling process quicker, easier and cheaper. This is why we have partnered with Sprift, the UK's leading supplier of propertyspecific data.



Contains public sector information licensed under the Open Government License v3.0

The information contained within this report is for general information purposes only and to act as a guide to the best way to market your property for the asking price.

Sprift Technologies Ltd aggregate this data from a wide variety of sources and while we endeavour to keep the information up to date and correct, we make no representations or warranties of any kind, express or implied, about the completeness, accuracy, reliability, of the information or related graphics contained within this report for any purpose.

Any reliance you place on such information is therefore strictly at your own risk. In no event will we be liable for any loss or damage including without limitation, indirect or consequential loss or damage, or any loss or damage whatsoever arising from loss of data or profits arising out of, or in connection with, the use of this report.

