



Plots 3 & 5 are adjoining industrial outdoor storage plots of 2.06 acres and 1.14 acres totalling 3.2 acres if combined. Plot 3 comprises part compacted hardcore and part semi-hard ground. Plot 5 is of predominately compacted hardcore. Both sites are fenced and gated and benefit from mains water and power. Plot 3 has the benefit of a railhead, the use of which is subject to regulatory approval.

Plots 4, 6A, 6B & 7 are industrial outdoor storage plots of 1.49, 0.51, 0.35, 0.53 and 0.48 acres respectively totalling 3.36 acres. Each plot comprises mainly compacted hardcore and are fenced and gated and benefit from mains water and power. Plot 7 has the benefit of workshop / storage building totalling approximately 500 sq ft GIA.

The estate is gated and has on site security stationed at the entrance. Link Park operates restricted hours of usage for the site between 6 am - 6 pm on Weekdays and 7am - 2pm on Weekends.





	sq ft (approx GEA)	sq m (approx GEA)	Acres
Plot 3	89,731	8,336	2.06



Railhead to Plot 3 subject to regulatory approval



IOS Classification -



Can be combined with plot 4 or plot 5



Compacted hardcore and part semi-hard ground






	sq ft (approx GEA)	sq m (approx GEA)	Acres
Plot 4	64,970	6,036	1.49

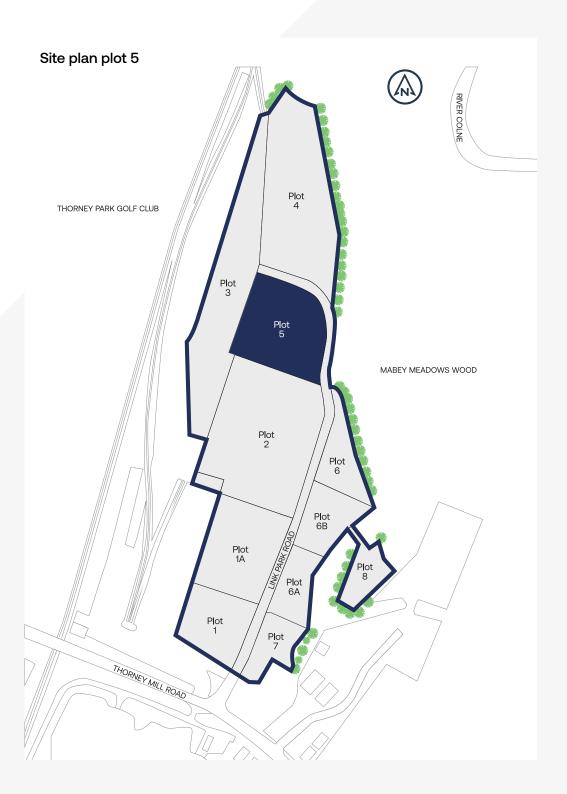


IOS Classification - class 2



Can be combined with plot 3 or plot 5





	sq ft (approx GEA)	sq m (approx GEA)	Acres
Plot 5	49,785	4,625	1.14




IOS Classification - class 2



Can be combined with plot 3 or plot 4



Compacted hardcore






	sq ft (approx GEA)	sq m (approx GEA)	Acres
Plot 6	22,071	2,050	0.51



IOS Classification - class 2







	sq ft (approx GEA)	sq m (approx GEA)	Acres
Plot 6A	15,450	1,435	0.35



IOS Classification - class 2








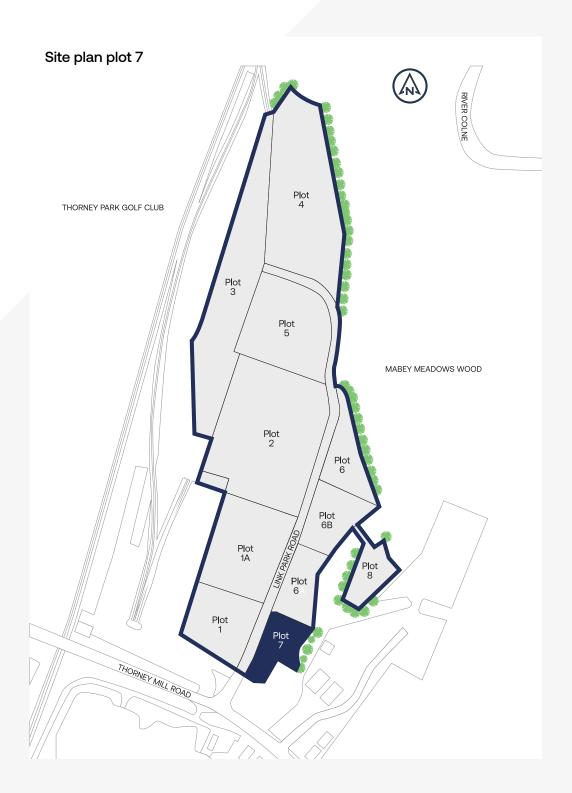
	sq ft (approx GEA)	sq m (approx GEA)	Acres
Plot 6B	23,145	2,150	0.53



IOS Classification - class 2








Plot 7	sq ft (approx GEA)	sq m (approx GEA)	Acres
Building	500	46	
Yard	20,991	1,950	0.48
Total	21,491	1,996	0.48



IOS Classification - class 2





Link Park Heathrow

Link Park Road, Heathrow, UB7 7EZ

Rent

Price on application.

EPC

Exempt.

VAT

Rent is subject to VAT.

Legal Costs

Each party to bear their own legal costs.

Anti-Money Laundering Regulations

In order to discharge its legal obligations, including under applicable anti-money laundering regulations, the successful applicant will agree to provide certain information when Heads of Terms are agreed.

Terms

All plots are available individually or as a whole by way of a new full repairing and insuring lease.

Viewing / Further Information



Gus Haslam

T 07885 596 877 gus.haslam@knightfrank.com

Elliot Evans

T 07870 802 628 elliot.evans@knightfrank.com

Mileway

Thomas Sykes T 0113 868 3776 Yorkshire@mileway.com



Archie Dupree

T 07393 259 922 archie.dupree@carterjonas.co.uk

Andrew Smith

T 07919 326 085 andrew.smith@carterjonas.co.uk

Location

Link Park Heathrow is one of the premier established open storage estates in West London.

Situated on Thorney Mill Road, the estate is well located with excellent road access to the M4 (Junction 5 - 3.6 miles), M25 (junction 15 - 5.5 miles) and the M40 (Junction 1 - 5.5 miles).



By Air

Located in the West Drayton area, Link Park is just north of Heathrow Airport, only 4.6 miles away Additionally, the Cargo Terminal is just 7.6 miles away.



By Rail

There is also strong rail connectivity with West Drayton and Iver train stations providing direct lines to Central London, Slough and Reading.

