



See More Online

KFB: Key Facts For Buyers

A Guide to This Property & the Local Area Friday 20th December 2024



19, ST. JAMES PLACE WEST, PLYMOUTH, PL1

Lang Town & Country

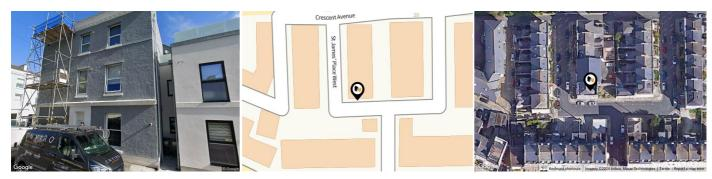
6 The Broadway Plymstock Plymouth PL9 7AU 01752 456000 Natalie@langtownandcountry.com www.langtownandcountry.com





Property **Overview**





Property

Туре:	Flat / Maisonette
Bedrooms:	1
Floor Area:	484 ft ² / 45 m ²
Council Tax :	Band A
Annual Estimate:	£1,477

Local Area

Local Authority:	City of plymouth
Conservation Area:	The Hoe
Flood Risk:	
 Rivers & Seas 	No Risk

- Surface Water
- No Risk Very Low

Estimated Broadband Speeds

(Standard - Superfast - Ultrafast)

80

mb/s

1









Mobile Coverage:

(based on calls indoors)



Satellite/Fibre TV Availability:





Property EPC - Certificate



	19 St. James Place West, PLYMOUTH, PL1	Ene	ergy rating
	Valid until 01.10.2028		
Score	Energy rating	Current	Potential
92+	Α		
81-91	B		
69-80	С		74 c
55-68	D	61 D	
39-54	E		
21-38	F		
1-20	G		



Property EPC - Additional Data



Additional EPC Data

Property Type:	Mid-floor flat
Walls:	Granite or whinstone, as built, no insulation (assumed)
Walls Energy:	Very poor
Roof:	(another dwelling above)
Window:	Fully double glazed
Window Energy:	Average
Main Heating:	Boiler and radiators, mains gas
Main Heating Energy:	Good
Main Heating Controls:	Programmer, room thermostat and TRVs
Main Heating Controls Energy:	Good
Hot Water System:	From main system
Hot Water Energy Efficiency:	Good
Lighting:	Low energy lighting in all fixed outlets
Lighting Energy:	Very good
Floors:	(another dwelling below)
Secondary Heating:	Room heaters, electric
Total Floor Area:	45 m ²



Area **Schools**



Devonport
rge High School a game and a game and a game a
The second
Princess Stonehouse 3 B3240
vachis uwwwwwwwwwwwwwwwwwwwwwwwwwwwwwwwwwwww

		Nursery	Primary	Secondary	College	Private
•	St Andrew's Cof E VA Primary School Ofsted Rating: Good Pupils: 208 Distance:0.07					
2	St Peter's CofE Primary School Ofsted Rating: Good Pupils: 154 Distance:0.27					
3	Millbay Academy Ofsted Rating: Good Pupils: 545 Distance:0.27					
4	The Cathedral School of St Mary Ofsted Rating: Requires improvement Pupils: 109 Distance:0.45					
5	Pilgrim Primary Academy Ofsted Rating: Outstanding Pupils: 390 Distance:0.48					
6	ACE Schools Plymouth Ofsted Rating: Good Pupils: 233 Distance:0.53					
Ø	High Street Primary Academy Ofsted Rating: Good Pupils: 140 Distance:0.6					
8	Arts University Plymouth Ofsted Rating: Good Pupils:0 Distance:0.6					



Area Schools



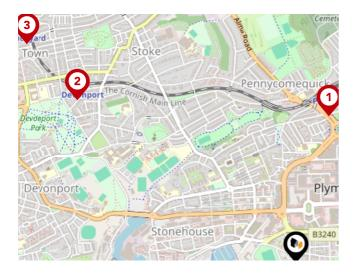
A374 Pevonport Park: 13 Devonport	rish Main Line 13	equick Plymouth 11 University Of Plymouth Plymouth A374 10	Lipson Mot St.Judes
HMNB Devonport Phythouth, T	Stonehouse Millbay Vest H	Plymouth Hoe	Cattedown

		Nursery	Primary	Secondary	College	Private
9	St George's CofE Primary Academy Ofsted Rating: Good Pupils: 90 Distance:0.64					
10	Holy Cross Catholic Primary School Ofsted Rating: Good Pupils: 306 Distance:0.75		\checkmark			
	Fletewood School at Derry Villas Ofsted Rating: Good Pupils: 58 Distance:0.76					
12	Devonport High School for Boys Ofsted Rating: Good Pupils: 1231 Distance:0.78					
13	Stuart Road Primary Academy Ofsted Rating: Good Pupils: 189 Distance:0.79		\checkmark			
14	Mount Street Primary School Ofsted Rating: Good Pupils: 258 Distance:0.81					
15	Plymouth High School for Girls Ofsted Rating: Good Pupils: 816 Distance:0.95					
10	City College Plymouth Ofsted Rating: Good Pupils:0 Distance:1					



Area Transport (National)





National Rail Stations

Pin	Name	Distance
1	Plymouth Rail Station	0.71 miles
2	Devonport Rail Station	1.29 miles
3	Dockyard (Plymouth) Rail Station	1.64 miles



Trunk Roads/Motorways

Pin	Name	Distance
	M5 J31	35.22 miles
2	M5 J30	38.37 miles
3	M5 J29	39.15 miles
4	M5 J28	47.84 miles



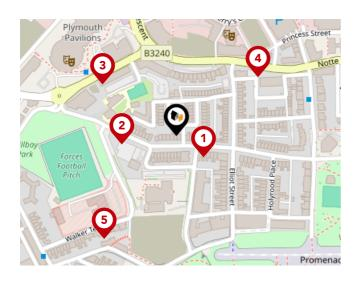
Airports/Helipads

Pin	Name	Distance
	Glenholt	4.15 miles
2	Exeter Airport	40.79 miles
3	St Mawgan	38.22 miles
4	Јорра	69.72 miles



Area Transport (Local)





Bus Stops/Stations

Pin	Name	Distance
•	Leigham Street	0.04 miles
2	St Andrews School	0.07 miles
3	New Continental Hotel	0.11 miles
4	Athenaeum Place	0.12 miles
5	Walker Terrace	0.15 miles



Ferry Terminals

Pin	Name	Distance
1	Plymouth Ferry Terminal	0.45 miles
2	Plymouth (Barbican) Landing Stage	0.59 miles
3	Plymouth Stonehouse Ferry Terminal	0.77 miles



Agent **Disclaimer**



Important - Please Read

These particulars do not constitute any part of an offer or contract. All statements in these details are made without liability on the part of Lang Town & Country or the seller.

They should not be relied upon as a statement or representation of fact and, although believed to be correct, are not guaranteed and form no part of an offer or contract. Any intending buyers must satisfy themselves as to their correctness.

Please note that all appliances and heating systems are not tested by Lang Town & Country and therefore no warranties can be given as to their good working order.



Lang Town & Country **Data Quality**

We are committed to comprehensive property data being made available upfront to make the home buying and selling process quicker, easier and cheaper. This is why we have partnered with Sprift, the UK's leading supplier of propertyspecific data.



Contains public sector information licensed under the Open Government License v3.0

The information contained within this report is for general information purposes only and to act as a guide to the best way to market your property for the asking price.

Sprift Technologies Ltd aggregate this data from a wide variety of sources and while we endeavour to keep the information up to date and correct, we make no representations or warranties of any kind, express or implied, about the completeness, accuracy, reliability, of the information or related graphics contained within this report for any purpose.

Any reliance you place on such information is therefore strictly at your own risk. In no event will we be liable for any loss or damage including without limitation, indirect or consequential loss or damage, or any loss or damage whatsoever arising from loss of data or profits arising out of, or in connection with, the use of this report.



Lang Town & Country

6 The Broadway Plymstock Plymouth PL9 7AU 01752 456000 Natalie@langtownandcountry.com www.langtownandcountry.com











Agency





Office for National Statistics





Valuation Office Agency

