



See More Online

KFB: Key Facts For Buyers

A Guide to This Property & the Local Area Monday 07th April 2025



LORRIMORE AVENUE, PLYMOUTH, PL2

Lang Town & Country

6 The Broadway Plymstock Plymouth PL9 7AU 01752 456000 Natalie@langtownandcountry.com www.langtownandcountry.com





Property **Overview**





Property

Туре:	Terraced	Tenure:	Freehold	
Bedrooms:	3			
Plot Area:	0.02 acres			
Year Built :	1900-1929			
Council Tax :	Band B			
Annual Estimate:	£1,809			
Title Number:	DN413776			

Local Area

Local Authority:	City of plymouth		
Conservation Area:	No		
Flood Risk:			
• Rivers & Seas	Very low		
 Surface Water 	Very low		

Estimated Broadband Speeds

(Standard - Superfast - Ultrafast)

80

mb/s









Mobile Coverage:

(based on calls indoors)



Satellite/Fibre TV Availability:







Area **Schools**



ehall HMNB Devonport 8	4386 A386
B3396 1	Ford Milehouse
Depot	Stoke
A374 Devoiport. Torpoint	Pennycomequick Pennycomequick Plymouth Greent Conversity Conversity Conversity

		Nursery	Primary	Secondary	College	Private
•	College Road Primary School Ofsted Rating: Good Pupils: 204 Distance:0.21					
2	Ford Primary School Ofsted Rating: Requires improvement Pupils: 214 Distance:0.24					
3	Morice Town Primary Academy Ofsted Rating: Good Pupils: 185 Distance:0.38					
4	UTC Plymouth Ofsted Rating: Good Pupils: 551 Distance:0.46					
5	Stoke Damerel Primary Academy Ofsted Rating: Good Pupils: 400 Distance:0.48					
6	Scott Medical and Healthcare College Ofsted Rating: Good Pupils: 233 Distance:0.51					
Ø	Stoke Damerel Community College Ofsted Rating: Good Pupils: 1301 Distance:0.51					
3	Drake Primary Academy Ofsted Rating: Good Pupils: 173 Distance:0.55					



Area Schools



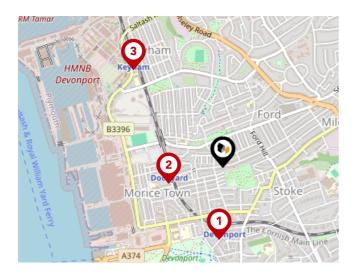
	Barton Weston Mill North Prospect	Manadon Roundabour Pennycross Peverell	Austin Farm Forder Valley Interchang Deer Park Higher Compton
Seemen States	HMNB Ke 9		Lower Compton Efford
	Milehous		Laira
A374	Morice Town Stoke	Mutley	Lipson Vale
		nycomequick Greenbanl	Mount Gould
Torpoint	0 00		St.Judes Ch
HMS Roleigh cornwall	De port,	Plymouth	
	Stonehouse	Barbican	Cattedown

		Nursery	Primary	Secondary	College	Private
Ŷ	Keyham Barton Catholic Primary School Ofsted Rating: Good Pupils: 146 Distance:0.56					
10	City College Plymouth Ofsted Rating: Good Pupils:0 Distance:0.67					
1	Stuart Road Primary Academy Ofsted Rating: Good Pupils: 189 Distance:0.74					
12	Devonport High School for Boys Ofsted Rating: Good Pupils: 1231 Distance:0.75					
13	St Joseph's Catholic Primary School Ofsted Rating: Good Pupils: 206 Distance:0.79					
•	Marlborough Primary Academy Ofsted Rating: Good Pupils: 111 Distance:0.83					
15	Mayflower Academy Ofsted Rating: Outstanding Pupils: 458 Distance:0.86					
10	Ham Drive Nursery School and Day Care Ofsted Rating: Good Pupils: 78 Distance:0.89					



Area Transport (National)





National Rail Stations

Pin	Name	Distance
1	Devonport Rail Station	0.34 miles
2	Dockyard (Plymouth) Rail Station	0.27 miles
3	Keyham Rail Station	0.63 miles



Bristol Wells 3 Truro Truro Truro SI Peter P

Trunk Roads/Motorways

Pin	Name	Distance
	M5 J31	35.37 miles
2	M5 J30	38.5 miles
3	M5 J29	39.24 miles
4	M5 J28	47.77 miles

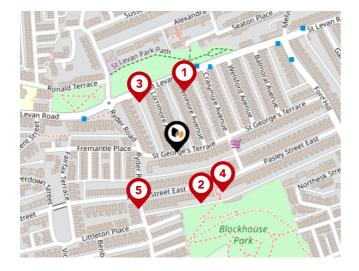
Airports/Helipads

Pin	Name	Distance
1	Glenholt	3.79 miles
2	Exeter Airport	40.93 miles
3	St Mawgan	37.07 miles
4	Joppa	69.03 miles



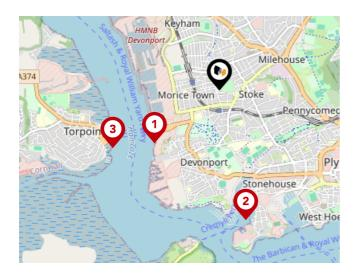
Area Transport (Local)





Bus Stops/Stations

Pin	Name	Distance
1	Craigmore Avenue	0.07 miles
2	Pasley Street East	0.07 miles
3	Ryder Road	0.07 miles
4	Pasley Street East	0.07 miles
5	Ryder Road	0.08 miles



Ferry Terminals

Pin	Name	Distance
1	Devonport Ferry Terminal	0.79 miles
2	Plymouth Stonehouse Ferry Terminal	1.26 miles
3	Torpoint Ferry Terminal	1.14 miles



Agent **Disclaimer**



Important - Please Read

These particulars do not constitute any part of an offer or contract. All statements in these details are made without liability on the part of Lang Town & Country or the seller.

They should not be relied upon as a statement or representation of fact and, although believed to be correct, are not guaranteed and form no part of an offer or contract. Any intending buyers must satisfy themselves as to their correctness.

Please note that all appliances and heating systems are not tested by Lang Town & Country and therefore no warranties can be given as to their good working order.



Lang Town & Country **Data Quality**

We are committed to comprehensive property data being made available upfront to make the home buying and selling process quicker, easier and cheaper. This is why we have partnered with Sprift, the UK's leading supplier of propertyspecific data.



Contains public sector information licensed under the Open Government License v3.0

The information contained within this report is for general information purposes only and to act as a guide to the best way to market your property for the asking price.

Sprift Technologies Ltd aggregate this data from a wide variety of sources and while we endeavour to keep the information up to date and correct, we make no representations or warranties of any kind, express or implied, about the completeness, accuracy, reliability, of the information or related graphics contained within this report for any purpose.

Any reliance you place on such information is therefore strictly at your own risk. In no event will we be liable for any loss or damage including without limitation, indirect or consequential loss or damage, or any loss or damage whatsoever arising from loss of data or profits arising out of, or in connection with, the use of this report.



Lang Town & Country

6 The Broadway Plymstock Plymouth PL9 7AU 01752 456000 Natalie@langtownandcountry.com www.langtownandcountry.com












Agency







Office for National Statistics





Valuation Office Agency

