




See More Online

# KFB: Key Facts For Buyers

A Guide to This Property & the Local Area

Wednesday 05<sup>th</sup> February 2025



### 6, WOODSIDE, PLYMOUTH, PL4

#### **Lang Town & Country**

6 The Broadway Plymstock Plymouth PL9 7AU 01752 456000

Natalie@langtownandcountry.com www.langtownandcountry.com









## Property **Overview**









#### **Property**

Flat / Maisonette Type:

**Bedrooms:** 2

Floor Area:  $818 \text{ ft}^2 / 76 \text{ m}^2$ 

**Council Tax:** Band A **Annual Estimate:** £1,477

#### **Local Area**

**Local Authority: Conservation Area:** 

Flood Risk:

• Rivers & Seas

Surface Water

Plymouth No

No Risk

Very Low

**Estimated Broadband Speeds** 

(Standard - Superfast - Ultrafast)

14 mb/s

**79** mb/s

1000 mb/s







#### **Mobile Coverage:**

(based on calls indoors)













Satellite/Fibre TV Availability:





















6 WOODSIDE, PLYMOUTH, PL4	Energy rating
	C

Valid until 08.09.2024					
Score	Energy rating	Current	Potential		
92+	A				
81-91	В		81   B		
69-80	C	77   C	OILP		
55-68	D				
39-54	E				
21-38	F				
1-20	G				

## Property

### **EPC - Additional Data**



#### **Additional EPC Data**

**Property Type:** Mid-floor flat

Walls: Cavity wall, filled cavity

Walls Energy: Good

**Roof:** (another dwelling above)

Window: Fully double glazed

**Window Energy:** Average

Main Heating: Boiler and radiators, mains gas

**Main Heating** 

**Energy:** 

Good

Main Heating **Controls:** 

Programmer, TRVs and bypass

**Main Heating** 

**Controls Energy:** 

Average

**Hot Water System:** From main system

**Hot Water Energy** 

**Efficiency:** 

Good

**Lighting:** No low energy lighting

**Lighting Energy:** Very poor

Floors: (other premises below)

**Secondary Heating:** None

**Total Floor Area:**  $76 \, \text{m}^2$ 

# Area **Schools**





		Nursery	Primary	Secondary	College	Private
1	Salisbury Road Primary School Ofsted Rating: Good   Pupils: 381   Distance:0.23		<b>✓</b>			
2	Mount Street Primary School Ofsted Rating: Good   Pupils: 258   Distance:0.29		<b>▽</b>			
3	Plymouth High School for Girls Ofsted Rating: Good   Pupils: 816   Distance:0.39			$\checkmark$		
4	Holy Cross Catholic Primary School Ofsted Rating: Good   Pupils: 306   Distance:0.4		<b>▽</b>			
5	Lipson Vale Primary School Ofsted Rating: Good   Pupils: 405   Distance:0.48		<b>✓</b>			
6	Arts University Plymouth Ofsted Rating: Good   Pupils:0   Distance:0.49			$\checkmark$		
7	Fletewood School at Derry Villas Ofsted Rating: Good   Pupils: 58   Distance:0.53		<b>✓</b>			
8	Plymouth College Ofsted Rating: Not Rated   Pupils: 513   Distance:0.58			$\checkmark$		

# Area **Schools**



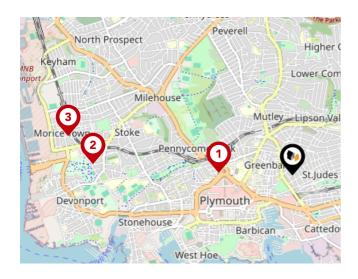


		Nursery	Primary	Secondary	College	Private
9	ACE Schools Plymouth Ofsted Rating: Good   Pupils: 233   Distance:0.59			$\checkmark$		
10	Prince Rock Primary School Ofsted Rating: Outstanding   Pupils: 408   Distance:0.63		<b>▽</b>			
11)	Hyde Park Infants' School Ofsted Rating: Not Rated   Pupils: 243   Distance:0.7		<b>▽</b>			
12	Hyde Park Junior School Ofsted Rating: Good   Pupils: 355   Distance:0.74		<b>✓</b>			
13	Pilgrim Primary Academy Ofsted Rating: Outstanding   Pupils: 390   Distance: 0.83		<b>✓</b>			
14	Lipson Co-operative Academy Ofsted Rating: Good   Pupils: 1102   Distance: 0.84			$\checkmark$		
15	Laira Green Primary School Ofsted Rating: Good   Pupils: 230   Distance:0.99		<b>✓</b>			
16	The Cathedral School of St Mary Ofsted Rating: Requires improvement   Pupils: 109   Distance:1.02		$\checkmark$			

### Area

## **Transport (National)**





#### National Rail Stations

Pin	Name	Distance
1	Plymouth Rail Station	0.69 miles
2	Devonport Rail Station	1.89 miles
3	Dockyard (Plymouth) Rail Station	2.15 miles



#### Trunk Roads/Motorways

Pin	Name	Distance
1	M5 J31	34.14 miles
2	M5 J30	37.29 miles
3	M5 J29	38.07 miles
4	M5 J28	46.77 miles



#### Airports/Helipads

Pin	Name	Distance
1	Glenholt	3.24 miles
2	Exeter Airport	39.71 miles
3	St Mawgan	38.97 miles
4	Joppa	70.71 miles



### Area

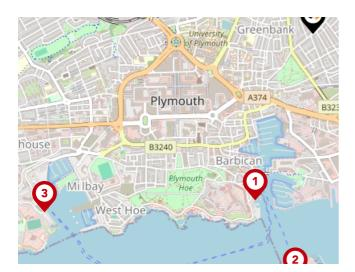
## **Transport (Local)**





#### Bus Stops/Stations

Pin	Name	Distance
1	Freedom Park	0.06 miles
2	Diamond Avenue	0.11 miles
3	Hospital Road	0.11 miles
4	Lipson Court	0.15 miles
5	Greenbank Road	0.14 miles



#### Ferry Terminals

Pin	Name	Distance
1	Plymouth (Barbican) Landing Stage	0.83 miles
2	Plymouth Mount Batten Ferry Landing	1.16 miles
3	Plymouth Ferry Terminal	1.52 miles



# Agent **Disclaimer**



#### Important - Please Read

These particulars do not constitute any part of an offer or contract. All statements in these details are made without liability on the part of Lang Town & Country or the seller.

They should not be relied upon as a statement or representation of fact and, although believed to be correct, are not guaranteed and form no part of an offer or contract. Any intending buyers must satisfy themselves as to their correctness.

Please note that all appliances and heating systems are not tested by Lang Town & Country and therefore no warranties can be given as to their good working order.



# Lang Town & Country **Data Quality**

We are committed to comprehensive property data being made available upfront to make the home buying and selling process quicker, easier and cheaper. This is why we have partnered with Sprift, the UK's leading supplier of property-specific data.



## Contains public sector information licensed under the Open Government License v3.0

The information contained within this report is for general information purposes only and to act as a guide to the best way to market your property for the asking price.

Sprift Technologies Ltd aggregate this data from a wide variety of sources and while we endeavour to keep the information up to date and correct, we make no representations or warranties of any kind, express or implied, about the completeness, accuracy, reliability, of the information or related graphics contained within this report for any purpose.

Any reliance you place on such information is therefore strictly at your own risk. In no event will we be liable for any loss or damage including without limitation, indirect or consequential loss or damage, or any loss or damage whatsoever arising from loss of data or profits arising out of, or in connection with, the use of this report.



#### Lang Town & Country

6 The Broadway Plymstock Plymouth PL9 7AU

01752 456000

Natalie@langtownandcountry.com www.langtownandcountry.com





















