




KFB: Key Facts For Buyers

A Guide to This Property & the Local Area

Tuesday 28th January 2025



THE OLD LAUNDRY, PLYMOUTH, PL1

Lang Town & Country

6 The Broadway Plymstock Plymouth PL9 7AU 01752 456000

Natalie@langtownandcountry.com www.langtownandcountry.com





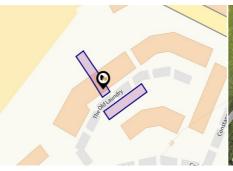




Property **Overview**









Property

Type: Terraced

Bedrooms: 3

Plot Area: 0.06 acres
Year Built: 1999
Council Tax: Band C
Annual Estimate: £1,969
Title Number: DN425110

Tenure: Freehold

Local Area

Local Authority: City
Conservation Area: Roy

Flood Risk:

- Rivers & Seas
- Surface Water

City of plymouth Royal Naval Hospital

No Risk

Low

Estimated Broadband Speeds

(Standard - Superfast - Ultrafast)

6 mb/s

65 mb/s

1000 mb/s







Mobile Coverage:

(based on calls indoors)













Satellite/Fibre TV Availability:













Area **Schools**





		Nursery	Primary	Secondary	College	Private
1	Devonport High School for Boys Ofsted Rating: Good Pupils: 1231 Distance: 0.15			lacksquare		
2	High Street Primary Academy Ofsted Rating: Good Pupils: 140 Distance: 0.19		\checkmark			
3	Stuart Road Primary Academy Ofsted Rating: Good Pupils: 189 Distance: 0.26		▽			
4	The Cathedral School of St Mary Ofsted Rating: Requires improvement Pupils: 109 Distance:0.35		✓			
5	Stoke Damerel Primary Academy Ofsted Rating: Good Pupils: 400 Distance:0.4		▽			
6	St Peter's CofE Primary School Ofsted Rating: Good Pupils: 154 Distance:0.4		\checkmark			
7	City College Plymouth Ofsted Rating: Good Pupils:0 Distance:0.4			\checkmark		
8	Millbay Academy Ofsted Rating: Good Pupils: 545 Distance:0.41		\checkmark	\checkmark		

Area **Schools**



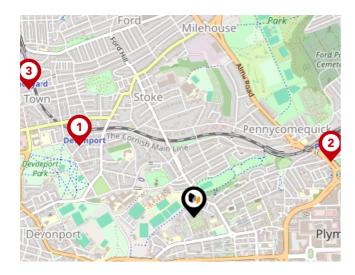


		Nursery	Primary	Secondary	College	Private
②	Pilgrim Primary Academy Ofsted Rating: Outstanding Pupils: 390 Distance: 0.54		\checkmark			
10	Scott Medical and Healthcare College Ofsted Rating: Good Pupils: 233 Distance:0.54			\checkmark		
11	Stoke Damerel Community College Ofsted Rating: Good Pupils: 1301 Distance:0.54			\checkmark		
12	St Andrew's Cof E VA Primary School Ofsted Rating: Good Pupils: 208 Distance: 0.6		\checkmark			
13	St Joseph's Catholic Primary School Ofsted Rating: Good Pupils: 206 Distance:0.7		\checkmark			
14	St George's CofE Primary Academy Ofsted Rating: Good Pupils: 90 Distance:0.72		\checkmark			
1 5	UTC Plymouth Ofsted Rating: Good Pupils: 551 Distance:0.81			\checkmark		
16)	Fletewood School at Derry Villas Ofsted Rating: Good Pupils: 58 Distance: 0.86		\checkmark			

Area

Transport (National)





National Rail Stations

Pin	Name	Distance
1	Devonport Rail Station	0.64 miles
2	Plymouth Rail Station	0.7 miles
3	Dockyard (Plymouth) Rail Station	0.99 miles



Trunk Roads/Motorways

Pin	Name	Distance
1	M5 J31	35.35 miles
2	M5 J30	38.49 miles
3	M5 J29	39.26 miles
4	M5 J28	47.88 miles



Airports/Helipads

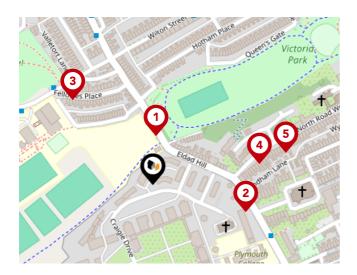
Pin	Name	Distance
•	Glenholt	4 miles
2	Exeter Airport	40.92 miles
3	St Mawgan	37.68 miles
4	Joppa	69.35 miles



Area

Transport (Local)





Bus Stops/Stations

Pin	Name	Distance
1	Millbridge	0.06 miles
2	Wyndham Lane	0.11 miles
3	Wilton Road	0.14 miles
4	Wantage Gardens	0.13 miles
5	Wantage Gardens	0.16 miles



Ferry Terminals

Pin	Name	Distance
1	Plymouth Ferry Terminal	0.61 miles
2	Plymouth Stonehouse Ferry Terminal	0.61 miles
3	Royal William Yard Ferry Landing	0.86 miles



Agent **Disclaimer**



Important - Please Read

These particulars do not constitute any part of an offer or contract. All statements in these details are made without liability on the part of Lang Town & Country or the seller.

They should not be relied upon as a statement or representation of fact and, although believed to be correct, are not guaranteed and form no part of an offer or contract. Any intending buyers must satisfy themselves as to their correctness.

Please note that all appliances and heating systems are not tested by Lang Town & Country and therefore no warranties can be given as to their good working order.



Lang Town & Country **Data Quality**

We are committed to comprehensive property data being made available upfront to make the home buying and selling process quicker, easier and cheaper. This is why we have partnered with Sprift, the UK's leading supplier of property-specific data.



Contains public sector information licensed under the Open Government License v3.0

The information contained within this report is for general information purposes only and to act as a guide to the best way to market your property for the asking price.

Sprift Technologies Ltd aggregate this data from a wide variety of sources and while we endeavour to keep the information up to date and correct, we make no representations or warranties of any kind, express or implied, about the completeness, accuracy, reliability, of the information or related graphics contained within this report for any purpose.

Any reliance you place on such information is therefore strictly at your own risk. In no event will we be liable for any loss or damage including without limitation, indirect or consequential loss or damage, or any loss or damage whatsoever arising from loss of data or profits arising out of, or in connection with, the use of this report.



Lang Town & Country

6 The Broadway Plymstock Plymouth PL9 7AU

01752 456000

Natalie@langtownandcountry.com www.langtownandcountry.com





















