




See More Online

# KFB: Key Facts For Buyers

A Guide to This Property & the Local Area

Monday 12<sup>th</sup> August 2024



### 12, NORTH ROAD EAST, PLYMOUTH, PL4

#### Lang Town & Country

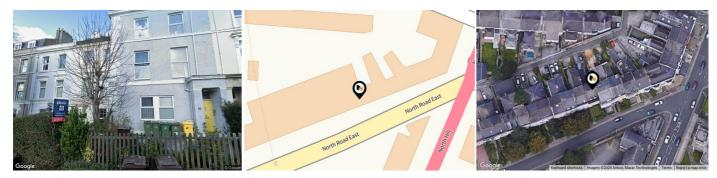
6 The Broadway Plymstock Plymouth PL9 7AU 01752 456000 Natalie@langtownandcountry.com www.langtownandcountry.com





### Property **Overview**





#### Property

Туре:	Flat / Maisonette
Bedrooms:	2
Council Tax :	Band A
Annual Estimate:	£1,477

#### Local Area

Lo	Local Authority:		
C	<b>Conservation Area:</b>		
FI	ood Risk:		
•	Rivers & Seas		

Surface Water

No Risk Very Low

Plymouth

No

### Estimated Broadband Speeds

(Standard - Superfast - Ultrafast)









#### Mobile Coverage:

(based on calls indoors)



Satellite/Fibre TV Availability:





### Area **Schools**



Cent	ral	Mannam	ead	
Ford Milehouse Par	K The lot of the lot o			
			VIII M	Laira B3
	Ford Park	5	u Jan M	
	40 Cemetery	Mutley	Lipson Vale	and the second se
Stole		Find Int		and the second second
Stoke				
			THU -	T Solt
Pennyc	omequick	ô h	Lipson	
Devonport The Corniste Main Line	Plymouth 2		ITTAL	Mount Gould
		G bank		
	TTO DE CONTRACTOR			
			St.Judes	
	4			
nport	Plymouth	A374		
		B323	8	

		Nursery	Primary	Secondary	College	Private
1	Plymouth High School for Girls Ofsted Rating: Good   Pupils: 816   Distance:0.06					
2	Fletewood School at Derry Villas Ofsted Rating: Good   Pupils: 58   Distance:0.19					
3	Mount Street Primary School Ofsted Rating: Good   Pupils: 258   Distance:0.22					
4	Arts University Plymouth Ofsted Rating: Good   Pupils:0   Distance:0.34					
5	<b>Plymouth College</b> Ofsted Rating: Not Rated   Pupils: 513   Distance:0.36					
6	Holy Cross Catholic Primary School Ofsted Rating: Good   Pupils: 306   Distance:0.49					
Ø	<b>Hyde Park Infants' School</b> Ofsted Rating: Not Rated   Pupils: 243   Distance:0.5					
3	<b>Hyde Park Junior School</b> Ofsted Rating: Good   Pupils: 355   Distance:0.52					



### Area **Schools**



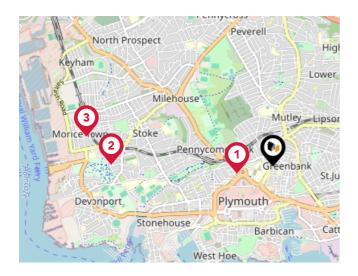
Devonport The Cornica	ennycomequick	Lipson
onport. Park	Greenbank 12 0	Mount Gould
evonport	Plymouth A374	3238
Stonehouse	16 B3240 Barbican Plymouth	Gdynia Way Cattedown

		Nursery	Primary	Secondary	College	Private
9	<b>Pilgrim Primary Academy</b> Ofsted Rating: Outstanding   Pupils: 390   Distance:0.53					
10	ACE Schools Plymouth Ofsted Rating: Good   Pupils: 233   Distance:0.56			$\checkmark$		
1	Salisbury Road Primary School Ofsted Rating: Good   Pupils: 381   Distance:0.58					
12	The Cathedral School of St Mary Ofsted Rating: Requires improvement   Pupils: 109   Distance:0.72					
13	Lipson Vale Primary School Ofsted Rating: Good   Pupils: 405   Distance:0.77					
14	<b>St Peter's CofE Primary School</b> Ofsted Rating: Good   Pupils: 154   Distance:0.83					
(15)	Stuart Road Primary Academy Ofsted Rating: Good   Pupils: 189   Distance:0.92					
16	<b>St Andrew's Cof E VA Primary School</b> Ofsted Rating: Good   Pupils: 208   Distance:0.94					



### Area Transport (National)





#### National Rail Stations

Pin	Name	Distance
1	Plymouth Rail Station	0.35 miles
2	Devonport Rail Station	1.53 miles
3	Dockyard (Plymouth) Rail Station	1.79 miles



#### Trunk Roads/Motorways

Pin	Name	Distance
	M5 J31	34.36 miles
2	M5 J30	37.51 miles
3	M5 J29	38.28 miles
4	M5 J28	46.95 miles



#### Airports/Helipads

Pin	Name	Distance
1	Plymouth City Airport	3.26 miles
2	Exeter International Airport	39.94 miles
3	Newquay St Mawgan Airport	38.61 miles
4	Penzance Airport	63.52 miles



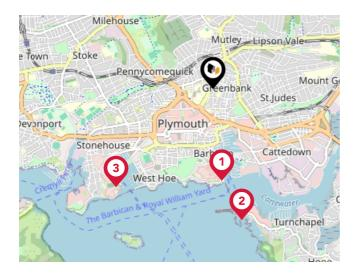
### Area Transport (Local)





#### Bus Stops/Stations

Pin	Name	Distance
1	Evelyn Place	0.04 miles
2	North Road East Car Park	0.04 miles
3	Plymouth Girls High 1	0.06 miles
4	Skardon Place	0.09 miles
5	Plymouth Girls High 2	0.08 miles



#### Ferry Terminals

Pin	Name	Distance
	Plymouth (Barbican) Landing Stage	0.88 miles
2	Plymouth Mount Batten Ferry Landing	1.27 miles
3	Plymouth Ferry Terminal	1.3 miles



### Agent **Disclaimer**



#### Important - Please Read

These particulars do not constitute any part of an offer or contract. All statements in these details are made without liability on the part of Lang Town & Country or the seller.

They should not be relied upon as a statement or representation of fact and, although believed to be correct, are not guaranteed and form no part of an offer or contract. Any intending buyers must satisfy themselves as to their correctness.

Please note that all appliances and heating systems are not tested by Lang Town & Country and therefore no warranties can be given as to their good working order.



### Lang Town & Country **Data Quality**

We are committed to comprehensive property data being made available upfront to make the home buying and selling process quicker, easier and cheaper. This is why we have partnered with Sprift, the UK's leading supplier of propertyspecific data.



## Contains public sector information licensed under the Open Government License v3.0

The information contained within this report is for general information purposes only and to act as a guide to the best way to market your property for the asking price.

Sprift Technologies Ltd aggregate this data from a wide variety of sources and while we endeavour to keep the information up to date and correct, we make no representations or warranties of any kind, express or implied, about the completeness, accuracy, reliability, of the information or related graphics contained within this report for any purpose.

Any reliance you place on such information is therefore strictly at your own risk. In no event will we be liable for any loss or damage including without limitation, indirect or consequential loss or damage, or any loss or damage whatsoever arising from loss of data or profits arising out of, or in connection with, the use of this report.



#### Lang Town & Country

6 The Broadway Plymstock Plymouth PL9 7AU 01752 456000 Natalie@langtownandcountry.com www.langtownandcountry.com











Agency







Office for National Statistics





Valuation Office Agency

