




See More Online

## KFB: Key Facts For Buyers

A Guide to This Property & the Local Area Monday 22<sup>nd</sup> July 2024



### PRIORY ROAD, PLYMOUTH, PL3

#### **Lang Town & Country**

6 The Broadway Plymstock Plymouth PL9 7AU 01752 456000

Natalie@langtownandcountry.com www.langtownandcountry.com



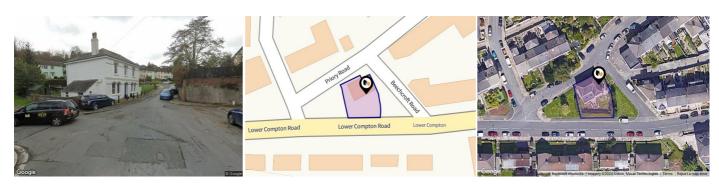






### Property **Overview**





#### **Property**

Detached Type:

**Bedrooms:** 3

Plot Area: 0.09 acres Before 1900 Year Built: **Council Tax:** Band D **Annual Estimate:** £2,215 **Title Number:** DN611852

Freehold Tenure:

#### **Local Area**

**Local Authority:** City of plymouth

**Conservation Area:** 

Flood Risk:

• Rivers & Seas

Surface Water

No

No Risk

High

**Estimated Broadband Speeds** 

(Standard - Superfast - Ultrafast)

80

1000

mb/s

mb/s

mb/s







#### Mobile Coverage:

(based on calls indoors)













Satellite/Fibre TV Availability:





















## Planning History

## This Address

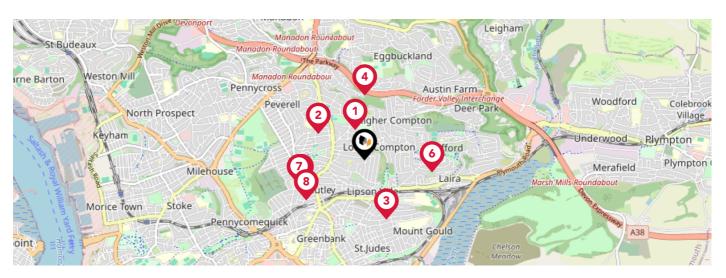


Planning records for: Priory Road, Plymouth, PL3

Reference - 20/01675/HHR				
Decision: Decided				
Date:	Date: 30th October 2020			
Description:				
Pre-application for a self-contained annexe				

# Area **Schools**

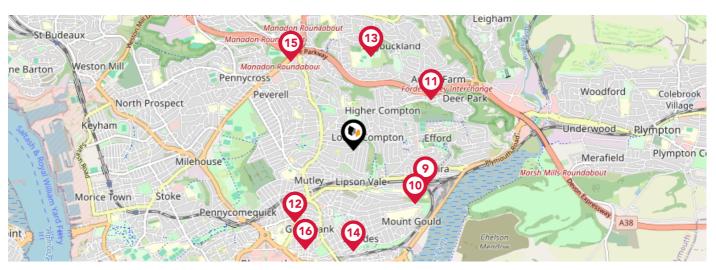




		Nursery	Primary	Secondary	College	Private
<b>①</b>	Compton CofE Primary School Ofsted Rating: Good   Pupils: 441   Distance:0.3					
2	King's School Ofsted Rating: Not Rated   Pupils: 259   Distance:0.51		lacksquare			
3	Lipson Vale Primary School Ofsted Rating: Good   Pupils: 396   Distance:0.6		igstar			
4	Eggbuckland Community College Ofsted Rating: Requires Improvement   Pupils: 988   Distance:0.61			$\checkmark$		
5	Hyde Park Infants' School Ofsted Rating: Inadequate   Pupils: 265   Distance:0.64		$\checkmark$			
<b>6</b>	High View School Ofsted Rating: Outstanding   Pupils: 348   Distance:0.65		$\checkmark$			
7	Hyde Park Junior School Ofsted Rating: Requires Improvement   Pupils: 357   Distance:0.66		$\checkmark$			
8	Plymouth College Ofsted Rating: Not Rated   Pupils: 640   Distance:0.67					

# Area **Schools**



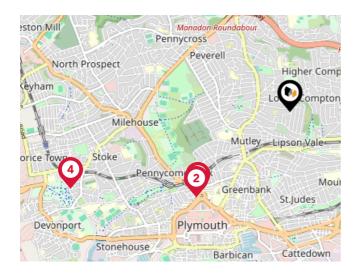


		Nursery	Primary	Secondary	College	Private
9	Laira Green Primary School  Ofsted Rating: Requires Improvement   Pupils: 271   Distance: 0.76		$\checkmark$			
10	Lipson Co-operative Academy Ofsted Rating: Good   Pupils: 1008   Distance: 0.77			$\checkmark$		
<b>11</b>	Austin Farm Academy Ofsted Rating: Inadequate   Pupils: 172   Distance:0.87		$\checkmark$			
12	Plymouth High School for Girls Ofsted Rating: Good   Pupils:0   Distance:0.88			$\checkmark$		
13	Eggbuckland Vale Primary School Ofsted Rating: Good   Pupils: 413   Distance:0.9		✓			
14	Salisbury Road Primary School Ofsted Rating: Requires Improvement   Pupils: 486   Distance: 0.95					
<b>(15)</b>	Manadon Vale Primary School Ofsted Rating: Good   Pupils: 419   Distance: 1.03		$\checkmark$			
16	Mount Street Primary School Ofsted Rating: Requires Improvement   Pupils: 220   Distance: 1.04					

### Area

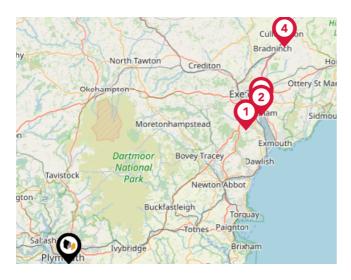
## **Transport (National)**





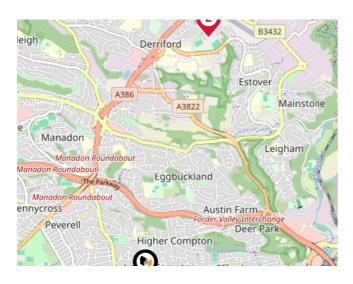
#### National Rail Stations

Pin	Name	Distance
1	Plymouth Rail Station	1.16 miles
2	Plymouth Rail Station	1.2 miles
3	Devonport Rail Station	2.2 miles
4	Devonport Rail Station	2.2 miles



#### Trunk Roads/Motorways

Pin	Name	Distance
1	M5 J31	33.48 miles
2	M5 J30	36.62 miles
3	M5 J29	37.39 miles
4	M5 J28	46.04 miles



#### Airports/Helipads

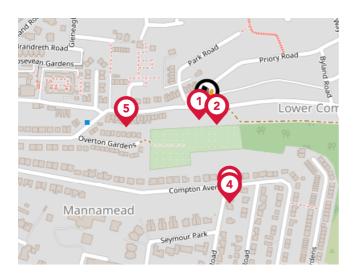
Pin	Name	Distance
1	Plymouth City Airport	2.39 miles
2	Plymouth City Airport	2.39 miles
3	Exeter International Airport	39.05 miles
4	Exeter International Airport	39.05 miles



### Area

## **Transport (Local)**





#### Bus Stops/Stations

Pin	Name	Distance
1	Beechcroft Road	0.01 miles
2	Beechcroft Road	0.02 miles
3	Culme Avenue	0.11 miles
4	Culme Avenue	0.11 miles
5	Fosbrooke Court	0.1 miles



#### Ferry Terminals

Pin	Name	Distance
1	Plymouth (Barbican) Landing Stage	1.68 miles
2	Plymouth (Barbican) Landing Stage	1.68 miles
3	Plymouth (Barbican) Landing Stage	1.68 miles



## Agent **Disclaimer**



#### Important - Please Read

These particulars do not constitute any part of an offer or contract. All statements in these details are made without liability on the part of Lang Town & Country or the seller.

They should not be relied upon as a statement or representation of fact and, although believed to be correct, are not guaranteed and form no part of an offer or contract. Any intending buyers must satisfy themselves as to their correctness.

Please note that all appliances and heating systems are not tested by Lang Town & Country and therefore no warranties can be given as to their good working order.



# Lang Town & Country **Data Quality**

We are committed to comprehensive property data being made available upfront to make the home buying and selling process quicker, easier and cheaper. This is why we have partnered with Sprift, the UK's leading supplier of property-specific data.



## Contains public sector information licensed under the Open Government License v3.0

The information contained within this report is for general information purposes only and to act as a guide to the best way to market your property for the asking price.

Sprift Technologies Ltd aggregate this data from a wide variety of sources and while we endeavour to keep the information up to date and correct, we make no representations or warranties of any kind, express or implied, about the completeness, accuracy, reliability, of the information or related graphics contained within this report for any purpose.

Any reliance you place on such information is therefore strictly at your own risk. In no event will we be liable for any loss or damage including without limitation, indirect or consequential loss or damage, or any loss or damage whatsoever arising from loss of data or profits arising out of, or in connection with, the use of this report.



#### Lang Town & Country

6 The Broadway Plymstock Plymouth PL9 7AU

01752 456000

Natalie@langtownandcountry.com www.langtownandcountry.com





















