




See More Online

KFB: Key Facts For Buyers

A Guide to This Property & the Local Area Wednesday 24th July 2024



25, EGGBUCKLAND ROAD, PLYMOUTH, PL3 5HF

Lang Town & Country

6 The Broadway Plymstock Plymouth PL9 7AU 01752 456000 Abi@langtownandcountry.com www.langtownandcountry.com





Property **Overview**





Property

Туре:	Semi-Detached	Las
Bedrooms:	4	Las
Floor Area:	1,593 ft ² / 148 m ²	Las
Plot Area:	0.07 acres	Ter
Year Built :	1900-1929	
Council Tax :	Band E	
Annual Estimate:	£2,707	
Title Number:	DN456899	
UPRN:	100040435789	

ast Sold Date: ast Sold Price: ast Sold £/ft²: enure:

25/05/2007 £325,000 £215 Freehold

Local Area

Local Authority: Conservation Area: Flood Risk: • Rivers & Seas • Surface Water City of plymouth No No Risk

Very Low

6 mb/s





Mobile Coverage:

(based on calls indoors)



Satellite/Fibre TV Availability:

Estimated Broadband Speeds

(Standard - Superfast - Ultrafast)

70

mb/s



Property EPC - Certificate



	25 Eggbuckland Road, PL3 5HF	En	ergy rating
	Valid until 05.03.2034		
Score	Energy rating	Current	Potential
92+	Α		
81-91	B		84 B
69-80	С		
55-68	D	65 D	
39-54	E		
21-38	F		
1-20	G		



Property EPC - Additional Data



Additional EPC Data

Property Type:	House
Build Form:	Semi-Detached
Transaction Type:	Marketed sale
Energy Tariff:	Single
Main Fuel:	Mains gas (not community)
Main Gas:	Yes
Flat Top Storey:	No
Top Storey:	0
Glazing Type:	Double glazing installed during or after 2002
Previous Extension:	0
Open Fireplace:	0
Ventilation:	Natural
Walls:	Solid brick, as built, no insulation (assumed)
Walls Energy:	Very Poor
Roof:	Pitched, 200 mm loft insulation
Roof Energy:	Good
Main Heating:	Boiler and radiators, mains gas
Main Heating Controls:	Programmer, TRVs and bypass
Hot Water System:	From main system
Hot Water Energy Efficiency:	Good
Lighting:	Low energy lighting in all fixed outlets
Floors:	Suspended, no insulation (assumed)
Total Floor Area:	148 m ²



Area **Schools**



St-Budeaux Manadon-R	All Aay Eggbuckland
Barne Barton Weston Mill Pennycros	5 Austin Farm
	erell 2 1 compton Voley Interchange Woodford Cole
Keyham	Underwood Plymptor
Milehouse	Bymor - Wieraileu
Morice Town Stoke Torpoint	utley Lipson 2

		Nursery	Primary	Secondary	College	Private
•	Compton CofE Primary School Ofsted Rating: Good Pupils: 441 Distance:0.21					
2	King's School Ofsted Rating: Not Rated Pupils: 259 Distance:0.28					
3	Hyde Park Infants' School Ofsted Rating: Inadequate Pupils: 265 Distance:0.52					
4	Hyde Park Junior School Ofsted Rating: Requires Improvement Pupils: 357 Distance:0.53					
5	Eggbuckland Community College Ofsted Rating: Requires Improvement Pupils: 988 Distance:0.54					
6	Plymouth College Ofsted Rating: Not Rated Pupils: 640 Distance:0.6			\checkmark		
Ø	Lipson Vale Primary School Ofsted Rating: Good Pupils: 396 Distance:0.78					
8	Manadon Vale Primary School Ofsted Rating: Good Pupils: 419 Distance:0.83					



Area **Schools**



Kings Tamerton Honicknow St-Budeaux	Manadon Manadon Rounda Manadon Roundabout ^{The} Parkway	13 10 ouckland Roundabout	Leigham	9	
	Pennycross Peverell	The Parkway Fords	Farm winterchonge Deer Park	Woodford	Colebrook Village
Revitalit 1		Lower Compton	rd	Underwood Pl	ympton
Milehous		Lipson Vale	a Bymouther Marsh	Merafield Mills Roundabout	Plympton Ce
Morice Town Stoke	nycomequick 2 Greenbar	Mount Gould	Chelson	the Contractory A38	T

		Nursery	Primary	Secondary	College	Private
9	Plymouth High School for Girls Ofsted Rating: Good Pupils:0 Distance:0.86					
10	Eggbuckland Vale Primary School Ofsted Rating: Good Pupils: 413 Distance:0.86					
	High View School Ofsted Rating: Outstanding Pupils: 348 Distance:0.87					
12	Courtlands School Ofsted Rating: Good Pupils: 97 Distance:0.96					
13	Widey Court Primary School Ofsted Rating: Good Pupils: 595 Distance:0.96					
14	Lipson Co-operative Academy Ofsted Rating: Good Pupils: 1008 Distance:0.99					
15	Laira Green Primary School Ofsted Rating: Requires Improvement Pupils: 271 Distance:1					
16	Austin Farm Academy Ofsted Rating: Inadequate Pupils: 172 Distance:1.01					



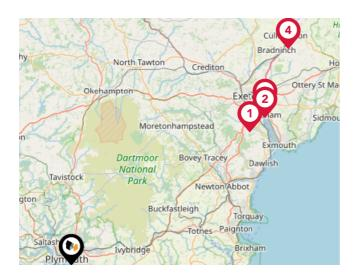
Area Transport (National)





National Rail Stations

Pin	Name	Distance
1	Plymouth Rail Station	1.1 miles
2	Plymouth Rail Station	1.14 miles
3	Devonport Rail Station	2.05 miles
4	Devonport Rail Station	2.05 miles



B3432 hitleigh Derriford Estover A386 Mainstone A3822 wle Manadon Leigham Manadon Roundabout Manadon Roundabout Be Parkway Manadon Roundabout Eggbuckland The Parkway Forder Vol Pennycross Austin Farm Deer Park Peverell **Higher Compton** 6

Trunk Roads/Motorways

Pin	Name	Distance
	M5 J31	33.58 miles
2	M5 J30	36.72 miles
3	M5 J29	37.48 miles
4	M5 J28	46.11 miles

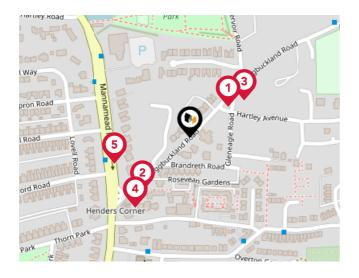
Airports/Helipads

Pin	Name	Distance
	Plymouth City Airport	2.35 miles
2	Plymouth City Airport	2.35 miles
3	Newquay St Mawgan Airport	38.85 miles
4	Newquay St Mawgan Airport	38.85 miles



Area Transport (Local)





Bus Stops/Stations

Pin	Name	Distance
	Pearn Convalescent Home	0.06 miles
2	Henders Corner Shops	0.09 miles
3	Pearn Home	0.08 miles
4	Rosevean Court	0.11 miles
5	Henders Corner	0.09 miles



Ferry Terminals

Pin	Name	Distance
	Plymouth (Barbican) Landing Stage	1.74 miles
2	Plymouth (Barbican) Landing Stage	1.74 miles
3	Plymouth (Barbican) Landing Stage	1.74 miles

Lang Town & Country **Data Quality**

We are committed to comprehensive property data being made available upfront to make the home buying and selling process quicker, easier and cheaper. This is why we have partnered with Sprift, the UK's leading supplier of propertyspecific data.



Contains public sector information licensed under the Open Government License v3.0

The information contained within this report is for general information purposes only and to act as a guide to the best way to market your property for the asking price.

Sprift Technologies Ltd aggregate this data from a wide variety of sources and while we endeavour to keep the information up to date and correct, we make no representations or warranties of any kind, express or implied, about the completeness, accuracy, reliability, of the information or related graphics contained within this report for any purpose.

Any reliance you place on such information is therefore strictly at your own risk. In no event will we be liable for any loss or damage including without limitation, indirect or consequential loss or damage, or any loss or damage whatsoever arising from loss of data or profits arising out of, or in connection with, the use of this report.

