




See More Online

KFB: Key Facts For Buyers

A Guide to This Property & the Local Area

Wednesday 21st August 2024



2, BEVERLEY ROAD, PLYMOUTH, PL3 6DA

6 Mannamead Road Plymouth Devon PL4 7AA 01752 256000 property@langtownandcountry.com www.langtownandcountry.com









Property

Overview







Property

Detached Type:

Bedrooms:

Floor Area: $936 \text{ ft}^2 / 87 \text{ m}^2$

Plot Area: 0.02 acres Year Built: Before 1900

Council Tax: Band C **Annual Estimate:** £1,969 **Title Number:** DN727669 **UPRN:**

100040413923

Last Sold Date: 07/10/2022 **Last Sold Price:** £212,000 £226 Last Sold £/ft²: Tenure: Freehold

Local Area

Local Authority:

Conservation Area:

Flood Risk:

Rivers & Seas

Surface Water

City of plymouth

No

No Risk

Very Low

Estimated Broadband Speeds

(Standard - Superfast - Ultrafast)

72

1000

mb/s

mb/s

mb/s





Satellite/Fibre TV Availability:



Mobile Coverage:

(based on calls indoors)













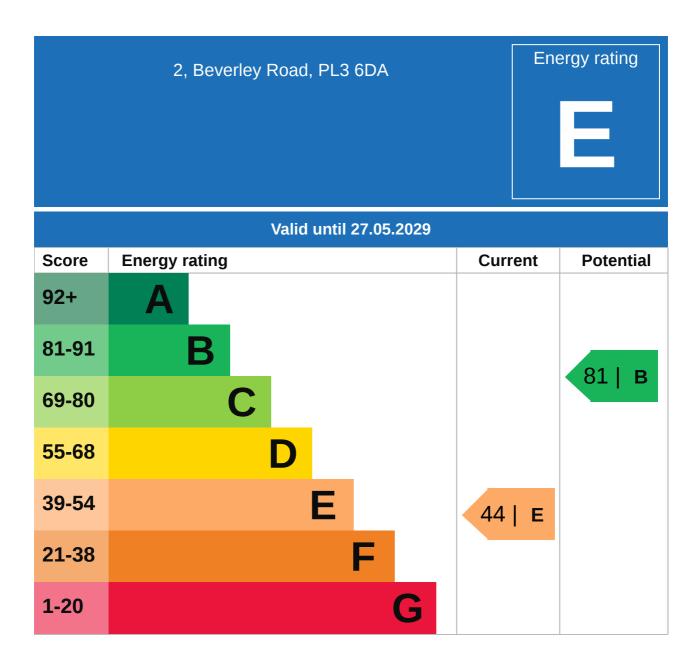












Property

EPC - Additional Data

Additional EPC Data

Property Type: House

Build Form: Detached

Transaction Type: Rental (private)

Energy Tariff: Single

Main Fuel: Mains gas (not community)

Main Gas: Yes

Flat Top Storey: No

Top Storey: 0

Not defined **Glazing Type:**

Previous Extension:

Open Fireplace: 0

Ventilation: Natural

Walls: Granite or whinstone, as built, no insulation (assumed)

Very Poor Walls Energy:

Roof: Pitched, 100 mm loft insulation

Roof Energy: Average

Main Heating: Boiler and radiators, mains gas

Main Heating Controls:

Programmer, room thermostat and TRVs

Hot Water System: From main system

Hot Water Energy

Efficiency:

Good

Lighting: Low energy lighting in 27% of fixed outlets

Floors: Suspended, no insulation (assumed)

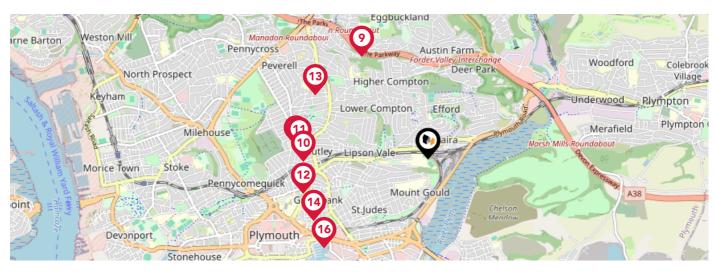
Total Floor Area: 87 m^2

Schools



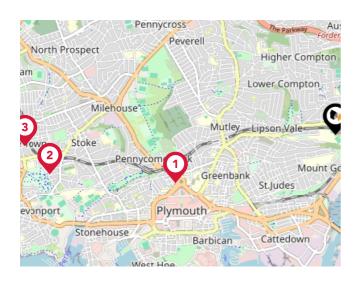
		Nursery	Primary	Secondary	College	Private
1	Laira Green Primary School Ofsted Rating: Good Pupils: 230 Distance: 0.05		\checkmark			
2	Lipson Co-operative Academy Ofsted Rating: Good Pupils: 1102 Distance: 0.16			V		
3	High View School Ofsted Rating: Outstanding Pupils: 356 Distance:0.26		▽			
4	Lipson Vale Primary School Ofsted Rating: Good Pupils: 405 Distance:0.47		\checkmark			
5	Austin Farm Academy Ofsted Rating: Good Pupils: 125 Distance: 0.84		\checkmark			
6	Salisbury Road Primary School Ofsted Rating: Good Pupils: 381 Distance:0.87		✓			
7	Prince Rock Primary School Ofsted Rating: Outstanding Pupils: 408 Distance:0.9		✓			
8	Compton CofE Primary School Ofsted Rating: Good Pupils: 431 Distance:0.96		\checkmark			

Schools



		Nursery	Primary	Secondary	College	Private
9	Eggbuckland Community College Ofsted Rating: Requires improvement Pupils: 1040 Distance:1.15					
10	Plymouth College Ofsted Rating: Not Rated Pupils: 513 Distance:1.18			\checkmark		
11	Hyde Park Infants' School Ofsted Rating: Not Rated Pupils: 243 Distance:1.22		lacksquare			
12	Plymouth High School for Girls Ofsted Rating: Good Pupils: 816 Distance: 1.23			\checkmark		
13	King's School Ofsted Rating: Not Rated Pupils: 298 Distance:1.23		✓			
14	Mount Street Primary School Ofsted Rating: Good Pupils: 258 Distance:1.23		▽			
15)	Hyde Park Junior School Ofsted Rating: Good Pupils: 355 Distance:1.26		✓			
16)	Holy Cross Catholic Primary School Ofsted Rating: Good Pupils: 306 Distance:1.3		\checkmark			

Transport (National)



National Rail Stations

Pin	Name	Distance	
1	Plymouth Rail Station		
2	Devonport Rail Station	2.73 miles	
3	Dockyard (Plymouth) Rail Station	2.95 miles	



Trunk Roads/Motorways

Pin	Name Distance	
1	M5 J31	33.2 miles
2	M5 J30	36.35 miles
3	M5 J29	37.13 miles
4	M5 J28	45.85 miles



Airports/Helipads

	Pin	Name	Distance	
•	1	Plymouth City Airport	2.67 miles	
	2	Exeter International Airport	38.77 miles	
	3	Newquay St Mawgan Airport	39.73 miles	
	4	Penzance Airport	64.76 miles	

Transport (Local)







Bus Stops/Stations

Pin	Name	Distance	
•	Riga Terrace	0.04 miles	
2	2 Brandon Road		
3	Laira Shops	0.1 miles	
4	Derwent Avenue	0.17 miles	
5	Wycliffe Road	0.17 miles	

Ferry Terminals

Pin	Name	Distance	
1	Plymouth (Barbican) Landing Stage	1.67 miles	
2	Plymouth Mount Batten Ferry Landing	1.87 miles	
3	Plymouth Ferry Terminal	2.47 miles	

Data Quality

We are committed to comprehensive property data being made available upfront to make the home buying and selling process quicker, easier and cheaper. This is why we have partnered with Sprift, the UK's leading supplier of property-specific data.



Contains public sector information licensed under the Open Government License v3.0

The information contained within this report is for general information purposes only and to act as a guide to the best way to market your property for the asking price.

Sprift Technologies Ltd aggregate this data from a wide variety of sources and while we endeavour to keep the information up to date and correct, we make no representations or warranties of any kind, express or implied, about the completeness, accuracy, reliability, of the information or related graphics contained within this report for any purpose.

Any reliance you place on such information is therefore strictly at your own risk. In no event will we be liable for any loss or damage including without limitation, indirect or consequential loss or damage, or any loss or damage whatsoever arising from loss of data or profits arising out of, or in connection with, the use of this report.

6 Mannamead Road Plymouth Devon PL4 7AA

01752 256000

property@langtownandcountry.com www.langtownandcountry.com





















