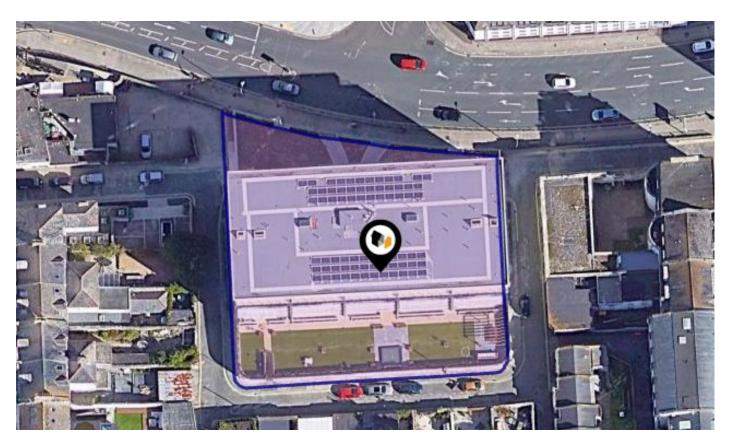




See More Online

KFB: Key Facts For Buyers

A Guide to This Property & the Local Area **Tuesday 23rd July 2024**



175, NOTTE STREET, PLYMOUTH, PL1

Lang Town & Country

6 The Broadway Plymstock Plymouth PL9 7AU 01752 456000

Natalie@langtownandcountry.com www.langtownandcountry.com









Property **Overview**





Property

Type: Flat / Maisonette

Bedrooms: 2

Plot Area: 0.49 acres **Council Tax:** Band C **Annual Estimate:** £1,969 **Title Number:** DN684291

Freehold Tenure:

Local Area

Local Authority: City of plymouth **Conservation Area:** No

Flood Risk:

Rivers & Seas No Risk

 Surface Water Medium **Estimated Broadband Speeds**

(Standard - Superfast - Ultrafast)

16 80

1000 mb/s mb/s mb/s

Mobile Coverage:

(based on calls indoors)













Satellite/Fibre TV Availability:



















Area **Schools**

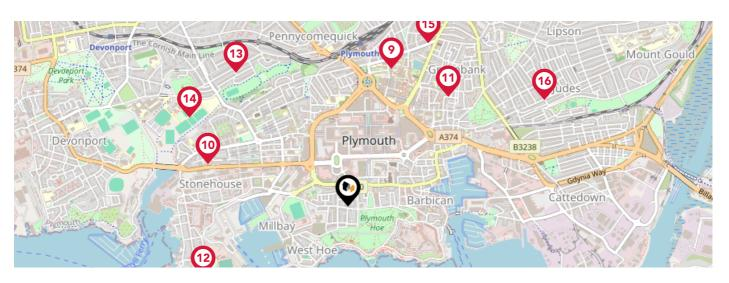




		Nursery	Primary	Secondary	College	Private
1	St Andrew's Cof E VA Primary School Ofsted Rating: Outstanding Pupils: 202 Distance:0.19		✓			
2	Millbay Academy Ofsted Rating: Inadequate Pupils: 1020 Distance:0.38		✓	\checkmark		
3	ACE Schools Plymouth Ofsted Rating: Good Pupils: 220 Distance: 0.41			V		
4	St Peter's CofE Primary School Ofsted Rating: Requires improvement Pupils: 183 Distance:0.43		\checkmark			
5	Pilgrim Primary Academy Ofsted Rating: Outstanding Pupils: 368 Distance:0.44		✓			
6	The Cathedral School of St Mary Ofsted Rating: Good Pupils: 105 Distance:0.46		\checkmark			
7	Plymouth College of Art Ofsted Rating: Good Pupils:0 Distance:0.5			\checkmark		
8	Holy Cross Catholic Primary School Ofsted Rating: Outstanding Pupils: 283 Distance:0.63		▽			

Area **Schools**



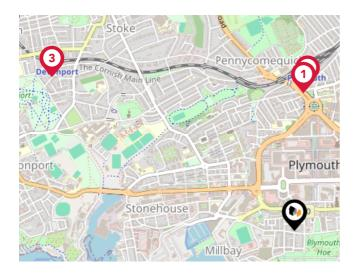


		Nursery	Primary	Secondary	College	Private
9	Fletewood School at Derry Villas Ofsted Rating: Good Pupils: 50 Distance: 0.68					
10	High Street Primary Academy Ofsted Rating: Inadequate Pupils: 141 Distance: 0.69		\checkmark			
11)	Mount Street Primary School Ofsted Rating: Requires Improvement Pupils: 220 Distance:0.7		\checkmark			
12	St George's CofE Primary Academy Ofsted Rating: Good Pupils: 93 Distance:0.76		✓			
13	Stuart Road Primary School Ofsted Rating: Good Pupils: 199 Distance: 0.82		✓			
14)	Devonport High School for Boys Ofsted Rating: Outstanding Pupils: 1229 Distance:0.86			✓		
15	Plymouth High School for Girls Ofsted Rating: Good Pupils:0 Distance:0.86			\checkmark		
16)	Salisbury Road Primary School Ofsted Rating: Requires Improvement Pupils: 486 Distance:1.06		\checkmark			

Area

Transport (National)





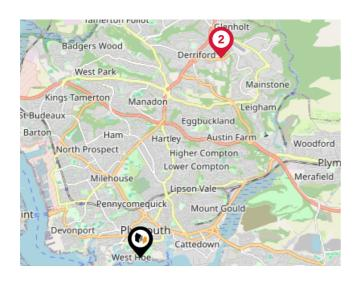
National Rail Stations

Pin	Name	Distance
1	Plymouth Rail Station	0.65 miles
2	Plymouth Rail Station	0.68 miles
3	Devonport Rail Station	1.36 miles



Trunk Roads/Motorways

Pin	Name	Distance
1	M5 J31	35.11 miles
2	M5 J30	38.25 miles
3	M5 J29	39.04 miles
4	M5 J28	47.73 miles



Airports/Helipads

Pin	Name	Distance
1	Plymouth City Airport	4.07 miles
2	Plymouth City Airport	4.07 miles
3	Newquay St Mawgan Airport	38.33 miles
4	Newquay St Mawgan Airport	38.33 miles



Area

Transport (Local)





Bus Stops/Stations

Pin	Name	Distance
1	The Walrus	0.03 miles
2	Athenaeum Place	0.03 miles
3	Ywca	0.04 miles
4	Hoe Court	0.09 miles
5	Leigham Street	0.11 miles



Ferry Terminals

Pin	Name	Distance
1	Plymouth (Barbican) Landing Stage	0.49 miles
2	Plymouth (Barbican) Landing Stage	0.49 miles
3	Plymouth (Barbican) Landing Stage	0.5 miles



Agent **Disclaimer**



Important - Please Read

These particulars do not constitute any part of an offer or contract. All statements in these details are made without liability on the part of Lang Town & Country or the seller.

They should not be relied upon as a statement or representation of fact and, although believed to be correct, are not guaranteed and form no part of an offer or contract. Any intending buyers must satisfy themselves as to their correctness.

Please note that all appliances and heating systems are not tested by Lang Town & Country and therefore no warranties can be given as to their good working order.



Lang Town & Country **Data Quality**

We are committed to comprehensive property data being made available upfront to make the home buying and selling process quicker, easier and cheaper. This is why we have partnered with Sprift, the UK's leading supplier of property-specific data.



Contains public sector information licensed under the Open Government License v3.0

The information contained within this report is for general information purposes only and to act as a guide to the best way to market your property for the asking price.

Sprift Technologies Ltd aggregate this data from a wide variety of sources and while we endeavour to keep the information up to date and correct, we make no representations or warranties of any kind, express or implied, about the completeness, accuracy, reliability, of the information or related graphics contained within this report for any purpose.

Any reliance you place on such information is therefore strictly at your own risk. In no event will we be liable for any loss or damage including without limitation, indirect or consequential loss or damage, or any loss or damage whatsoever arising from loss of data or profits arising out of, or in connection with, the use of this report.



Lang Town & Country

6 The Broadway Plymstock Plymouth PL9 7AU

01752 456000

Natalie@langtownandcountry.com www.langtownandcountry.com





















