




See More Online

KFB: Key Facts For Buyers

A Guide to This Property & the Local Area

Wednesday 24th July 2024



34, POWISLAND DRIVE, DERRIFORD, PLYMOUTH, PL6 6AB

Lang Town & Country

6 The Broadway Plymstock Plymouth PL9 7AU 01752 456000

Abi@langtownandcountry.com www.langtownandcountry.com









Property **Overview**









Property

Detached Type:

Bedrooms:

Floor Area: $2,734 \text{ ft}^2 / 254 \text{ m}^2$

Plot Area: 0.21 acres Year Built: 1950-1966 **Council Tax:** Band E **Annual Estimate:** £2,707 **Title Number:** DN662703 **UPRN:** 100040477109 Last Sold Date: 07/08/2015 **Last Sold Price:** £300,000 £244 Last Sold £/ft²: Tenure: Freehold

Local Area

Local Authority: City of plymouth **Conservation Area:**

Flood Risk:

• Rivers & Seas

Surface Water

No

No Risk Very Low **Estimated Broadband Speeds**

(Standard - Superfast - Ultrafast)

6 mb/s

mb/s

1000

mb/s







Mobile Coverage:

(based on calls indoors)













Satellite/Fibre TV Availability:













Planning History

This Address



Planning records for: 34, Powisland Drive, Derriford, Plymouth, PL6 6AB

Reference - 21/00264/FUL

Decision: Decided

Date: 12th February 2021

Description:

Front and rear extensions, raising of roof height to create new first floor level with rear dormers, rear terrace/balcony area, demolition of existing garage and creation of new single garage, window changes, extension of existing driveway and minor garden and patio alterations.

Reference - 22/01287/AMD

Decision: Awaiting decision

Date: 26th July 2022

Description:

Non-material Amendment: Rear extension - Omission of face brickwork from dpc to parapet level and replaced with white painted render, First floor external wall and main central dormer - Omission of white painted render and replaced with metal/zinc cladding of application 21/00264/FUL



34 Powisland Drive, Derriford, PL6 6AB	Energy rating
	C

Valid until 14.04.2034				
Score	Energy rating	Current	Potential	
92+	A			
81-91	В		001.0	
69-80	C	76 C	80 C	
55-68	D			
39-54	E			
21-38	F			
1-20	G			

Property

EPC - Additional Data



Additional EPC Data

Property Type: House

Build Form: Detached

Marketed sale **Transaction Type:**

Energy Tariff: Single

Main Fuel: Mains gas (not community)

Main Gas: Yes

Flat Top Storey: No

Top Storey: 0

Glazing Type: Double glazing installed during or after 2002

Previous Extension: 2

Open Fireplace: 0

Ventilation: Natural

Walls: Cavity wall, with internal insulation

Walls Energy: Good

Roof: Pitched, insulated at rafters

Roof Energy: Good

Main Heating: Boiler and radiators, mains gas

Main Heating

Programmer, room thermostat and TRVs **Controls:**

Hot Water System: From main system

Hot Water Energy

Efficiency:

Good

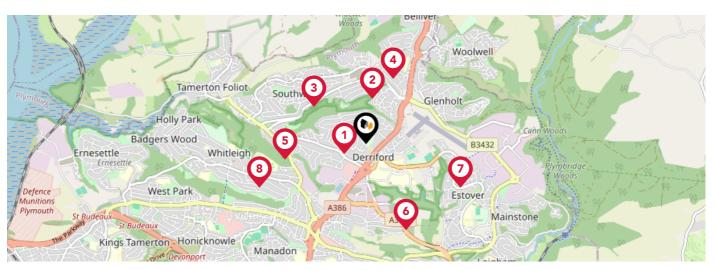
Low energy lighting in all fixed outlets Lighting:

Floors: Solid, insulated

Total Floor Area: 254 m^2

Area **Schools**

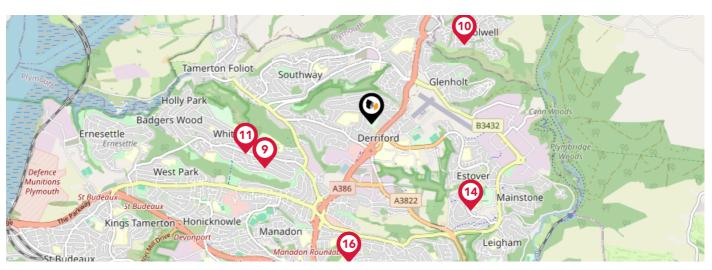




		Nursery	Primary	Secondary	College	Private
1	Notre Dame RC School			\checkmark		
	Ofsted Rating: Good Pupils: 728 Distance:0.23					
(2)	Oakwood Primary Academy		abla			
<u> </u>	Ofsted Rating: Good Pupils: 320 Distance:0.43					
<u>a</u>	Beechwood Primary Academy					
•	Ofsted Rating: Good Pupils: 410 Distance:0.6					
	Widewell Primary Academy					
4)	Ofsted Rating: Good Pupils: 230 Distance:0.67		✓			
6	Woodlands School					
•	Ofsted Rating: Good Pupils: 85 Distance:0.78					
	St Matthew's Church of England Primary and Nursery Academ	v –				
•	Ofsted Rating: Good Pupils: 430 Distance:0.9					
	Thornbury Primary School					
Ψ	Ofsted Rating: Good Pupils: 285 Distance:0.99					
	Whitleigh Community Primary School					
8	Ofsted Rating: Good Pupils: 411 Distance:1.09					

Area **Schools**



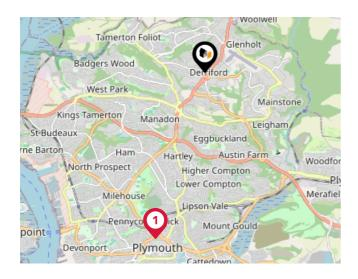


		Nursery	Primary	Secondary	College	Private
9	Sir John Hunt Community Sports College Ofsted Rating: Requires Improvement Pupils: 771 Distance:1.09			$\overline{\mathbf{v}}$		
10	Bickleigh Down Church of England Primary School Ofsted Rating: Good Pupils: 413 Distance:1.15		▽			
11	Woodfield Primary School Ofsted Rating: Good Pupils: 253 Distance:1.22		\checkmark			
12	Plym Bridge Nursery and Day Care Ofsted Rating: Good Pupils: 55 Distance:1.25	\checkmark				
(13)	Tor Bridge High Ofsted Rating: Good Pupils: 1251 Distance:1.25			▽		
14	Cann Bridge School Ofsted Rating: Good Pupils: 91 Distance:1.25			✓		
15)	Courtlands School Ofsted Rating: Good Pupils: 97 Distance:1.33		✓			
16)	Widey Court Primary School Ofsted Rating: Good Pupils: 595 Distance:1.33		\checkmark			

Area

Transport (National)





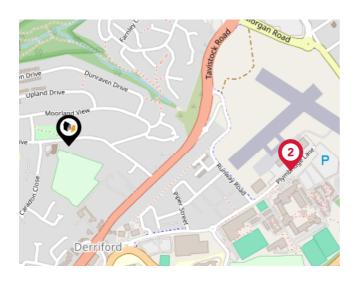
National Rail Stations

Pin	Name	Distance
1	Plymouth Rail Station	3.28 miles
2	Bere Ferrers Rail Station	3.26 miles
3	Bere Ferrers Rail Station	3.26 miles



Trunk Roads/Motorways

Pin	Name	Distance
1	M5 J31	32.04 miles
2	M5 J30	35.16 miles
3	M5 J29	35.88 miles
4	M5 J28	44.33 miles



Airports/Helipads

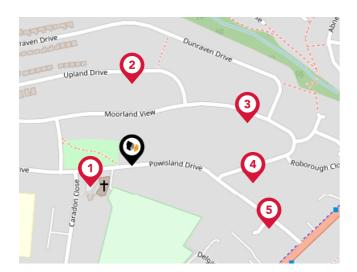
Pin	Name	Distance
1	Plymouth City Airport	0.53 miles
2	Plymouth City Airport	0.53 miles
3	Exeter International Airport	37.59 miles
4	Exeter International Airport	37.59 miles



Area

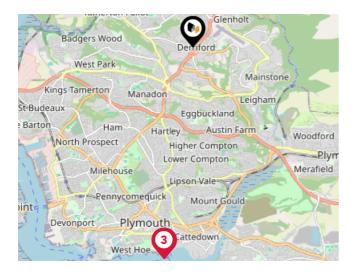
Transport (Local)





Bus Stops/Stations

Pin	Name	Distance
1	Derriford Church	0.06 miles
2	Upland Drive East	0.1 miles
3	Moorland View	0.14 miles
4	Roborough Avenue	0.14 miles
5	Powisland Drive	0.18 miles



Ferry Terminals

Pin	Name	Distance
1	Plymouth (Barbican) Landing Stage	4.02 miles
2	Plymouth (Barbican) Landing Stage	4.02 miles
3	Plymouth (Barbican) Landing Stage	4.02 miles



Lang Town & Country **Data Quality**

We are committed to comprehensive property data being made available upfront to make the home buying and selling process quicker, easier and cheaper. This is why we have partnered with Sprift, the UK's leading supplier of property-specific data.



Contains public sector information licensed under the Open Government License v3.0

The information contained within this report is for general information purposes only and to act as a guide to the best way to market your property for the asking price.

Sprift Technologies Ltd aggregate this data from a wide variety of sources and while we endeavour to keep the information up to date and correct, we make no representations or warranties of any kind, express or implied, about the completeness, accuracy, reliability, of the information or related graphics contained within this report for any purpose.

Any reliance you place on such information is therefore strictly at your own risk. In no event will we be liable for any loss or damage including without limitation, indirect or consequential loss or damage, or any loss or damage whatsoever arising from loss of data or profits arising out of, or in connection with, the use of this report.



Lang Town & Country

6 The Broadway Plymstock Plymouth PL9 7AU

01752 456000

Abi@langtownandcountry.com www.langtownandcountry.com





















