



See More Online

KFB: Key Facts For Buyers

A Guide to This Property & the Local Area **Tuesday 23rd July 2024**



ELLIOT TERRACE, PLYMOUTH, PL1

Lang Town & Country

6 The Broadway Plymstock Plymouth PL9 7AU 01752 456000

Natalie@langtownandcountry.com www.langtownandcountry.com









Property **Overview**





Property

Type: Flat / Maisonette

Bedrooms: 2

Floor Area: 957 ft² / 89 m²

Plot Area: 0.06 acres Before 1900 Year Built:

Council Tax: Band A **Annual Estimate:** £1,477 **Title Number:** DN410940

Leasehold Tenure: Start Date: 30/12/1998

01/01/2122 125 years from 1 January 1997 **Lease Term:**

Term Remaining: 97 years

Local Area

Local Authority: Plymouth **Conservation Area:**

Flood Risk:

Rivers & Seas

Surface Water

No

No Risk Very Low

Estimated Broadband Speeds

(Standard - Superfast - Ultrafast)

14

End Date:

55

mb/s

mb/s



mb/s



Satellite/Fibre TV Availability:



Mobile Coverage:

(based on calls indoors)





























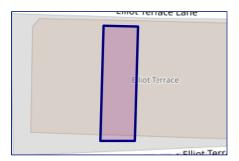




Property **Multiple Title Plans**

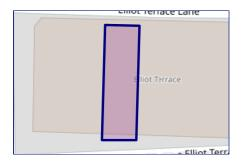


Freehold Title Plan



DN79114

Leasehold Title Plan



DN410940

Start Date: 30/12/1998 End Date: 01/01/2122

Lease Term: 125 years from 1 January 1997

Term Remaining: 97 years



| PLYMOUTH, PL1 | Energy rating |
|---------------|---------------|
| | |
| | |

| Valid until 26.04.2031 | | | | |
|------------------------|---------------|---------|-----------|--|
| Score | Energy rating | Current | Potential | |
| 92+ | A | | | |
| 81-91 | В | | | |
| 69-80 | C | | 77 C | |
| 55-68 | D | F0.1 - | | |
| 39-54 | E | 53 E | | |
| 21-38 | F | | | |
| 1-20 | G | | | |

Property

EPC - Additional Data



Additional EPC Data

Property Type: Flat

Build Form: Mid-Terrace

Transaction Type: Non marketed sale

Energy Tariff: Dual

Main Fuel: Electricity (not community)

Main Gas: No

Floor Level: -1

Flat Top Storey: No

Top Storey: 0

Glazing Type: Not defined

Previous Extension: 0

Open Fireplace: 0

Ventilation: Natural

Walls: Granite or whinstone, as built, no insulation (assumed)

Walls Energy: Poor

Roof: (another dwelling above)

Main Heating: Electric storage heaters

Main Heating

Controls:

Manual charge control

Hot Water System: Electric immersion, off-peak

Hot Water Energy

Efficiency:

Very Poor

Lighting: Low energy lighting in 75% of fixed outlets

Floors: Solid, no insulation (assumed)

Total Floor Area: 89 m²

Area **Schools**

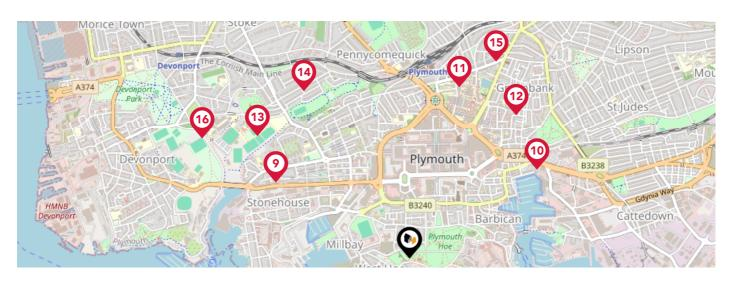




| | | Nursery | Primary | Secondary | College | Private |
|---|--|---------|-------------------------|--------------|---------|---------|
| 1 | St Andrew's Cof E VA Primary School Ofsted Rating: Outstanding Pupils: 202 Distance:0.19 | | $\overline{\checkmark}$ | | | |
| 2 | Millbay Academy Ofsted Rating: Inadequate Pupils: 1020 Distance:0.4 | | lacksquare | V | | |
| 3 | St Peter's CofE Primary School Ofsted Rating: Requires improvement Pupils: 183 Distance:0.51 | | \checkmark | | | |
| 4 | ACE Schools Plymouth Ofsted Rating: Good Pupils: 220 Distance:0.52 | | | lacksquare | | |
| 5 | The Cathedral School of St Mary Ofsted Rating: Good Pupils: 105 Distance:0.59 | | \checkmark | | | |
| 6 | Pilgrim Primary Academy Ofsted Rating: Outstanding Pupils: 368 Distance:0.59 | | | | | |
| 7 | Plymouth College of Art Ofsted Rating: Good Pupils:0 Distance:0.64 | | | \checkmark | | |
| 8 | St George's CofE Primary Academy Ofsted Rating: Good Pupils: 93 Distance:0.68 | | \checkmark | | | |

Area **Schools**



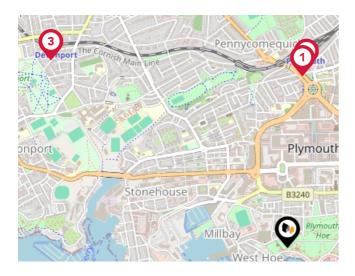


| | | Nursery | Primary | Secondary | College | Private |
|-----|--|---------|---|--------------|---------|---------|
| 9 | High Street Primary Academy Ofsted Rating: Inadequate Pupils: 141 Distance:0.73 | | ✓ | | | |
| 10 | Holy Cross Catholic Primary School Ofsted Rating: Outstanding Pupils: 283 Distance:0.74 | | \checkmark | | | |
| 11) | Fletewood School at Derry Villas Ofsted Rating: Good Pupils: 50 Distance:0.84 | | ✓ | | | |
| 12 | Mount Street Primary School Ofsted Rating: Requires Improvement Pupils: 220 Distance: 0.84 | | \checkmark | | | |
| 13 | Devonport High School for Boys Ofsted Rating: Outstanding Pupils: 1229 Distance: 0.92 | | | ▽ | | |
| 14) | Stuart Road Primary School Ofsted Rating: Good Pupils: 199 Distance:0.94 | | igstyle igytyle igstyle igytyle igytyle igytyle igytyle igstyle igytyle igytyle igytyle igytyle igytyle igytyle igstyle igytyle | | | |
| 15 | Plymouth High School for Girls Ofsted Rating: Good Pupils:0 Distance:1.02 | | | \checkmark | | |
| 16 | City College Plymouth Ofsted Rating: Good Pupils:0 Distance:1.13 | | | \checkmark | | |

Area

Transport (National)





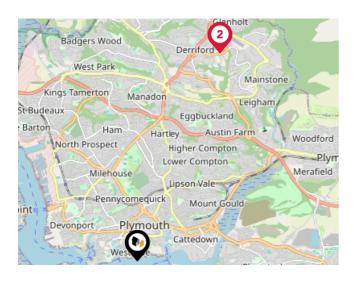
National Rail Stations

| Pin | Name | Distance |
|-----|------------------------|------------|
| 1 | Plymouth Rail Station | 0.81 miles |
| 2 | Plymouth Rail Station | 0.85 miles |
| 3 | Devonport Rail Station | 1.43 miles |



Trunk Roads/Motorways

| Pin | Name | Distance |
|-----|--------|-------------|
| 1 | M5 J31 | 35.23 miles |
| 2 | M5 J30 | 38.38 miles |
| 3 | M5 J29 | 39.16 miles |
| 4 | M5 J28 | 47.87 miles |



Airports/Helipads

| Pin | Name | Distance |
|-----|------------------------------|-------------|
| 1 | Plymouth City Airport | 4.23 miles |
| 2 | Plymouth City Airport | 4.23 miles |
| 3 | Newquay St Mawgan Airport | 38.33 miles |
| 4 | Newquay St Mawgan Airport | 38.33 miles |



Area

Transport (Local)





Bus Stops/Stations

| Pin | Name | Distance |
|-----|----------------|------------|
| 1 | The Belvedere | 0.1 miles |
| 2 | Leigham Street | 0.11 miles |
| 3 | Hoe Court | 0.1 miles |
| 4 | West Hoe Park | 0.16 miles |
| 5 | Ywca | 0.17 miles |



Ferry Terminals

| Pin | Name | Distance |
|-----|--------------------------------------|-----------|
| 1 | Plymouth (Barbican) Landing Stage | 0.5 miles |
| 2 | Plymouth (Barbican) Landing Stage | 0.5 miles |
| 3 | Plymouth (Barbican) Landing Stage | 0.5 miles |



Agent **Disclaimer**



Important - Please Read

These particulars do not constitute any part of an offer or contract. All statements in these details are made without liability on the part of Lang Town & Country or the seller.

They should not be relied upon as a statement or representation of fact and, although believed to be correct, are not guaranteed and form no part of an offer or contract. Any intending buyers must satisfy themselves as to their correctness.

Please note that all appliances and heating systems are not tested by Lang Town & Country and therefore no warranties can be given as to their good working order.



Lang Town & Country **Data Quality**

We are committed to comprehensive property data being made available upfront to make the home buying and selling process quicker, easier and cheaper. This is why we have partnered with Sprift, the UK's leading supplier of property-specific data.



Contains public sector information licensed under the Open Government License v3.0

The information contained within this report is for general information purposes only and to act as a guide to the best way to market your property for the asking price.

Sprift Technologies Ltd aggregate this data from a wide variety of sources and while we endeavour to keep the information up to date and correct, we make no representations or warranties of any kind, express or implied, about the completeness, accuracy, reliability, of the information or related graphics contained within this report for any purpose.

Any reliance you place on such information is therefore strictly at your own risk. In no event will we be liable for any loss or damage including without limitation, indirect or consequential loss or damage, or any loss or damage whatsoever arising from loss of data or profits arising out of, or in connection with, the use of this report.



Lang Town & Country

6 The Broadway Plymstock Plymouth PL9 7AU

01752 456000

Natalie@langtownandcountry.com www.langtownandcountry.com





















