




KFT: Key Facts for Tenants

An Insight Into This Property & the Local Market Monday 10th June 2024



THE GOLDSWORTHY CENTRE, 2, CATHERINE STREET, SWINDON, SN1

McFarlane Sales & Lettings Ltd

28-30 Wood Street Swindon SN1 4AB 01793 611841 tom@mcfarlaneproperty.com www.mcfarlaneproperty.com





Property **Overview**





Property

Туре:	Flat / Maisonette	Tenure:	Freehold	
Bedrooms:	1			
Floor Area:	376 ft ² / 35 m ²			
Plot Area:	0.08 acres			
Year Built :	1983-1990			
Council Tax :	Band A			
Annual Estimate:	£1,465			
Title Number:	WT87653			
UPRN:	200001912832			

Local Area

Mobile Coverage:

(based on calls indoors)

Swindon	Est
No	(Sta
No Risk	1'
High	mb
	No No Risk

Estimated Broadband Speeds (Standard - Superfast - Ultrafast)








BT





Satellite/Fibre TV Availability:



) skv





Property EPC - Certificate



	2, Catherine Street, SN1	Ene	ergy rating
	Valid until 05.02.2029		
Score	Energy rating	Current	Potential
92+	Α		
81-91	B		
69-80	С	78 C	80 C
55-68	D		
39-54	E		
21-38	F		
1-20	G		



Property EPC - Additional Data



Additional EPC Data

Property Type:	Flat
Build Form:	Mid-Terrace
Transaction Type:	Marketed sale
Energy Tariff:	Dual
Main Fuel:	Electricity (not community)
Main Gas:	No
Floor Level:	2nd
Flat Top Storey:	No
Top Storey:	0
Glazing Type:	Double glazing, unknown install date
Previous Extension:	0
Open Fireplace:	0
Ventilation:	Natural
Walls:	Cavity wall, as built, insulated (assumed)
Walls Energy:	Good
Roof:	Pitched, 150 mm loft insulation
Roof Energy:	Good
Main Heating:	Electric storage heaters
Main Heating Controls:	Manual charge control
Hot Water System:	Electric immersion, off-peak
Hot Water Energy Efficiency:	Average
Lighting:	Low energy lighting in all fixed outlets
Floors:	(another dwelling below)
Total Floor Area:	35 m ²



Area **Schools**



iard rk	Peatmoor Hillmead iddleleaze Shaw Westmead Grange Park Freshbrook Grange Vark	8 Walco alcot West		Coving Nythe	A420 White Hart ham Dorcan	Loimead Farm Airstei
		Nursery	Primary S	econdary	College	Private
	UTC Swindon Ofsted Rating: Requires Improvement Pupils: 146 Distance:0.27					
2	Holy Rood Catholic Primary School Ofsted Rating: Good Pupils: 419 Distance:0.54					
3	Robert Le Kyng Primary School Ofsted Rating: Good Pupils: 417 Distance:0.55					
4	EOTAS Swindon Ofsted Rating: Good Pupils: 88 Distance:0.66					
5	King William Street Church of England Primary School Ofsted Rating: Good Pupils: 208 Distance:0.69					

6

Drove Primary School \checkmark Ofsted Rating: Outstanding | Pupils: 743 | Distance:0.71 Ferndale Primary School & Nursery 7 \checkmark Ofsted Rating: Good | Pupils: 508 | Distance:0.73 3 Holy Cross Catholic Primary School \checkmark Ofsted Rating: Requires Improvement | Pupils: 324 | Distance:0.84



Area **Schools**



Aillicent	Gors O Greenbridge Coleview White Hart Loime Farm Air
Middleleaze Shaw	Covingham
Westmead	15 Nythe
Lydiard Pork	Walco: East
Westlea	Wal 14 est Park North
Grange Park Kingshil	
	Noshill Road Dikus 13 Park South
borough 16 Great Western West	Lawn Presing Online Liden Commonhead

		Nursery	Primary	Secondary	College	Private
?	St Mary's Catholic Primary School Ofsted Rating: Good Pupils: 397 Distance:0.89					
10	Gorse Hill Primary School Ofsted Rating: Requires Improvement Pupils: 483 Distance:0.92					
1	Even Swindon Primary School Ofsted Rating: Good Pupils: 706 Distance:0.93					
12	The Commonweal School Ofsted Rating: Good Pupils: 1386 Distance:0.93					
13	Lethbridge Primary School Ofsted Rating: Good Pupils: 484 Distance:0.95					
	Lainesmead Primary School and Nursery Ofsted Rating: Good Pupils: 454 Distance:0.95					
(15)	St Joseph's Catholic College Ofsted Rating: Good Pupils: 1306 Distance:1.04					
16	Lawn Manor Academy Ofsted Rating: Requires Improvement Pupils: 805 Distance:1.18					



Area Transport (National)





National Rail Stations

Pin	Name	Distance
	Swindon Rail Station	0.27 miles
2	Swindon Rail Station	0.27 miles
3	Swindon Rail Station	0.31 miles





Trunk Roads/Motorways

Pin	Name	Distance
1	M4 J16	3.04 miles
2	M4 J15	3.62 miles
3	M4 J14	15.12 miles
4	M4 J17	14.7 miles
5	M5 J11A	26.32 miles

Airports/Helipads

Pin	Name	Distance
1	Gloucestershire Airport	27.84 miles
2	Gloucestershire Airport	28.37 miles
3	London Oxford Airport	27.7 miles
4	London Oxford Airport	27.73 miles



Area Transport (Local)





Bus Stops/Stations

Pin	Name	Distance
	Catherine Street	0.03 miles
2	Faringdon Road	0.02 miles
3	Faringdon Road	0.04 miles
4	Faringdon Road	0.07 miles
5	Farnsby Street	0.11 miles



McFarlane Sales & Lettings Ltd **Data Quality**

We are committed to comprehensive property data being made available upfront to make the home buying and selling process quicker, easier and cheaper. This is why we have partnered with Sprift, the UK's leading supplier of propertyspecific data.



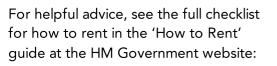
Contains public sector information licensed under the Open Government License v3.0

The information contained within this report is for general information purposes only and to act as a guide to the best way to market your property for the asking price.

Sprift Technologies Ltd aggregate this data from a wide variety of sources and while we endeavour to keep the information up to date and correct, we make no representations or warranties of any kind, express or implied, about the completeness, accuracy, reliability, of the information or related graphics contained within this report for any purpose.

Any reliance you place on such information is therefore strictly at your own risk. In no event will we be liable for any loss or damage including without limitation, indirect or consequential loss or damage, or any loss or damage whatsoever arising from loss of data or profits arising out of, or in connection with, the use of this report.

😻 UK Government





mefarlane

McFarlane Sales & Lettings Ltd

28-30 Wood Street Swindon SN1 4AB 01793 611841 tom@mcfarlaneproperty.com www.mcfarlaneproperty.com











Historic England







Valuation Office Agency



