




KFB: Key Facts For Buyers

A Guide to This Property & the Local Area

Sunday 01st December 2024



27, CHURCH ROAD, SKELLINGTHORPE, LINCOLN, LN6 5UW

Mundys

29 – 30 Silver Street Lincoln LN2 1AS 01522 510 044 amy.lee@mundys.net www.mundys.net









Property **Overview**









Property

Type: Detached

Bedrooms:

Floor Area: 1,474 ft² / 137 m²

Plot Area: 0.15 acres Year Built: 1950-1966 **Council Tax:** Band D **Annual Estimate:** £2,187 **Title Number:** LL390771

UPRN: 100030840316 **Last Sold Date:** 08/07/2022 **Last Sold Price:** £420,000 Last Sold £/ft²: £284 Tenure: Freehold

Local Area

Local Authority: North kesteven **Conservation Area:** No

Flood Risk:

No Risk Rivers & Seas Very Low

Surface Water

Estimated Broadband Speeds

(Standard - Superfast - Ultrafast)

80

mb/s mb/s mb/s

Mobile Coverage:

(based on calls indoors)













Satellite/Fibre TV Availability:













Property **EPC - Certificate**



	27, Church Road, Skellingthorpe, LN6 5UW	En	ergy rating
	Valid until 14.05.2025		
Score	Energy rating	Current	Potential
92+	A		
81-91	В		81 B
69-80	C		OTID
55-68	D	64 D	
39-54	E		
21-38	F		
1-20	G		

Property **EPC - Additional Data**



Additional EPC Data

Property Type: House

Build Form: Detached

Marketed sale **Transaction Type:**

Energy Tariff: Single

Main Fuel: Mains gas (not community)

Main Gas: Yes

Flat Top Storey: No

Top Storey:

Glazing Type: Double glazing installed before 2002

Previous Extension: 1

Open Fireplace:

Ventilation: Natural

Walls: Cavity wall, filled cavity

Walls Energy: Good

Roof: Pitched, 250 mm loft insulation

Roof Energy: Good

Main Heating: Boiler and radiators, mains gas

Main Heating

Programmer, room thermostat and TRVs **Controls:**

Hot Water System: From main system

Hot Water Energy

Efficiency:

Average

Lighting: Low energy lighting in 61% of fixed outlets

Floors: Solid, no insulation (assumed)

Total Floor Area: 137 m^2

Area **Schools**

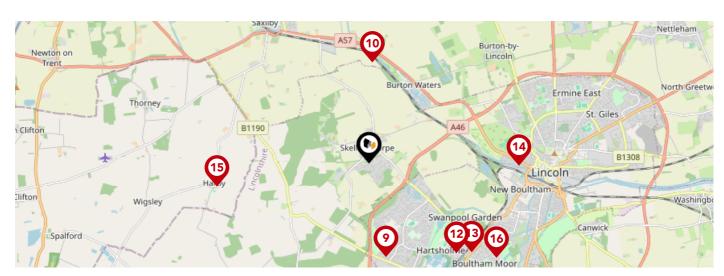




		Nursery	Primary	Secondary	College	Private
1	St Lawrence Church of England Primary School Ofsted Rating: Good Pupils: 209 Distance: 0.24		✓			
2	Skellingthorpe the Holt Primary School Ofsted Rating: Good Pupils: 186 Distance: 0.32		\checkmark			
3	Woodlands Infant and Nursery School Ofsted Rating: Good Pupils: 106 Distance:1.15		\checkmark			
4	Lincoln Birchwood Junior School Ofsted Rating: Good Pupils: 255 Distance:1.41		\checkmark			
5	The Lancaster School Ofsted Rating: Good Pupils: 115 Distance:1.48		▽			
6	St Hugh's Catholic Primary, A Voluntary Academy Ofsted Rating: Outstanding Pupils: 274 Distance:1.58		✓			
7	The Kingsdown Nursery School, Lincoln Ofsted Rating: Good Pupils: 80 Distance: 1.69	lacksquare				
8	Leslie Manser Primary School Ofsted Rating: Good Pupils: 240 Distance:1.69		\checkmark			

Area **Schools**





		Nursery	Primary	Secondary	College	Private
9	Fortuna School Ofsted Rating: Outstanding Pupils: 80 Distance:1.69		\checkmark			
10	Burton Hathow Preparatory School Ofsted Rating: Not Rated Pupils: 106 Distance:1.78		\checkmark			
(1)	Hartsholme Academy Ofsted Rating: Requires improvement Pupils: 377 Distance: 2.22		$\overline{\checkmark}$			
12	The Pilgrim School Ofsted Rating: Good Pupils: 4 Distance:2.22			\checkmark		
13	The Priory City of Lincoln Academy Ofsted Rating: Requires improvement Pupils: 980 Distance: 2.41			\checkmark		
14	The St Faith's Church of England Infant and Nursery School, Lincoln Ofsted Rating: Good Pupils: 278 Distance: 2.65		\checkmark			
15	Queen Eleanor Primary School Ofsted Rating: Good Pupils: 68 Distance: 2.74		\checkmark			
16	St Peter and St Paul, Catholic Voluntary Academy Ofsted Rating: Requires improvement Pupils: 602 Distance: 2.82			igstar		

Area

Transport (National)





National Rail Stations

Pin	Pin Name	
1	Hykeham Rail Station	2.91 miles
2	Saxilby Rail Station	2.9 miles
3	Lincoln Central Rail Station	3.31 miles



Trunk Roads/Motorways

Pin	Name Distance	
1	M180 J4	21.49 miles
2	M180 J3	22.6 miles
3	M180 J2	24.52 miles
4	M180 J5	25.6 miles
5	A1(M) J34	21.46 miles



Airports/Helipads

Pin	Pin Name	
•	Humberside Airport	26.48 miles
2	Finningley	23.46 miles
3	East Mids Airport	40.96 miles
4	Leeds Bradford Airport	61.25 miles



Area

Transport (Local)





Bus Stops/Stations

Pin	Name	Distance	
1	Almond Grove		
2	Coop Store	0.03 miles	
3	Post Office	0.08 miles	
4	Almond Grove	0.08 miles	
5	Lower Church Road	0.14 miles	

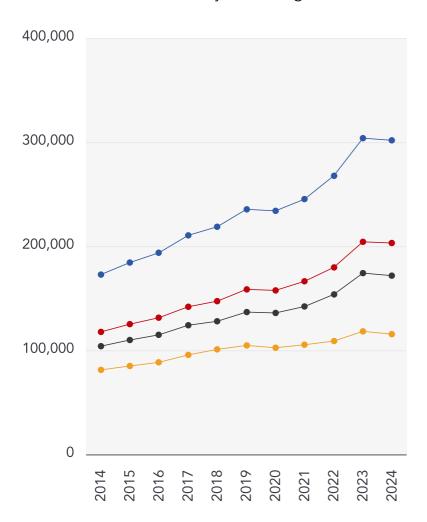


Market

House Price Statistics



10 Year History of Average House Prices by Property Type in LN6





Mundys About Us





Mundys

We offer an exceptional choice of properties within Lincoln and a 15 mile radius and have longer opening hours for convenient viewings.

We have an excellent sales team who are here to help. They are all Lincoln people and can offer you local knowledge and expert advice, whatever your requirements.

We are open 7 days a week. We also offer weekday evening viewings until 7.30 pm.

We have three offices within Lincolnshire, Lincoln City Centre on Silver Street and Museum Court, and on Queen Street, Market Rasen.

Financial Services

We are pleased to offer the services of our Specialist Mortgage Advisors at Mundys Financial Services. Mundys Financial Services have extensive experience in the mortgage industry and provide independent whole of market advice from our offices based in Lincoln and Market Rasen.



Mundys **Testimonials**



Testimonial 1



Mundys have been wonderful. We will recommend them to anyone thinking of moving - MR AND MRS GHEST

Testimonial 2



A huge thank you to you Emily and all of the Lettings Team for all your hard work in re-letting my apartment. Please pass on my regards and thanks to all.

Again another superb performance from Mundys MR FAHEY

Testimonial 3



Very satisfied with survey and would use again. I was impressed with how the Surveyor also telephoned me to run through his report with me.

MRS HARDWICKE



/Mundysuk



/mundysuk



/mundysuk

Mundys **Data Quality**

We are committed to comprehensive property data being made available upfront to make the home buying and selling process quicker, easier and cheaper. This is why we have partnered with Sprift, the UK's leading supplier of property-specific data.



Contains public sector information licensed under the Open Government License v3.0

The information contained within this report is for general information purposes only and to act as a guide to the best way to market your property for the asking price.

Sprift Technologies Ltd aggregate this data from a wide variety of sources and while we endeavour to keep the information up to date and correct, we make no representations or warranties of any kind, express or implied, about the completeness, accuracy, reliability, of the information or related graphics contained within this report for any purpose.

Any reliance you place on such information is therefore strictly at your own risk. In no event will we be liable for any loss or damage including without limitation, indirect or consequential loss or damage, or any loss or damage whatsoever arising from loss of data or profits arising out of, or in connection with, the use of this report.



Mundys

29 – 30 Silver Street Lincoln LN2 1AS 01522 510 044 amy.lee@mundys.net www.mundys.net





















