



See More Online

KFB: Key Facts For Buyers

A Guide to This Property & the Local Area

Saturday 31st August 2024



62, PEEL STREET, LINCOLN, LN5 8AB

Mundys

29 – 30 Silver Street Lincoln LN2 1AS 01522 510 044 amy.lee@mundys.net www.mundys.net









Property **Overview**







Property

Type: Terraced

Bedrooms:

Floor Area: $484 \text{ ft}^2 / 45 \text{ m}^2$

Plot Area: 0.03 acres **Council Tax:** Band A **Annual Estimate:** £1,461 Title Number: LL65586 **UPRN:** 235027028

Freehold Tenure:

Local Area

Local Authority: Lincolnshire **Conservation Area:** No

Flood Risk:

• Rivers & Seas Low Surface Water Low **Estimated Broadband Speeds** (Standard - Superfast - Ultrafast)

mb/s

76 mb/s

1000







Mobile Coverage:

(based on calls indoors)











Satellite/Fibre TV Availability:



















Property **EPC - Certificate**



	62 Peel Street, LN5 8AB	Ene	ergy rating
	Valid until 20.02.2034		
Score	Energy rating	Current	Potential
92+	A		001
81-91	В		90 B
69-80	C	73 C	
55-68	D		
39-54	E		
21-38	F		
1-20	G		

Property **EPC - Additional Data**



Additional EPC Data

Property Type: House

Build Form: Semi-Detached

Marketed sale **Transaction Type:**

Energy Tariff: Single

Main Fuel: Mains gas (not community)

Main Gas: Yes

Flat Top Storey: No

Top Storey:

Glazing Type: Double glazing installed during or after 2002

Previous Extension:

Open Fireplace: 0

Ventilation: Natural

Walls: Cavity wall, as built, insulated (assumed)

Walls Energy: Good

Roof: Pitched, 100 mm loft insulation

Roof Energy: Average

Main Heating: Boiler and radiators, mains gas

Main Heating

Room thermostat only **Controls:**

Hot Water System: From main system

Hot Water Energy

Efficiency:

Good

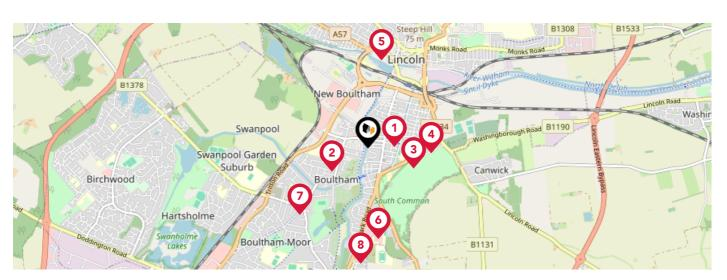
Lighting: Low energy lighting in all fixed outlets

Floors: Solid, limited insulation (assumed)

Total Floor Area: 45 m^2

Area **Schools**





		Nursery	Primary	Secondary	College	Private
1	The Lincoln St Peter at Gowts Church of England Primary School		\checkmark			
	Ofsted Rating: Outstanding Pupils: 258 Distance:0.24					
<u></u>	Sir Francis Hill Community Primary School		$\overline{\checkmark}$			
9	Ofsted Rating: Requires improvement Pupils: 623 Distance:0.38					
<u></u>	Athena School					
•	Ofsted Rating: Good Pupils: 113 Distance:0.44			<u> </u>		
A	The Lincoln Bishop King Church of England Primary School					
4	Ofsted Rating: Good Pupils: 459 Distance:0.56					
(5)	Lincolnshire Secure Unit					
9	Ofsted Rating: Not Rated Pupils:0 Distance:0.79					
6	The Priory Academy LSST					
•	Ofsted Rating: Good Pupils: 1779 Distance:0.81					
a	St Peter and St Paul, Catholic Voluntary Academy					
V	Ofsted Rating: Requires improvement Pupils: 602 Distance:0.85					
	Bracebridge Infant and Nursery School					
Ŷ	Ofsted Rating: Good Pupils: 78 Distance:1.03					

Area **Schools**





		Nursery	Primary	Secondary	College	Private
9	Lincoln College Ofsted Rating: Good Pupils:0 Distance:1.03					
10	The St Faith and St Martin Church of England Junior School, Lincoln Ofsted Rating: Good Pupils: 345 Distance:1.04		V			
11)	Lincoln UTC Ofsted Rating: Good Pupils: 369 Distance: 1.05			\checkmark		
12	The St Faith's Church of England Infant and Nursery School, Lincoln Ofsted Rating: Good Pupils: 278 Distance: 1.06		\checkmark		0	
13	The Priory City of Lincoln Academy Ofsted Rating: Requires improvement Pupils: 980 Distance:1.15			lacksquare		
14	Westgate Academy Ofsted Rating: Good Pupils: 430 Distance:1.17		\checkmark			
15	Lincoln Minster School Ofsted Rating: Not Rated Pupils: 473 Distance:1.21			lacksquare		
~	The Lincoln St Peter-in-Eastgate Church of England (Controlled	l)				

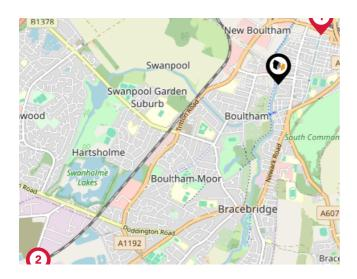
Infants School

Ofsted Rating: Requires improvement | Pupils: 89 | Distance: 1.29

Area

Transport (National)





National Rail Stations

Pin	Name	Distance	
1	Lincoln Central Rail Station	0.58 miles	
2	Hykeham Rail Station	2.74 miles	
3	Saxilby Rail Station	5.8 miles	



Trunk Roads/Motorways

Pin	Name	ame Distance	
1	M180 J4	22.44 miles	
2	M180 J3	24.32 miles	
3	M180 J5	25.88 miles	
4	M180 J2	26.62 miles	
5	A1(M) J34	24.49 miles	



Airports/Helipads

Pin	Name	Distance	
1	Humberside Airport	26.46 miles	
2	Finningley	26.26 miles	
3	East Mids Airport	42.38 miles	
4	Leeds Bradford Airport	64.04 miles	



Area

Transport (Local)





Bus Stops/Stations

Pin	Name	Distance	
1	Dixon Street	0.11 miles	
2	Robey Street	0.2 miles	
3	Robey Street	0.19 miles	
4	Sewell's Walk	0.16 miles	
5	St Peter At Gowt's Church	0.22 miles	

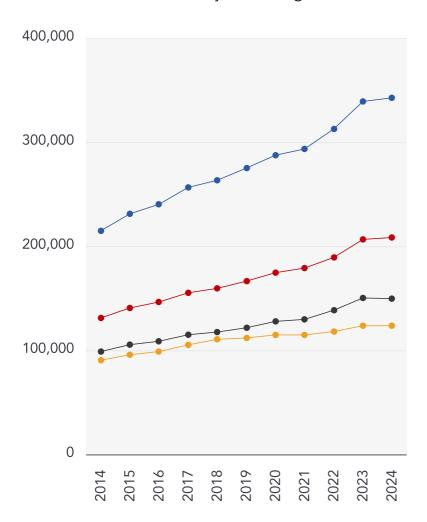


Market

House Price Statistics



10 Year History of Average House Prices by Property Type in LN5





Mundys About Us





Mundys

We offer an exceptional choice of properties within Lincoln and a 15 mile radius and have longer opening hours for convenient viewings.

We have an excellent sales team who are here to help. They are all Lincoln people and can offer you local knowledge and expert advice, whatever your requirements.

We are open 7 days a week. We also offer weekday evening viewings until 7.30 pm.

We have three offices within Lincolnshire, Lincoln City Centre on Silver Street and Museum Court, and on Queen Street, Market Rasen.

Financial Services

We are pleased to offer the services of our Specialist Mortgage Advisors at Mundys Financial Services. Mundys Financial Services have extensive experience in the mortgage industry and provide independent whole of market advice from our offices based in Lincoln and Market Rasen.

Mundys **Testimonials**



Testimonial 1



Mundys have been wonderful. We will recommend them to anyone thinking of moving - MR AND MRS GHEST

Testimonial 2



A huge thank you to you Emily and all of the Lettings Team for all your hard work in re-letting my apartment. Please pass on my regards and thanks to all.

Again another superb performance from Mundys MR FAHEY

Testimonial 3



Very satisfied with survey and would use again. I was impressed with how the Surveyor also telephoned me to run through his report with me.

MRS HARDWICKE



/Mundysuk



/mundysuk



/mundysuk

Mundys **Data Quality**

We are committed to comprehensive property data being made available upfront to make the home buying and selling process quicker, easier and cheaper. This is why we have partnered with Sprift, the UK's leading supplier of property-specific data.



Contains public sector information licensed under the Open Government License v3.0

The information contained within this report is for general information purposes only and to act as a guide to the best way to market your property for the asking price.

Sprift Technologies Ltd aggregate this data from a wide variety of sources and while we endeavour to keep the information up to date and correct, we make no representations or warranties of any kind, express or implied, about the completeness, accuracy, reliability, of the information or related graphics contained within this report for any purpose.

Any reliance you place on such information is therefore strictly at your own risk. In no event will we be liable for any loss or damage including without limitation, indirect or consequential loss or damage, or any loss or damage whatsoever arising from loss of data or profits arising out of, or in connection with, the use of this report.



Mundys

29 – 30 Silver Street Lincoln LN2 1AS 01522 510 044 amy.lee@mundys.net www.mundys.net





















