# Ash Grove

West Drayton • • UB7 8BL Guide Price: £425,000





### Ash Grove West Drayton •• UB7 8BL

A spacious two bedroom mid terrace home, presented in good condition throughout and offering scope to extend subject to planning permission. The accommodation on offer briefly consists of a 14ft living room equally spacious 14ft kitchen and large reception room whilst upstairs are the two well proportioned bedrooms and a family bathroom.

Two double bedrooms Terraced No chain Potential to extend (STPP) Driveway that provides parking for two cars Convenient location Ideal family home / investment 12ft Master bedroom 45ft Garden South facing garden

These particulars are intended as a guide and must not be relied upon as statements of fact. Your attention is drawn to the Important Notice on the last page.











#### Property

A spacious two bedroom mid terrace home, presented in good condition throughout and offering scope to extend subject to planning permission. The accommodation on offer briefly consists of a 14ft living room equally spacious 14ft kitchen and large reception room whilst upstairs are the two well proportioned bedrooms and a family bathroom.

#### Outside

To the front there is a paved driveway providing off street parking for two cars. There is side access to the rear garden where there is a patio area closest to the house with the majority of the garden being laid to lawn. There is also a storage shed.

#### Location

Ash Grove Avenue is a popular residential road in Yiewsley, offering good access to Hillingdon Hospital, Brunel University, West Drayton Train Station, Stockley business park and Heathrow airport. There are a number of bus/road links close by creating a short drive to the M4 and M25 along with Uxbridge town centre with its multitude of shops, restaurants, bars and Piccadilly/Metropolitan line train station.

#### Schools:

Colham Manor Primary School 0.4 miles Rabbsfarm Primary School 0.4 miles St Matthew's CofE Primary School 0.6 miles

## 

F

#### Train:

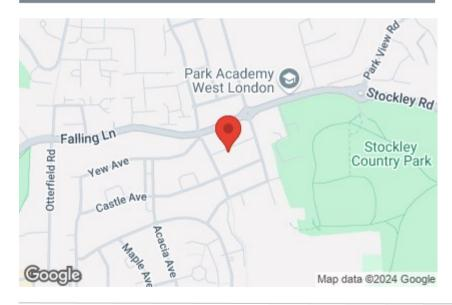
West Drayton Station 0.7 miles Iver Station 2.0 miles Hayes & Harlington Station 2.1 miles

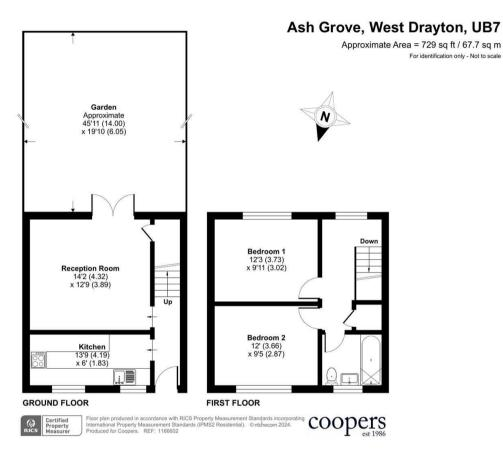


Car: M4, A40, M25, M40

**Council Tax Band:** D

(Distances are straight line measurements from centre of postcode)








#### 01895 459 950

1 Tavistock Road, West Drayton, Middlesex, UB7 7QT westdrayton@coopersresidential.co.uk

CoopersResidential.co.uk



Important Notice: These particulars, whilst believed to be accurate are set out as a general outline only for guidance and do not constitute any part of an offer or contract. Intending purchasers should not rely on them as statements or representation of fact, but must satisfy themselves by inspection or otherwise has the authority to make or give any representation or warranty in respect of the property.