

FOR SALE / TO LET

Prime Employment Development Opportunity



Stevenage Northern Gateway Land to the West of Junction 8 A1 (M) Chantry Lane Stevenage Hertfordshire SG1 2JE

/// what3words host.rapid.hype

STEVENAGE NORTHERN GATEWAY A1(M) J8 / SG1 2JE

Prime Employment Development Opportunity

- ► Total of 83,388 sq.ft of floorspace
- Design and Build Opportunities
- ▶ Strategic A1(M) (J8) Location
- ▶ Positive Pre-App Response supporting flexible B2/B8 Use.
- ► To suit a range of uses including industrial, logistics & pharmaceuticals (subject to planning permission).

STEVENAGE

Stevenage is the major residential and commercial centre in North Hertfordshire and is currently undergoing significant levels of re-development at a level not seen since its inception in the 1950's.



There is a 20 year, £1bn programme of regeneration and development planned for Stevenage including town centre regeneration. Many projects are being undertaken as joint ventures between Stevenage borough council and private developers such as Mace and Reef.

There are also a number of other development schemes being brought forward by private owners and developers to benefit from the changing face of Stevenage and benefit from the gentrification that is being undertaken.

The commercial landscape is also going through many changes. there are many high tech manufacturing and science led occupiers in the town. This has recently been reinforced by the life science boom which Stevenage is now benefiting from. Due to its proximity between London and Cambridge many firms are now relocating to take advantage of the growing tech and science community. Most significant of which is the planned 900 million life science campus at the GSK site on Gunnels Wood Road which is planned to provide 1.6 million sqft of lab and office space.

CGI Image Southern Section of the Site

STRATEGICALLY LOCATED

The site is located close to Junction 8 A1(M) on the outskirts of Stevenage. The A1(M) provides dual carriageway connection to the M25 (Junction 23) and London, together with the A10 and approximately 14 miles east of M1. The site is 35 miles north of Central London.



By Rail

٩

7-minute drive time

By Air

> drive drive.



A1(M) immediate access M25 (J23) 20 miles – 25-minute drive M1 (J10) 14 miles – 20-minute drive

Stevenage Railway Station 3.3 miles-Central London – regular services towards London St Pancreas International and London Kings Cross. 20-minute journey

London Luton Airport 12 miles- 20-minute

Stansted Airport 31 miles- 50-minute drive London Heathrow 42 miles- 50- minute

THE SITE OPPORTUNITY

Stevenage Northern Gateway is a rare opportunity to acquire an interest in 7.56 hectares (18.70 acres) of allocated employment land to the west of A1(M).

The northern and southern parcel are bisected by the A602 and are proposed to be accessed via a new and improved entrance.

The site's location enables convenient access to London, Stevenage, Cambridge and the surrounding counties as well as the national motorway network.

The strategic location and range of potential uses makes Stevenage Northern Gateway a prime development opportunity which will prove attractive to developers and occupiers.



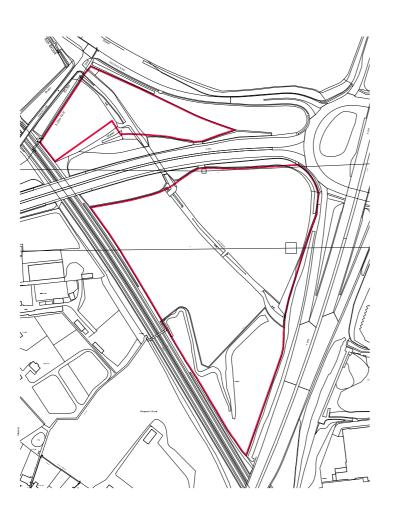
and or offers a design and build opportunity to suit specific end user requirements in units ranging from 2,400 sq.ft - 83,388 sqft

The site is split across two linked parcels of land and the shape and size of the units will reflect their The site could work as a mid tech, intended use.

existing developments such as self-contained facility if required. Gunnels Wood Road, Pin Green Industrial Estate, G-Park and Roebuck Trade Park.

The site is marketed for sale/lease With the growth of the life science cluster in Stevenage Junction 8 could provide a location for allied businesses wanting to locate to the town and looking to benefit from the proximity and growth of this industry in the town.

R&D, production warehouse or an owner-occupied site and does Locally there are also several key have the potential to be a secure UNINO



The site is allocated for employment uses within Stevenage Borough Local Plan (EC1/7).

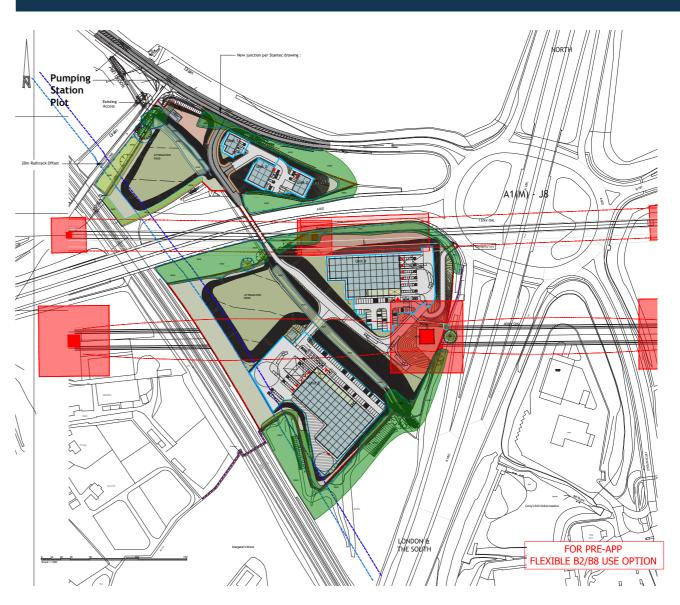
The site has received a positive pre-app response indicating that a flexible B2/B8 use will be acceptable on both the northern and southern parcels. Technical work has been undertaken looking at the sites topography, utilities, flood risk and proximity to the railway and access and this information has been used to inform the design. A report by Stantec summarising the technical information is included in the additional information pack.

MASTERPLAN

A masterplan illustrating the proposed site layout has been prepared and this responds to the development requirements and the constraints of the site.

Whilst the northern parcel of the site falls largely outside of the allocation, it is identified as access land for the southern parcel and has been removed from the green belt.

The proposed masterplan shows how both parcels can accommodate a range of different sized units alongside the main access route to suit differing user's needs. The units can be either combined or occupied separately and the site can offer a flexible and future-proofed design with the opportunity of high-grade specifications.





Existing Tree/Hedge BS 5837:2012 Category B



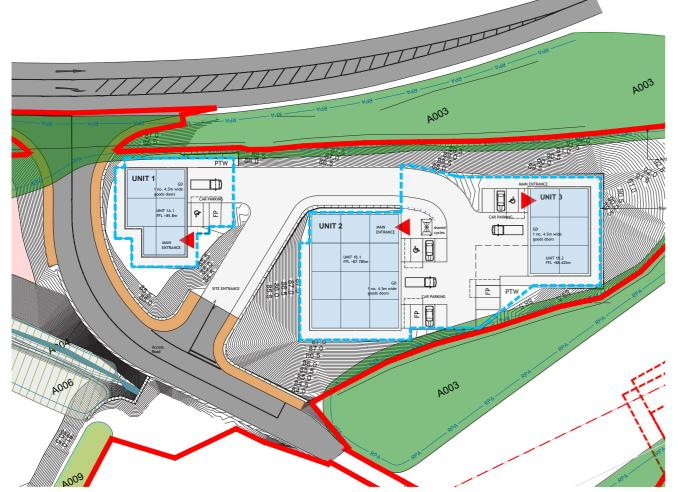


Existing Tree/Hedge BS 5837:2012 Category C

A Units related			54	- ×	30/10/2023	
REV DESCRIPT	RIPTION			DRN	CHD	DATE
PRELIWINA	LIWINARY		TON	TENDER		
CONSTRUCTION AS BUILT						
SCALE	1:1000 @	A1	DATE	JAI	N 202	3
DRAWN	SA		СНК	SA		
DRAWING NO.	19128-P016 REV		REV	A		
TITLE	STEVENAGE NORTHERN GATEWAY J8, A1 STEVENAGE					
DETAILS	PROPOSED MASTERPLAN FLOOD MITIGATION - OPT 1(H) - B2/B8					
	Wo	ode	Нэ	rd		ick

□ ⊟ Woods Hardwick

SCHEDULE OF ACCOMMODATION



PROPOSED FLOOR PLAN

UNIT 1

	GIA (m2)	GIA (sq.ft)
GF	195	2100
Total	195	2100

▶ 3 x Car Parking Spaces (2 x accessible & 1 x EV Charging)

- ► 2 x Cycle Space
- Internal Height = 6m
- Level Access

UNIT 2

	GIA (m2)	GIA (sq.ft)
GF	432	4650
Total	432	4650

- 7 x Car Parking Spaces (2 x accessible & 2 x EV Charging)
 2 x Cycle Space
- Internal Height = 6m
- Level Access
- Service Delivery Van Access

UNIT 3

	GIA (m2)	GIA (sq.ft)
GF	216	2325
Total	216	2325

- ► 4 x Car Parking Spaces (2 x accessible
 - &1 x EV Charging)
- 2 x Cycle Spaces
- Internal Height = 6m
- Level Access
- Service Delivery Van Access

00

UNIT 4

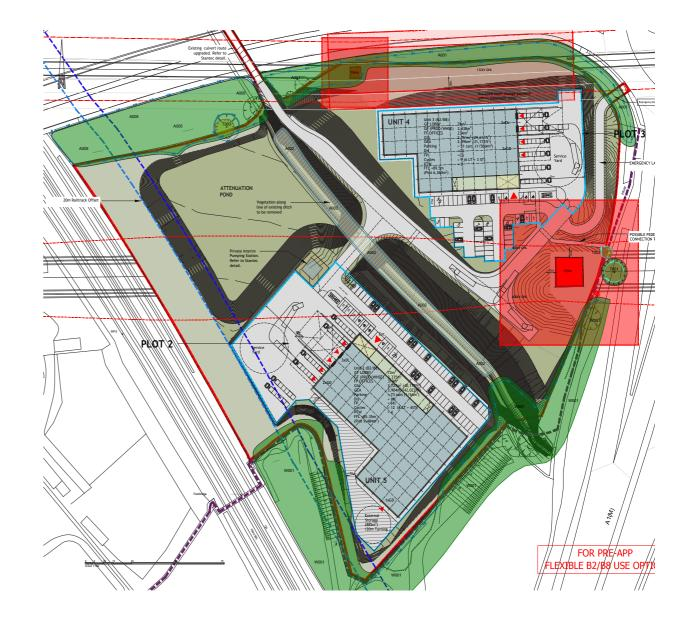
G	IA (m2)	GIA (sq.ft)
GF (Warehouse)	2516	27,080
١F	234	2519
Total	2750	29611

- 51 x Car Parking Spaces (6 x accessible & 11 x EV Charging) 6 x HGV
- 9 x Cycle Spaces
- Internal Height = 12m
- Level Access
- Service Delivery HGV Access
- Dock Levellers
- Service Yard

UNIT 5

G	IA (m2)	GIA (sq.ft)
GF (Warehouse)	3408	36681
1F	319	3433
Total	3727	40177

- 73 x Car Parking Spaces (8 x accessible & 15 x EV Charging) 8 x HGV
- ▶ 12 x Cycle Spaces
- > Yard Area = 885m2
- Internal Height = 12m
- Level Access Service Delivery HGV Access
- Dock Levellers
- Service Yard



For further details please refer to the Design and Access Statement and further information contained in the additional information pack

ADDITIONAL INFORMATION PACK

A Dataroom has been prepared to provide interested parties with technical information on the site. For the login details please contact the agents.

For further information and viewing arrangements please contact the joint sole agents.

www.stevenagenortherngateway.com



Nellie Taylor nell.taylor@sworders.com 07716 082025

James Watchorn james.watchorn@sworders.com 07716 078778

01279 77 11 88 post@sworders.com sworders.com

Promoted by



01223 873750 office@endurance-estates.co.uk

IMPORTANT NOTICE These particulars are believed to be correct at the date of publication, but their accuracy is in no way guaranteed, neither do they form part of any contract. All measurements are approximate. Please note that interested parties will be asked to provide identification documentation at a later stage of the process to adhere with anti-money laundering regulations and cooperation in supplying this information would be appreciated. Particulars prepared October 2023.

The site is available for sale/lease and or offers a design and build opportunity to suit specific end user requirements. The site is available as a whole or in separate lots.

All offers are invited.

The Vendor is not obliged to accept the highest or any bid received. The bid deadline will be confirmed by the agents during the marketing process.

Any guide price/rent quoted or discussed is exclusive of VAT. In the event that a sale or lease of the property or any part thereof or any right attached to it becomes a chargeable supply for the purposes of VAT, such tax will be payable in addition.



Daniel Musgrove

daniel.musgrove@brownandlee.com 07966 144131

Viv Spearing

viv.spearing@brownandlee.com 07970 819375

+44 (0) 1438 316655 info@brownandlee.com brownandlee.com

